
South Carolina

# HANGE SHINGS

OFFICIAL STATE REGULATION GUIDE





SCDNR | South Carolina | Department of Natural Resources

Your Outdoor Sportsman's Paradise





## Come See What You're Missing

CLOTHING-FOOTWEAR-GRILLS-COOLERS FIREARMS-KNIVES-AMMUNTION-SAFES HUNTING-FISHING-GOLF & HUNTING CARTS SUNGLASSES-WILDGAME PROCESSING AND MORE!

### Something for the entire family!



### HUNTING &FISHING

THE OFFICIAL STATE REGULATION GUID

July 1, 2020-August 14, 202

### CONTENTS

General information	
What's New for 2020–2021	2
Directory South Carolina DNR	6
Licenses Recreational Hunting & Fishing	
General Privilege Fees	10
Freshwater Fishing	18
Game Fishing Regulations	18
Fish Size & Possession Limits	
State Lakes	
Nongame Fishing Regulations	
Nongame Methods & Devices	
Nongame Device Limits by Location	
Shad & Herring Fishing Regulations	
Boating	
Saltwater Fishing	46
General Information	
Freshwater/Saltwater Dividing Line	47
Size & Catch Limits	48
I le continue	EE
Hunting	
General Laws & Regulations	
Deer Rules & Regulations	
Turkey Regulations	
Alligator & Bear Regulations	
Small Game Regulations	6/
Feral Hog, Coyote & Armadillo Regulations	
Migratory Birds	
Wildlife Management Area Program	
WMA Regulations	
Wildlife Management Areas	
Hog Hunting Seasons for WMAs & Heritage Preserves	
Special SCDNR Hunts	
Youth Hunts	
Mobility Hunts	107
Point & Suspension Systems	109
SCDNR Education & Outreach Programs	
General Applications	117
General Applications	
Antlerless Deer Tags	
Bear Tags	
Turkey Tags	
Nongame Fish Tag	
Lifetime License	
Disability License	
Disability Licerise	119
Sunrise Sunset Times	120





#### **State of South Carolina**

Henry McMaster, Governor

#### **Department of Natural Resources Board**

Chairman – Norman F. Pulliam
Vice Chairman – Michael E. "Mike" Hutchins
Dr. Mark F. Hartley
Jake Rasor, Jr.
James Carlisle Oxner III
Duane Swygert
Keith C. Hinson

### **Department of Natural Resources**

Director, Robert H. Boyles, Jr.

#### **Deputy Directors**

Wildlife and Freshwater Fisheries – Emily Cope Law Enforcement – Colonel Chisolm Frampton Marine Resources – Philip P. Maier Office of Support Services – Angie Cassella Land, Water & Conservation – Ken Rentiers

### On the cover:

This year's cover features photography by SCDNR Photographer Taylor Main. Think you've taken a cover-worthy photo of a hunting or fishing scene? Submit your work for next year's contest and find out! Contest entry guidelines can be found at www.scwildlife.com.



The South Carolina Department of Natural Resources, AN EQUAL OPPORTUNITY EMPLOYER, prohibits discrimination on the basis of gender, race, color, national origin, disability, religion or age. Direct all inquiries to the Office of Human Resources, PO Box 167, Columbia, SC 29202.

### Printed on recycled paper

Total cost \$ 57,000  $\bullet$  Total # of copies 260,000  $\bullet$  Total cost per copy \$0.22  $\bullet$  20-12570

### WHAT'S NEW FOR 2020-2021, CHANGES IN LAW

### **ABOUT THIS GUIDE**

The information contained in this brochure is provided as summary information. The specific laws governing fish and wildlife may be found in Title 50 SC Code of Laws.

See http://www.scstatehouse.gov/code/title50.php

For individual bill searches see

http://www.scstatehouse.gov/billsearch.php

### What's New—Hunting Act 51 (S.575)

#### Wild Turkey Season and Limits Sponsors: Sen. Campsen, Sen. McElveen, and Sen. Martin

Portions of Act 51 of 2019 will go into effect for the 2021 spring wild turkey season and will require persons harvesting a wild turkey to report the harvest by midnight of the day of harvest. Methods of reporting will include smart phone application, internet, and telephone. Turkey hunters will receive details on reporting with their 2021 tags.

### What's New – Saltwater Fishing

### Act 118 (S.474)

### **Spadefish Creel and Size Limits**

Sponsor: Sen. Campsen

Revises existing regulations to a limit of 10 spadefish per person per day and no more than 30 spadefish per boat per day in state waters. It additionally establishes a minimum size of 14 inches total length.

Effective 03/24/20

### Act 119 (S.475)

### **Tripletail Creel and Size Limits**

Sponsor: Sen. Campsen

Establishes a limit of 3 tripletail per person per day and no more than 9 tripletail per boat per day. It additionally establishes a minimum size of 18 inches total length.

Effective 03/24/20

### Changes to Bluefish Creel Limit

The National Marine Fisheries Service announced a change in bluefish limits from 15 per person to 3 per person per day or 5 per person in the for-hire fishery in federal waters. South Carolina has adopted those changes in state waters.

### Changes to Federal Regulations for Snapper-Grouper

Commercial, for-hire, and recreational anglers fishing for or possessing snapper-grouper species are now required to have a descending device on board and ready for use when fishing off South Carolina. The use of non-stainless, non-offset circle hooks are required for anglers using natural bait. The list of snapper-grouper complex species can be found on page 50 in this guide.

### **Boat Registration**

Act 223 of 2018 took effect on January 1, 2020. This Act changes the registration period for boats from every three years to annually. The provisions of the Act will be phased in over a three-year period as your current three-year registrations expire. Additional details about these changes and how they will be implemented will be distributed via email, social media, the SCDNR website, news media, and other sources.



Williamstown, MA | Birmingham, AL

Graphic Design: Jon Gulley, Dane Fay, John Corey, Evelyn Haddad, Chris Sobolowski

### **About This Guide**

This high-quality guide is offered to you by the South Carolina Department of Natural Resources through its unique partnership with J.F. Griffin Publishing, LLC.

The revenue generated through ad sales significantly lowers production costs and generates savings. These savings translate into additional funds for other important agency programs.

If you have any feedback or are interested in advertising, please contact us at 413.884.1001 or at www.JFGriffin.com



This guide is available online at

eRegulations.com





### **SCDNR Express Locations**

**Express Services Include:** 

<b>Hunting and Fishing</b>
Licenses, Permits & Tags

Boat Renewals

Duplicate
Boat & Motor Decals

**Duplicate Registration Cards** 

### Clemson

311 Natural Resources Dr. Clemson, SC 29631-3253 (864) 654-1671

### Florence

295 S. Evander Dr. Florence, SC 29506-4211 (843) 661-4766

### York

510 Annie Alexander Ct. York, SC 29745-7773 (803) 684-4078

www.dnr.sc.gov

### SCDNR Full Service Locations

Boat and Motor Titling and Registration

Hunting and Fishing Licenses, Permits and Tags

### SCDNR at the Market

Located at the SC State Farmer's Market 326 Little Brooke Ln. West Columbia, SC 29172 Boating: (803) 734-3857 Licensing: (803) 734-3833

### **Charleston Office**

Located on James Island 117 Fort Johnson Rd. Charleston, SC 29212 (843) 953-9037

### **OPERATION COAST WATCH**

The South Carolina Department of Natural Resources Coast Watch is a program under Operation Game Thief designed to focus attention on coastal fisheries and resource violations.

The coastal resources of South Carolina are an important part of our natural heritage. Our coastal resource laws are designed to protect our fish and shellfish from being wiped out by overfishing. We must reserve a healthy population that is large enough to ensure good harvests in the future.

You can help protect our coastal resources by watching for and reporting violations to the Coast Watch Program. You may earn a reward up to \$500 for information leading to the conviction of coastal law violators. In addition, you will have the satisfaction of knowing that you are doing your part to defend our natural resources.

More information and a brochure may be obtained by calling 803-734-4002.





### REGULATIONS

#### **Published August 2020**

Property-specific regulations outlined in this booklet could change due to the need for emergency regulations. Such changes will be publicized in local newspapers and on the SCDNR website as any new emergency legislation is passed. Discrepancies between the book and any statute or regulation shall be governed by the statute or regulation. To research laws, visit http://www.scstatehouse.gov/code/statmast.php. The SCDNR News Section will issue news releases to clarify any changes to regulations, errors or omissions in this booklet.

Other information is published only in SCDNR news releases. This includes announcements relative to shrimp baiting, public hearings, SCDNR Board decisions and position statements, new legislation, youth activities, mobility impaired US Dept. of Agriculture cost-share programs, special drawing hunts, schedules for newly acquired areas and many other items of interest. SCDNR news releases are published weekly and distributed free to editors of all regional and local newspapers and are available to the public on the SCDNR website.



### **DIRECTORY SOUTH CAROLINA DNR**

### **Information**

Boating Titling & Registration	803-734-3857
Buy Licenses 24 hours a day	
Freshwater Aquatic Education	803-737-8483
Hunter & Boater Education	1-800-277-4301
Hunting & Fishing	
Invasive Aquatic Plants	
Licenses	803-734-3833
Nuisance WildlifeCa	ll Regional Wildlife Offices
Saltwater Fishing & Shrimp Baiting	843-953-9312
South Carolina Wildlife magazine subscrip	
Shellfish Recycling	843- 953-9300
To Report Tagged Fish	1-888-TAGS-4-SC
To Report Violations	

### **Main Office**

1000 Assembly St, Columbia, SC 29201 Mailing Address: PO Box 167, Columbia, SC 29202-0167

Geological Survey, 5 Geology Road, Columbia 29210.	.803-896-7714
Heritage Preserves	.803-734-3893
Human Resources	
Land, Water & Conservation Division	.803-734-9100
Law Enforcement	.803-734-4002
South Carolina Wildlife magazine	.803-734-3967
Wildlife & Freshwater Fisheries	

Para obtener información en español concerniente a reglas, regulaciones, programas educativos, trámites para licencias de pesca, caza o registro de embarcaciones, por favor visite www.dnr.sc.gov/spanish, envíenos un correo electrónico

a informacion@dnr.sc.gov o llame al 803-734-3729

### IMPORTANT INFORMATION

#### **Eating Fish Caught in South Carolina**

The South Carolina Department of Health and Environmental Control (SCDHEC) and the South Carolina Department of Natural Resources (SCDNR) believe that fish are a healthy, low-fat source of protein. To make sure that the fish you catch are safe to eat, DHEC tests fish from lakes, rivers and streams throughout South Carolina.

To protect your health, DHEC issues fish consumption advisories in areas where contaminated fish have been found. For more information on the advisories, call DHEC, toll free, at 1-888-849-7241 or go to DHEC's web page at <a href="https://www.scdhec.gov/foodsafety/FishConsumptionAdvisories/">www.scdhec.gov/foodsafety/FishConsumptionAdvisories/</a>.

#### **Natural Shorelines are Good for Fishing**

By keeping shorelines natural, you can help protect water quality and improve fish habitat. A shoreline without trees and shrubs can get washed away, making the water muddy and unsuitable for fish. If you live near a lake or a river, plant a buffer strip along the water's edge using trees, shrubs, wildflowers or other native plants. Trees and other vegetation filter pollution and provide shade, shelter, habitat, and food critical for bass, trout, and other fish to thrive and reproduce. Keep your favorite fishing spots well vegetated! For more tips and information, visit https://www.epa.gov/environmental-topics/water-topics



### **Regional Offices**

### **Region 1 - Clemson**

### Region 2 - Florence

York, Chester, Fairfield, Lancaster, Kershaw, Lee, Chesterfield, Marlboro, Darlington, Dillon, Florence, Marion, Williamsburg counties 295 S. Evander Dr., Florence, SC 29506

Mailing Address: 295 S. Evander Dr., Florence, SC 29506-4211

Freshwater Fisheries	843-661-4767
Land, Water & Conservation	803-734-9100
Law Enforcement	843-661-4766
Licensing	843-661-4766
Wildlife	843-661-4768

**York Office:** 510 Annie Alexander Ct., York, SC 29745 Licensing ......803-684-4078

### Region 3 - Columbia

Newberry, Saluda, Aiken, Lexington, Richland, Calhoun, Orangeburg, Barnwell, Allendale, Bamberg, Sumter, Clarendon counties 1000 Assembly Street, Columbia, SC 29201 Mailing Address: PO Box 167, Columbia, SC 29202-0167

Land, Water & Conservation	803-734-9100
Law Enforcement	
Wildlife & Freshwater Fisheries	803-734-3886

SCDNR at the Market: 326 Little Brooke Ln. West Columbia, SC 29172 Region 3 Law Enforcement Office: 2762 Wildlife Lane West Columbia, SC 29172

### Region 4 - Charleston

Horry, Hampton, Georgetown, Berkeley, Charleston, Dorchester, Colleton, Jasper, Beaufort counties

217 Ft. Johnson Road, Charleston, SC 29412

Mailing Address: PO Box 12559, Charleston, SC, 29422-2559

Boat Titling & Registration	843-953-9301
Commercial Saltwater Licenses	
Freshwater Fisheries	843-825-3387
Land, Water & Conservation	803-734-9100
Law Enforcement	843-953-9307
Marine Resources	843-953-9300
Wildlife	843-953-9856

### THANK YOU!

Manufacturers of hunting and fishing equipment (arms, ammunition and manufactured fishing tackle) support the programs of SCDNR through the collection of a federal excise tax. These taxes are pro-rated to state fish and wildlife agencies to assist in the management and conservation of natural resources. For over 70 years, wildlife management and conservation efforts have achieved results with these funds and the the public-and private-sector partnership with the Fish and Wildlife Service, state fish and wildlife agencies, firearms, fishing tackle and boating industries, hunters, shooters, anglers and boaters. THANKS to the hunting and fishing industries for supporting this important program.



# Find a Kubota Dealer near you at GoKubota.com



### **LICENSES RECREATIONAL HUNTING & FISHING**

### **REQUIRED** OF ALL APPLICANTS

#### Identification

Applicants for all SC hunting & fishing privileges must present a state issued identification document at the time of application. The same information is required for internet/call center transactions. Providing false information is unlawful. The same identification used to obtain your privileges should be in your possession when hunting or fishing. Applicants from other countries may provide their passport in lieu of a state identification document.

#### **Social Security Number**

The disclosure of your social security number or alien identification number is required to obtain SC hunting and fishing licenses. This complies with SC Code of Laws Section 63-17-1080 and Federal law 42 USCA 666(a) (13), which requires a licensing agency to provide this information to the Child Support Enforcement Unit of the Department of Social Services to establish, modify and enforce child support orders.

#### Child Support Violations

Should you become non-compliant with your child support payments all recreational and commercial hunting and fishing license privileges will be revoked. Once you become compliant with DSS you will be required to purchase a new license at the current price.

### Resident

Resident is a person who is a domiciled (permanent) resident of South Carolina for 30 days. Proof of residency at license vendors is your unexpired State of South Carolina Driver's license or Identification Card. Other manners of proving residency can be submitted to a SCDNR license office.

A person licensed by another state as a resident for any purpose is not eligible to apply for, obtain, or hold any South Carolina resident license, permit or tag.

### Military Personnel

Military personnel and their dependents stationed in SC for thirty days or longer, or who are domiciled in this state, are eligible for resident privileges. Valid military identification must be presented when applying.

Active duty or military personnel who are residents of SC stationed outside of the state and home on leave, may upon presentation of their earnings and leave statement (which must declare SC as their home state), be allowed to fish and hunt throughout the state without purchasing a hunting, freshwater fishing or saltwater fishing license. Permits are required to hunt big game, migratory birds, migratory waterfowl and hunt on WMA lands. Tags are required to hunt deer and turkey, use nongame fish devices or for taking shrimp over bait.

#### **Students**

Students enrolled full time in a SC educational institution are eligible for resident privileges. A valid student ID must be presented when applying for privileges.

### International Customers

Upon presentation of a passport or any international government issued documentation, an international customer may purchase hunting and fishing licenses without having to provide a social security number. Nonresident license fees apply.

### Nonresident

Nonresident is a person who does not meet the definition of resident.

### Change of **Resident Status**

Any person who lawfully acquires a resident South Carolina license, permit or tag and who then transfers their residency outside of this state may continue to use the privileges until they expire. However, if the licensee applies for privileges not covered by the license, and no longer meets the requirement for a resident, he must purchase the additional licenses as a nonresident.

### License in Possession

All licenses, permits, stamps and tags must be in possession of license holder while engaging in activities for which license documents were issued. Identification indicating name and address must also be in possession of privilege holder. Persons hunting on their own lands are required to have all applicable licenses, permits, stamps or tags in their possession.

### License Duration

Annual recreational hunting and fishing licenses are valid for one year from the date of purchase. 3 year recreational hunting and fishing licenses are valid for three years from the date of purchase.

Hunting tags (deer, bear and turkey) migratory bird permits, migratory waterfowl permits, nonresident alligator hunting fees and shooting preserve permits are valid for the season indicated on your license. Commercial licenses and nongame fish tags are valid from July 1, 2020 through June 30, 2021.

It is the responsibility of each person engaging in any hunting or fishing activity to verify they have a valid license, permit, or tag for that activity. Privileges for various licenses may expire on different dates if not purchased at the same time.

### **Duplicate Licenses**

Duplicate licenses are issued upon affidavit from the licensee that the original license was lost or destroyed and payment of a \$3.00 fee. Duplicates are available at all license sales vendors and SCDNR license offices. Duplicate/replacement tags are issued only through SCDNR offices. No duplicates are issued for federal duck stamps; a new stamp must be purchased.

### **Hunter Education** Requirements

All residents and nonresidents, born after June 30, 1979, must successfully complete a SCDNRapproved hunter education course and present the certificate of completion before a hunting or combination license can be obtained.

SCDNR accepts hunter education certifications issued by other states in the United States and Canadian provinces. If you have a certification from another state, your certification meets the hunter education requirement in SC.

A hunter education card alone is not a valid hunting license. For more information on hunter education, call 803-734-3995 or 1-800-277-4301. See page 112.

### Apprentice Hunting License

Hunting license applicants who do not have a hunter education certification may use a one time exemption and apply for an annual Apprentice Hunting License. The apprentice hunter must be accompanied by a SC licensed hunter who is not licensed as an apprentice hunter, is at least 21 years of age, has not been convicted of a hunting or hunter education violation or received deferred adjudication of the same, and stays within a distance that enables uninterrupted, unaided, visual and oral communication with the apprentice hunter and provides adequate direction to the apprentice.

If the holder of an apprentice license obtains a hunter education certification prior to the expiration of his apprentice hunting license, his apprentice hunting license will be used as his statewide hunting license. The licensee must have the hunter education certification in his possession while hunting.

### Saltwater Fishing License

A Saltwater Fishing License is required when harvesting marine resources, including finfish, oysters, clams, shrimp, and crab. A saltwater recreational fishing license is required unless fishing on a licensed public fishing pier; fishing on a licensed charter vessel while under hire; using 3 or fewer drop nets, 3 or fewer fold-up traps, or 3 or fewer handlines with no hooks and single bait per line (chicken necking); or shrimp baiting (which requires a shrimp baiting license).

### Freshwater Fishing License

A Freshwater Fishing License is required unless you are fishing in a privately-owned pond. A license is not required when fishing in a commercial pay pond that is permitted by SCDNR.

### Georgia & South Carolina Reciprocal License Agreement

All channels of the Savannah River, from its mouth to the confluence of the Tugaloo and the Seneca rivers, and the Chattooga River to the boundary line between Georgia and North Carolina are included in an agreement between Georgia and South Carolina to use valid freshwater sportfishing licenses and permits that have been issued by either state.

This agreement also applies to the following impoundments: Thurmond, Russell, Hartwell, Yonah, Tugaloo, Stevens Creek and the New Savannah Bluff Lock and Dam, but not to any tributary streams to those impoundments nor tributary streams to the Savannah, Tugaloo and Chattooga rivers.

All persons holding a valid license from Georgia or South Carolina will be allowed to fish in the waters covered by this agreement. NOTE: Contact Georgia DNR Wildlife Resources Division at 770-918-6406 for information on Georgia size and catch limits or visit www.georgiawildlife.com.

### **Migratory Bird Permit**

A harvest information permit survey must be completed to obtain the Migratory Bird Permit. This permit is required of those age 16 and older hunting migratory birds in the state. Hunters 64 years of age or older who hold a SCDNR lifetime hunting, lifetime combination, Senior license, or Gratis license are not required to obtain a migratory bird permit.

### Migratory Waterfowl Permit

A Migratory Waterfowl Permit, in addition to a state hunting license, migratory bird permit and Federal Duck Stamp, is required of those age 16 and older hunting waterfowl (brants, ducks and geese) in the state. Hunters who hold a SCDNR lifetime migratory waterfowl hunting add-on, Senior license, Gratis license, Catawba license or Disability license do not need to obtain an annual migratory waterfowl permit, the migratory waterfowl permit is included in each of these licenses.

### Tag Requirements

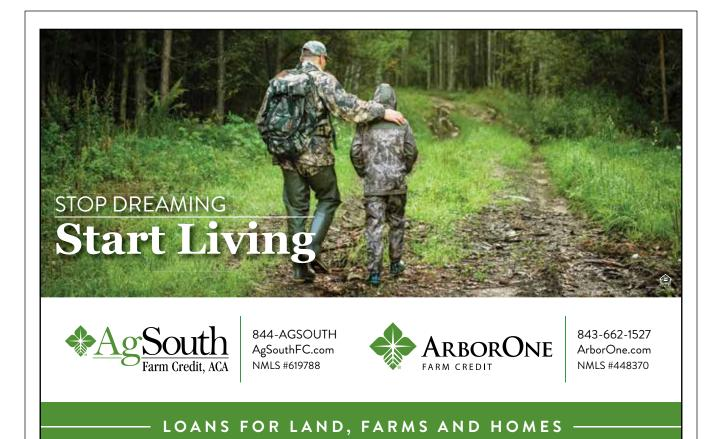
All age groups are required to obtain and possess special tags when engaged in the following activities: hunting deer, hunting bear, hunting turkey, using non-game fish devices or taking shrimp over bait.

### Youth Requirements

No child under 16 years of age is required to obtain a hunting or fishing license. If a child engages in the taking of game or fish for commercial purposes or possesses any nongame fishing devices, all licensing requirements apply. Youth are required to have tags for deer, bear and turkey except on designated youth days.

### **Senior Lifetime License**

A person who has been a resident of SC for 180 days or longer and has reached the age of 64 may apply for a Lifetime License for \$9.00. The license is valid for Freshwater Fishing, Freshwater Set Hook, Saltwater Fishing, State Hunting, Big Game, WMA and Migratory Waterfowl. No tags are included with this license. Tags must be requested annually.



**Hoop Net Tag\*** 

Tran Tag\*

### **PRIVILEGE FEES**

### SOUTH CAROLINA DNR

### PRIVILEGE FEES JULY 1, 2020-JUNE 30, 2021

PRIVILEGE TYPE	DURATION	RESIDENTS	NON RESIDENTS	(ADDITIONAL INFORMATION ON PAGE 8-9)		
FISHING PRIVILEGES—FRESHWATER; MORE INFORMATION ON PAGES 18–43						
	3 Year	30.00	105.00	Valid 3 years from date of purchase.		
Freshwater Fishing License	Annual	10.00	35.00	Valid 1 year from date of purchase.		
	14 Day	5.00	11.00	Valid 14 consecutive days.		
Commercial Freshwater License	Annual	50.00	1,000.00	Device quantity limits apply in freshwater bodies, See pages 40–42. Expires June 30, 2020.		
NON-GAME FRESHWATER FISHING PRIVILEGES; MORE INFORMATION ON PAGES 36–43						
(A freshwater fishing license or commercial freshwater fishing license is required regardless of age, to use non-game devices)						
Jug Permit	Annual	5.00	50.00	1 permit per licensee; allows up to 50 jugs subjective to body of water. Expires June 30, 2020.		
Set Hook Permit	Annual	5.00	50.00	1 permit per licensee; allows up to 50 hooks subjective to body of water. Expires June 30, 2020.		
Eel Pot Tag*	Annual	5.00	50.00	Recreational limit 2 pots per licensee. Reporting Requirements apply. Expires June 30, 2020.		
Gill Net Tag* (Not for shad or herring)	Annual	5.00	50.00	Recreational limit 3 nets and no more than a total of 100 yds of net. Expires June 30, 2020.		

pg	7 11 11 10 01	0.00	55.55	i i i i i i i i i i i i i i i i i i i		
Trotline Tag*	Annual	2.50	50.00	Recreational limit is 1 trotline with a maximum 50 hooks. Expires June 30, 2020.		
FISHING PRIVILEGES—SALTWATER: MORE INFORMATION ON PAGES 46-54						

50.00

50.00

10.00

Annual

Annual

Commercial license required. Expires June 30, 2020. 1 recre-

ational net on the Wateree River, licensee 65 years and older.

Recreational limit 2 traps per licensee, Repeals January 1, 2021.

				01
	3 Year	30.00	105.00	Valid 3 years from date of purchase.
Saltwater Fishing License	Annual	10.00	35.00	Valid 1 year from date of purchase.
	14 Day	5.00	11.00	Valid 14 consecutive days.
Shrimp Baiting License & Tags*	Season	25.00	500.00	Season dates apply, see page 117 for application.
Saltwater Public Fishing Pier	Annual	150.00		100 feet or less in length, license has reporting requirements. Expires June 30, 2020.
	Annual	350.00		More than 100 feet in length, license has reporting requirements. Expires June 30, 2020.
	Annual	150.00		6 or fewer paying passengers, license has reporting requirements. Expires June 30, 2020.
Saltwater Charter Fishing Vessel	Annual	250.00		7-49 paying passengers, license has reporting requirements. Expires June 30, 2020.
	Annual	350.00		50 or more paying passengers, license has reporting requirements. Expires June 30, 2020.

Commercial Saltwater License and Gear Licenses: SCDNR License Office, P.O. Box 12559 Charleston, SC 29422-2559, 843-953-9301.

<sup>\*</sup> Licensee must have the stamp or tag in possession before using this privilege. Fish tags must be secured to the non-game fishing device. Federal Duck Stamps must be signed across the face and in the licensee's possession while hunting.

<sup>\*\*</sup> Hunter education certification is required for anyone born after June 30, 1979. See page 8.



### **PRIVILEGE FEES**

PRIVILEGE TYPE	DURATION	RESIDENTS	NON RESIDENTS	NOTES, PREREQUISITES (ADDITIONAL INFORMATION ON PAGE 8-9)
	COME	I BINATION FRES	HWATER FISHING	& HUNTING PRIVILEGES**
Combination License	3 Year	75.00	n/a	Includes State Hunting, Big Game & Freshwater Fishing. Valid 3 years from date of purchase.
Combination License	Annual	25.00	n/a	Includes State Hunting, Big Game & Freshwater Fishing. Valid 1 year from date of purchase.
Junior Sportsman License	Annual	16.00	n/a	Includes State Hunting, Big Game, Wildlife Management Areas & Freshwater Fishing, for applicants 16-17 years of age. Remains valid, regardless of age until expiration. Expires 1 year from date of purchase.
Sportsman License	3 Year	150.00	n/a	Includes State Hunting, Big Game, Wildlife Management Areas & Freshwater Fishing, valid 3 years from date of purchase.
Sportsman Liverise	Annual	50.00	n/a	Includes State Hunting, Big Game, Wildlife Management Areas & Freshwater Fishing. Valid 1 year from date of purchase.
	HU	NTING PRIVILE	GES**: MORE INFO	RMATION ON PAGES 8-9
	3 Year	36.00	n/a	Hunting license, valid 3 years from date of purchase.
State Hunting	Annual	12.00	125.00	Hunting license, valid 1 year from date of purchase.
License	10 Day	n/a	75.00	Hunting license, valid 10 consecutive days.
	3 Day	n/a	40.00	Hunting license, valid 3 consecutive days.
Apprentice License (Small Game Only)	Annual	12.00	125.00	Hunting license applicants born after June 30, 1979, who do not hold a hunter education certification may take this one time exemption from the hunter education certification requirement. See page 8 for other requirements.
Pig Como Dormit	3 Year	18.00	n/a	Required to hunt bear, deer or turkey, Hunting License and tags required, valid 3 years from date of purchase.
Big Game Permit	Annual	6.00	100.00	Required to hunt bear, deer or turkey, hunting license and tags required. Valid 1 year from date of purchase.
Wildlife Management	3 Year	91.50	n/a	Required to hunt on WMA lands, hunting license required. Valid 3 years from date of purchase.
Area	Annual	30.50	76.00	Required to hunt on WMA lands, hunting license required.
Shooting Preserve Permit	Annual		8.50	For hunting specified released species only on licensed shooting preserves. Expires June 30, 2021.

<sup>\*</sup> Licensee must have the stamp or tag in possession before using this privilege. Fish tags must be secured to the non-game fishing device. Federal Duck Stamps must be signed across the face and in the licensee's possession while hunting.

<sup>\*\*</sup> Hunter education certification is required for anyone born after June 30, 1979. See page 8.





Breakdowns happen more often than you'd expect...pay a little now to avoid an expensive bill later. Get a BoatU.S. Unlimited Towing Membership today, for a year of worry-free boating.

JOIN TODAY! BoatUS.com/Towing | 800-395-2628



\*One year Freshwater/Saltwater Membership pricing. Details of services provided can be found online at BoatUS.com/Agree. Tow/BoatUS. is not a rescue service. In an emergency situation, you must contact the Coast Guard or a government agency immediately.

### **PRIVILEGE FEES**

PRIVILEGE TYPE	DURATION	RESIDENTS	NON RESIDENTS	NOTES, PREREQUISITES (ADDITIONAL INFORMATION ON PAGE 8-9)
Nonresident Alligator Hunting Fee	Season	n/a	200.00	Required for all nonresidents 16 yrs of age or older who participate in any alligator management program, hunting license required. Must also possess an alligator harvest tag and permit or accompany another person that possesses an alligator tag and permit. Expires June 30, 2021.
Deer Tags*	Season	No Cost	n/a	Required in addition to a hunting license and big game permit to hunt deer. 5 tags total. 2 antlerless deer tags and 3 unrestricted antlered (buck) tags.
Individual Antlerless Deer Tags* (Optional)	Season	5.00	10.00	Hunting license and big game permit required, season dates apply. See page 57.
Restricted Antlered (Buck) Deer Tags* (Optional)	Season	5.00	n/a	Maximum 2 tags per hunter, hunting license and big game permit required. Size restriction of 4 pts on one side or 12" inside minimum spread.
Unrestricted Antlered (Buck) Deer Tag*	Season	n/a	50.00	Maximum 1 tag. Must purchase \$50.00 tag before additional antlered (buck) tags may be purchased. No size restriction on buck. Hunting license and big game permit required.
Unrestricted Antlered (Buck) Deer Tag*	Season	n/a	20.00	Maximum 1 tag. \$50.00 unrestricted antlered tag required before this tag may be purchased. No size restriction on buck. Hunting license and big game permit required.
Restricted Antiered (Buck) Deer Tags*	Season	n/a	20.00	Maximum 2 tags. \$50.00 unrestricted tag required before these tags may be purchased. Restrictions of 4 pts on one side or 12" inside minimum spread. Hunting license and big game permit required.
Bear Tag*	Season	25.00	100.00	Required to take a bear in addition to the required hunting license and big game permit season dates apply, see page 117 for application. Youth 15 years old or younger are required to obtain Youth Tags for bear from SCDNR designated offices at no cost.
<b>Migratory Bird Permit</b> (HIP)	Season	No Cost		Season dates apply, hunting license required. Expires June 30, 2021.
Migratory Waterfowl Permit (State Duck Stamp)	Season		5.50	Season dates apply, Migratory Bird Permit required, Federal Duck Stamp required.
Federal Migratory Bird Hunting & Conservation Stamp (Federal Duck Stamp)*	Season	27.50		Season dates apply, State Migratory Waterfowl Permit required to use in SC. The electronic federal duck stamp is valid for 45 days from date of purchase. Your stamp will be mailed within 45 days. If you do not receive your stamp call 803-734-3833. Price includes \$1.50 processing fee for the USFW vendor. Available at select US Post Offices, by phone at 1-800-STAMP-24 (1-800-782-6724), online at <a href="https://www.duckstamp.com">www.duckstamp.com</a> , SCDNR Offices and all license sale vendors.
Trapping and Commercial Fur Harvest License	Annual	25.00	200.00	Required to sell or trade furbearers taken during the hunting season, or to trap for sport, sale or trade during the trapping season. Required to possess 6 or more furbearers or their pelts. Hunting license required. License has reporting requirements. Expires June 30, 2021.
Turkey Tags*	Season	5.00	100.00	Required in addition to a hunting license and big game permit. Includes set of 3 tags for residents or 2 tags for nonresidents. Youth hunters and Lifetime/Senior/Gratis/Disability Licensees receive tags for free by requesting them annually.

<sup>\*</sup> Licensee must have the stamp or tag in possession before using this privilege. Fish tags must be secured to the non-game fishing device. Federal Duck Stamps must be signed across the face and in the licensee's possession while hunting.

### WHERE TO BUY HUNTING & FISHING PRIVILEGES

- Internet www.dnr.sc.gov/purchase.
- Toll Free 1-866-714-3611, available 24-hours, 7 days a week.
- 500 license agents throughout the state, see website for a listing by county.
- SCDNR offices in Charleston, Clemson, Florence, York & SCDNR at the SC State Farmer's Market.

<sup>\*\*</sup> Hunter education certification is required for anyone born after June 30, 1979. See page 8.



EQUIPPED for THE GREAT OUTDOORS.













1) Offer valid on qualifying purchases made between August 1, 2020 and August 31, 2020. Subject to approved installment credit with John Deere Financial. Monthly payment based on 20% down, 5% participation fee on remaining financed amount and 0% APR for 84 months. Taxes could increase the monthly payment. Price reflects 2019 model. Prices and model availability may vary by dealer. Some restrictions apply; other special rates and terms may be available, so see your dealer for details and other financing options. Available at participating dealers. While  $supplies \ last. \ Equipment\ pictured\ may\ not\ be\ an\ accurate\ representation\ of\ model\ included\ in\ the\ price\ of\ packages.$ 





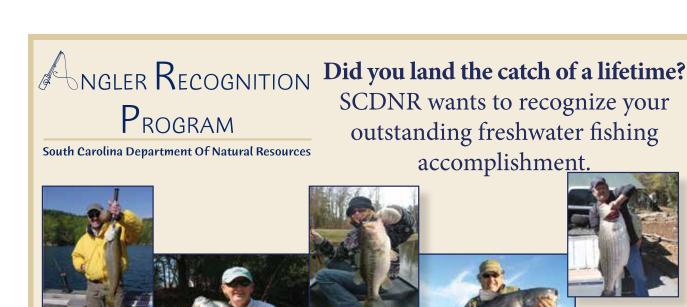
### To better serve our customers, the SCDNR offers a variety of services online at www.dnr.sc.gov

- ◆ From the convenience of your personal computer or smart phone, you can purchase your hunting or fishing license, permits or tags, apply for a lottery hunt or renew your watercraft registration.
- ♦ You may hunt or fish immediately using your SC.GOV order number. Hunting tags, nongame fish tags and shrimp licenses must be in your possession before participating in the activity.
- ♦ You may operate your boat for up to 10 days with a copy of your online purchase receipt.
- Licenses, tags and watercraft renewal decals will be mailed within 2 to 3 business days after your purchase.

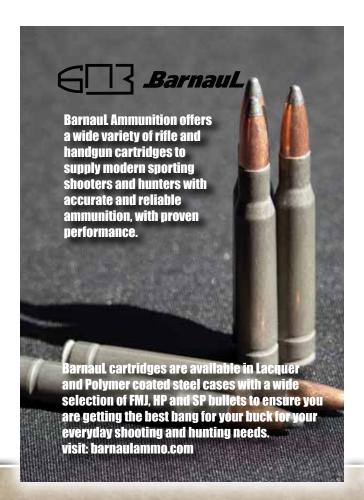
When a license is purchased online or through the call center a transaction or sc.gov order number is given to the purchaser. That number is only valid for 14 days. A hard copy of the license, permits and/or tags will be mailed within 3-5 business days. If tags are purchased, they must be in your possession before the privilege can be used.

The online service provider, SC.GOV, charges a \$3.00 fee per transaction.





Find out more at www.dnr.sc.gov/fishaward





### **FRESHWATER GAME FISHING REGULATIONS**



### Freshwater Game Fish

Freshwater game fish are: Bream: bluegill, flier, green sunfish, pumpkinseed, redbreast, redear (shellcracker), spotted sunfish, warmouth; Black Bass: largemouth bass, smallmouth bass, spotted bass, redeye bass (coosae bass); striped bass or rockfish; white bass; hybrid striped bass; white crappie; black crappie; Trout: rainbow, brown and brook; chain pickerel (jackfish); redfin pickerel; sauger, walleye and yellow perch.

### **Methods and Devices**

- Game fish may be caught with only hook and line, pole, artificial pole, or rod and reel. Not more than 4 of these devices may be used by any fishermen at the same time, except when fishing in a boat. An unlimited number of lawful fishing devices may be used if all persons in the boat sixteen years and older have valid fishing licenses.
- Cast nets for catching nongame bait fish may be in possession while fishing for game fish.
- No game fish may be used as bait to catch fish recreationally except for bream (excluding redbreast). Trout may be used as bait only on Lakes Hartwell, Russell, Thurmond, Tugaloo, Yonah, Stevens Creek Reservoir and the Savannah River. When using game fish as bait to catch fish recreationally they must be included in the daily creel limit.

### **Seasons**

No closed freshwater game fish season except in the following areas:

- Striped bass have exceptions, see Freshwater Fish Size and Possession limits page 30.
- All watercraft and fishing are prohibited Nov. 1 through Feb. 28 on Cantey Bay, Black Bottom and Savannah Branch in Lake Marion.
- Hatchery WMA on Lake Moultrie is closed to fishing each Saturday until 12:00 noon and all day the last Saturday of the waterfowl season.
- Potato Creek Hatchery Waterfowl Area is closed to public access and fishing one week prior to and two weeks after the Federal Waterfowl Season.

### **Selling and Importing**

- No freshwater game fish may be sold in this state except by a SCDNR permitted aquaculturist, a SCDNR wholesale aquaculture licensee, a SCDNR aquaculture game fish retail licensee or a private pond owner selling less than \$2500 in product annually.
- It is illegal to possess, import or sell any fish species that is not native to SC waters without a SCDNR permit.
- Sterile grass carp may only be sold, purchased or possessed under a SCDNR permit.

### **Prohibited Practices**

- Game or nongame fish may not be taken by explosives, electrical devices, poison or similar means.
- Except for bait lost while fishing and fish released back to waters where they were caught, it is unlawful to intentionally release any aquatic species, including bait, regardless of the stage of its life cycle, into the waters of this State without a permit from SCDNR.
- Native freshwater mussels cannot be taken without a permit from SCDNR, except for Asian clams also known as Corbicula. Contact the Freshwater Fisheries Section at 803-734-3891 for a permit.
- It is unlawful to take, harm, or kill grass carp from public waters. Any grass carp taken must be returned immediately to the water from which it was taken.
- It is unlawful to use any nonindigenous fish as bait that is not already established in the water body being fished except the following minnows: fathead minnows, golden shiners, and goldfish, including 'black salties'.
- Retaining blue crabs caught in the freshwater of the state is prohibited; any blue crabs caught must be returned to the waters immediately.

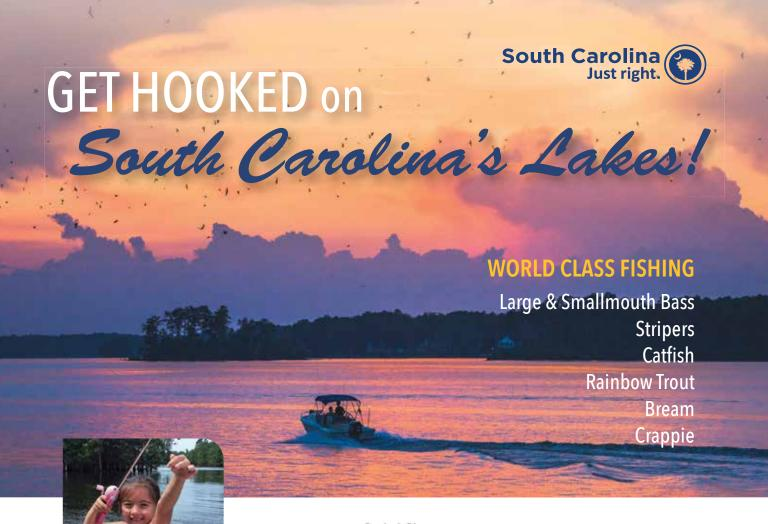
### FREE FISHING DAYS

Memorial Day, May 31, 2021 & July 4, 2021

(For residents in freshwater only, as specified in Sect. 50-9-730.)

DON'T DUMP YOUR BAIT BUCKET!







**Lake Murray** 866-SC JEWEL LakeMurrayCountry.com



**Lakes Greenwood, Russell & Thurmond** 864-984-2233 VisitOld96SC.com





Lakes Wateree & Wylie 800-968-5909 OldeEnglishDistrict.com





**Lakes Marion & Moultrie** 803-854-2131 SanteeCooperCountry.org



Lakes Hartwell, Jocassee & Keowee 800-849-4766 UpcountrySC.com

### **AQUATIC** INVASIVE PLANTS AND ANIMALS



### STOP AQUATIC HITCHHIKERS!

### What are Aquatic Invasive Species?

 Non-native organism that lack natural predators or disease that help keep their growth in check. These species typically reproduce rapidly and negatively impact waterways and native aquatic organisms.

### Aquatic Invasive Species Laws

- Anyone caught spreading nuisance aquatic weeds, intentional or unintentional, can be fined up to \$500 and/or imprisoned.
- Except for research or under a permit, it is not lawful to possess, sell or place into any waters many water plants including hydrilla, water hyacinth, water lettuce, giant Salvinia, and any other plant on the state or federal Noxious Weed List.
  - Except bait lost incidental to fishing or fish released into the waters from which they were taken, it is unlawful to intentionally release any aquatic species, regardless of the stage of its





life cycle, into the waters of this State without a permit from the department. It is unlawful to use any nonindigenous fish as bait that is not already established in the water body being fished except the following minnows: fathead minnows, golden shiners, and goldfish, including 'black salties'. A person who is guilty upon conviction of either of these may be fined a minimum of \$500 and/or 30 days in jail.

- A person may not possess, sell, offer for sale, import, bring, or cause to be brought or imported into this State or release anywhere in this State the following species at any stage of its life cycle: carnero or candiru catfish, freshwater electric eel, white amur or grass carp, walking catfish, piranha, stickleback, Mexican banded tetra, sea lamprey, rudd, snakehead, rusty crayfish and other nonindigenous species. SCDNR may issue special import permits to qualified persons for research and education only. A person violating this provision may be fined a minimum of \$500 and/or 30 days in jail.
- It is unlawful to take, harm, or kill grass carp from public waters. Any grass carp taken must be returned immediately to the water from which it was taken. Anyone convicted of doing so may be fined a minimum of \$500 and/or 30 days in jail. Sterile grass carp may only be sold, purchased or possessed under a SCDNR permit.

### What You Can Do to Help!

 Remove any visible mud, sand, plants or plant fragments from your boat, wading gear, clothing and or fishing equipment before leaving a water body to prevent transporting any potential hitchhikers.

- Eliminate all water from your motor, live well, boat hull, gear and clothing.
- Don't dump your bait bucket! Dispose of live bait properly in a trash receptacle or on one's compost heap. Not only is it illegal, but live bait introduced into a system even if the live bait is native can introduce disease to an aquatic ecosystem.
- Dispose of shrimp parts and oyster shells properly. Shrimp heads and shells need to be disposed of in the trash and not thrown in the water because non-native shrimp parts can also spread disease. Oyster shells can be taken to a nearby recycling facility.
- Wading gear can be cleaned by either allowing it to dry 100% and remain dry for 5 days before using it again or dip the gear in a 3% bleach solution, rinsed well and allowed to dry thoroughly. Instead of a bleach solution, anglers can instead soak waders in a 100% vinegar solution or a 1% salt solution for 20 minutes.
- Pets allowed to swim should be rinsed, towel dried and brushed well after each fishing or wading trip.
- Never release plants, fish or animals into a body of water unless that is the water body from which they came.


Taking time to prevent the spread of aquatic hitchhikers will help assure the resources are protected from harmful, exotic species and save millions of public and private dollars in control costs!

### For more information:

Website — www.dnr.sc.gov/invasiveweeds

**E-mail** — invasiveweeds@dnr.sc.gov

Phone - Aquatic Plants 803-755-2836



### Local makes a difference.

Great rates. Personalized service. Right where you live.



Auto • Home • Life

### We hunt in the same fields and fish in the same waters.

Because South Carolina is our home too, a Farm Bureau Insurance® agent is just around the corner no matter where you live. We offer affordable insurance options that can be customized to fit your needs, so you can spend more on your favorite pastime. Find an agent near you and get a quote today.

800.799.7500 • FAVERATES.com

South Carolina Farm Bureau Insurance Company • South Carolina Farm Bureau Mutual Insurance Company • Southern Farm Bureau Casualty Insurance Company

Southern Farm Bureau Life Insurance Company, Jackson, MS • Palmetto Casualty Insurance Company • Palmetto Specialty Insurance Agency, Inc. • South Carolina Farm Bureau Insurance Agency, LLC



### **FISH HABITAT ENHANCEMENT**

### Habitat Improvement Up; Your Chance of Landing the Big One

Catching a fish sometimes isn't as simple as dropping your line in the water. The aquatic habitat has to be suitable for popular game fish to find shelter, food and spawning grounds. "Fish Attractors" utilize recycled Christmas trees and other brush to create underwater diversity. Habitat enhancement in major South Carolina freshwater bodies has been an ongoing effort to provide improved fish habitat and fishing opportunities.

Habitat improvement takes place from the shoreline out to deeper waters marked by buoys. Long-term enhancement along the shoreline includes live plantings, which can help reduce erosion and create a natural habitat. More fish-friendly improvements include gravel and rocks to create spawning grounds.



Beginning of habitat enhancement at Lake Hartwell in 2008

Funding from a Natural Resource Damage Assessment is supporting a large scale habitat enhancement project at Lake Hartwell. Many of the techniques mentioned above were used at Lake Hartwell. The first site, a cove adjacent to the Cherry Farm at Clemson University, was completed in 2015. Twelve additional sites are currently being evaluated for the next phase of the project.

A recent joint project between the Santee Cooper Public Service Authority, Santee Cooper Promotions Board and the Department of Natural Resources brings new freshwater artificial reefs to Lake Moultrie and Lake Marion. Concrete structures were donated by Concrete Pipe & Precast of North Charleston and General Pre Cast manufacturing Company of Moncks Corner. The concrete fish attractors differ from the brush piles, which are typically used in the lakes, in that they will provide more diverse and long lasting habitat. Each site is marked with a buoy and will provide better fishing opportunities for anglers not familiar with the lakes.




Offshore enhancement creating diversity at greater depths at Lake Marion and Moultrie in 2014



Shoreline enhancement utilizing brush and rocks at Lake Hartwell in 2014



To find out more information and view maps of habitat restoration visit: http://www.dnr.sc.gov/fish/fishattract/fishattr.html



### Naturally AMAZING

The Lowcountry is a place. A beautiful, wonderful, historic place - but it's also an experience. One that is the the opposite of expected. And a far cry from the everyday. Come see why all of this and so much more just comes naturally here.

PLAN YOUR TRIP AT SOUTHCAROLINALOWCOUNTRY.COM

### **Outfitting Sportsmen and Their Families Since 1969**



















**Over 4,000 Guns** ln Štock!





















**898 Russell Street** Orangeburg, SC 803.536.1711 www.shopwoodys.com















### Truck Accessories













WeatherTech



### **SPECIES PROFILE**

### Redeye Bass Species Profile



Redeye bass can display individually unique and beautiful colorations. (Photo by Steve Sammons)

South Carolina has two native black bass. Most are familiar with the well-known largemouth bass which is native statewide. The other is the lesser known redeye bass, also referred to as Bartram's bass. It is the only 'shoal loving' black bass native to South Carolina and occupies an important ecological niche in the streams where it is found as a top predator.



The redeye bass is a species of Highest Conservation concern in the South Carolina Wildlife Action Plan. Threats facing this native bass are primarily from introduced species. The redeye will hybridize with smallmouth and spotted bass. The offspring typically have traits of both parents. The unauthorized release of spotted bass

(Alabama bass) into the reservoirs of the upper Savannah Basin has led to the spread of that species throughout that system. The impact of this non-native species to redeye bass has been catastrophic in those reservoir habitats. Most recent survey work done by the South Carolina Department of Natural Resources has shown that through hybridization between the two species, redeye bass have been eliminated from Lakes Keowee and Russell and are in sharp decline in Jocassee and Hartwell. Except for isolated tributary streams separated from reservoirs, pure redeye populations may no longer exist.

The continued presence of redeye bass in South Carolina depends on populations in their native Piedmont streams. Movement of spotted and smallmouth bass from one body of water to another presents the greatest current threat to redeye bass. Conserving the current populations and their habitats is critical to the continued existence of this unique native fish. You can help conserve redeye bass and other native species by following the law and never releasing aquatic organisms into waters other than that from which they were caught. Also remember, it is unlawful to release your bait bucket contents unless the bait was collected from the waterbody that you are fishing. Please be responsible when fishing with live bait.

The redeye bass is valued not only as a species of concern, but also because it is



Anglers seek redeye bass in the scenic Chauga River in Oconee County.

an excellent game fish. It is a hard fighting fish and even small individuals are a lot Oconee County. of fun to catch on light tackle. The unique angling opportunities of redeye bass offer an exciting fishing experience in some of South Carolina's most scenic settings. Fly fishing for become popular in the summer months. Wading or paddling any of the beautiful Piedmont stream

offer an exciting fishing experience in some of South Carolina's most scenic settings. Fly fishing for redeye on the Chattooga River has become popular in the summer months. Wading or paddling any of the beautiful Piedmont streams where this fish is found is a great way to spend time outdoors. Please review the regulations for redeye bass and all game fish before fishing (black bass found on page 29).

### Quick Stats

### Redeye Bass (Bartram's Bass)

Micropterus coosae

- Identification: The eyes are sometimes, but not always red. Slender bronze-olive body that fades into white on the belly, dark distinct lateral blotches or bars along the side typically numbering twelve or less and horizontal rows of spots on the lower side, which can vary from black to pale green in color. Distinguishing white edges along the upper and lower edges of the caudal (tail) fin. The mouth is large and extends to the rear edge of the eye, but not beyond. Teeth are usually present on the tongue. Often has turquoise coloration around the gill and eye.
- Range: Northwestern parts of the state, primarily in the Savannah river basin, it is also present in tributaries of the upper Saluda and Broad river in the Santee basin.
- Habitat: Small to moderate size upland streams in riffles or pools with some flow, some lakes around rocky substrates. Appear to prefer shoal habitats and generally associated with cool water streams
- Average Length and Size: 6-9 inches and 6 oz.-1 lb.
- Food Preferences: Terrestrial insects, crayfish, small fish, salamanders and aquatic insects
- Similar Species: Largemouth, smallmouth and spotted bass.
- Threats: Hybridization with non-native species, primarily spotted bass and smallmouth bass, and the expansion of the range of non-native species in South Carolina. Increase in water temperature and poor water clarity from loss of surrounding vegetation and tree coverage.



Redeye bass collected from the Little River during one of SCDNR's sampling trips.

Background Photo Ideal redeye bass habitat on the Chauga River.



### Would you want this in your backyard?

### What is illegal dumping?

Dumping waste on public or private property that is not licensed or permitted to receive waste; dumping waste, without a license or permit, into sewers or waterways; or allowing another to dump waste on one's land, without being licensed to receive such waste.

The fine for illegally dumping is up to \$1,000 with a year in a jail, plus removal of the dumped litter, responsibility for any damages, as well as community service.

### What can we do to stop illegal dumping?

To help crack down on illegal dumping, cities and counties are




using video surveillance to catch offenders in the act. PalmettoPride has a Camera Loan Program offering enforcement officers the necessary tools to keep an eye on hot spots in their jurisdiction.

does not mean no one cares about it. Forestry lands have a \$21.2 billion impact in South Carolina and littering can impact the sale of timber, hunting leases and the natural beauty of the forest. Please do not litter and report anyone you see littering or illegal dumping," said Steve Ward, SC Forestry Commission law enforcement officer.

Cities and counties are also enforcing South Carolina Litter Laws to make sure that offenders know illegal dumping is an issue they won't tolerate.

The responsibility to keep our forests and waterways clean for future generations to enjoy lies with YOU. You are a piece of the puzzle that ensures the wildlife



in our forests and the fish in our waterways can thrive without pollution," said Donna Thomas, Dorchester County enforcement officer.

### **Report It**

PalmettoPride sponsors a statewide Litter Busters Hotline so you can report littering and illegal dumpsites, call 877-7LITTER and report the location, time and South Carolina state license plate number. Citizens can also access an online reporting form or a free Litter Busters app to report tire piles.

For more information about illegal dumping issues in your community or PalmettoPride, visit their website at www.palmettopride.org.

### **SPECIES IDENTIFICATION**

### **Crappie**

### **Black Crappie**



White Crappie



### **Black Bass**

#### **Largemouth Bass**



**Spotted Bass** 



#### **Smallmouth Bass**



**Redeye Bass** 



### **Pickerel**





### **Coldwater Trout**











### AQUATIC EDUCATION PROGRAM

The Aquatic Education Section of SCDNR offers FREE education programs on recreational fishing techniques, opportunities and angler ethics.

Here are some of the unique, fun fishing and learning opportunities available:

### **Family Fishing Clinics**

Family Fishing Clinics are an introductory class to fishing. Families with kids ages 4 and up can learn how to tie fishing knots, rig a rod and reel, cast and try their hand at fishing.

### **Fishing Tackle Loaner Program**

The tackle loaner program has sites all around the state in various state and county parks that allow adults, kids and families to try their hand at fishing. Checking out a rod, reel and tackle is free. Bring your own bait and pay the park entry fee and the fishing fun is free!

### **Youth Fishing Rodeos**

Fishing Rodeos are designed to provide youth with opportunities to catch fish and spend time with family outdoors. Rodeos are recommended for kids ages 5-15 years old.

### Trout in the Classroom

Teachers Take Note! Expose your students to a world of wonder. Let your students raise trout from eggs to fingerlings.

#### **Youth Bass Fishing Clubs**

The SCDNR, The Bass Federation of SC and B.A.S.S. have teamed up to help bring youth bass fishing clubs to schools around the state. Students can establish school bass fishing clubs to compete for prizes, scholarships and more on a club, state and national level.




To learn more about these education programs,

visit www.dnr.sc.gov/aquaticed or call 803-737-8483

or email aquaticed@dnr.sc.gov









NONGAME FISH SIZE & POSSESSION LIMITS				
WATER BODY	FISH	SIZE LIMIT	POSSESSION LIMIT PER PERSON PER DAY	
Statewide	American Eel	9 inches min	25	
Lakes Marion & Moultrie and the upper reach of the Santee River	Blue Catfish	Only 1 fish larger than 36 inches per person may be taken	No limit	
Congaree & Wateree Rivers	Blue Catfish	Only 1 fish larger than 36 inches per person may be taken	No limit	

### **GAME FISH SIZE & POSSESSION LIMITS** BREAM, REDBREAST SUNFISH, CRAPPIE, YELLOW PERCH, PICKEREL, WALLEYE & SAUGER

- A total of 40 game fish may be kept in any one day. This total shall not exceed more than the limits or exceptions listed below. Any game fish or species with a size limit listed must be landed with head and tail fin intact. All freshwater fish species in the state of South Carolina are measured using total length. Special limits and regulations apply to SCDNR managed lakes.
- · Check with state parks, city reservoirs or county parks for special limits and regulations that apply to those areas.

WATER BODY	FISH	SIZE LIMIT	POSSESSION LIMIT PER PERSON PER DAY
Statewide	Bream (includes bluegill, flier, war- mouth, pumpkinseed, green sunfish, redear (shellcracker) and spotted sunfish)	Any length	30
Statewide	Redbreast Sunfish	Any length	15
Statewide	Crappie	8 inches min	20
Statewide	Walleye & Sauger	Any length	No more than 8 combined total of walleye or sauger
Statewide	Chain Pickerel	Any length	30
Statewide	Redfin Pickerel	Any length	30
Statewide	Yellow Perch	Any length	30



### **Sunfishes** of South **Carolina**


















#### **GAME FISH SIZE & POSSESSION LIMITS** LARGEMOUTH, SMALLMOUTH, REDEYE & SPOTTED BASS

- A total of 40 game fish may be kept in any one day. This total shall not exceed more than the limits or exceptions listed below. Any game fish or species with a size limit listed must be landed with head and tail fin intact. All freshwater fish species in the state of South Carolina are measured using total length. Special limits and regulations apply to SCDNR managed lakes.
- · Check with state parks, city reservoirs or county parks for special limits and regulations that apply to those areas.

WATER BODY	FISH	SIZE LIMIT	POSSESSION LIMIT PER PERSON PER DAY
Statewide except the water bodies listed below:	Smallmouth Bass	12 inches min	No more than 5 combined total of smallmouth, largemouth, redeye bass or their hybrids
Lakes Hartwell, Russell (including the Lake Hartwell tailwater), Thurmond, Tugaloo, Yonah; Stevens Creek Reservoir; the Chat- tooga and Savannah Rivers	Smallmouth Bass	Any length	No more than 10 combined total of smallmouth, largemouth, redeye, spotted bass or their hybrids
Lake Keowee	Smallmouth Bass	12 inches min	No more than 10 combined total of smallmouth, largemouth, redeye, spotted bass or their hybrids.
Statewide except the water bodies listed below:	Redeye Bass	Any length	No more than 5 combined total of smallmouth, largemouth, redeye bass or their hybrids.
Lakes Hartwell, Keowee, Russell (including the Lake Hartwell tailwater), Thurmond, Tugaloo, Yonah; Stevens Creek Reservoir; the Chattooga and Savannah Rivers	Redeye Bass	Any length	No more than 10 combined total of smallmouth, largemouth, redeye, spotted bass or their hybrids
Statewide except the water bodies listed below:	Largemouth Bass	Any length	No more than 5 combined total of smallmouth, largemouth, redeye bass or their hybrids
Lakes Blalock, Greenwood, Jocassee, Marion, Monticello, Moultrie, Murray, Secession, Wateree, Wylie and the middle reach of the Saluda River and the upper reach of the Santee River	Largemouth Bass	14 inches min	No more than 5 combined total of smallmouth, largemouth, redeye bass or their hybrids
Lakes Hartwell, Keowee, Russell (including the Lake Hartwell tailwater), Thurmond, Tugaloo, Yonah; Stevens Creek Reservoir; the Chattooga and Savannah Rivers	Largemouth Bass	12 inches min	No more than 10 combined total of smallmouth, largemouth, redeye, spotted bass or their hybrids
Lake Robinson (Greenville County)	Largemouth Bass	12 inches min	No more than 5 combined total of smallmouth, largemouth, redeye bass or their hybrids
Statewide except the water bodies listed below:	Spotted Bass	Any length	15
Lakes Hartwell, Keowee, Russell (including the Lake Hartwell tailwater), Thurmond, Tugaloo, Yonah; Stevens Creek Reservoir; the Chattooga and Savannah Rivers	Spotted Bass	Any length	No more than 10 combined total of smallmouth, largemouth, redeye, spotted bass or their hybrids
Slade's Lake	Largemouth, Redeye, Smallmouth & Spotted Bass	12 inches min	No more than 2 bass per person per day

### STATE FISHING

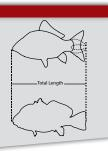
Check out state record catches at www.dnr.sc.gov/fish/freshrecs/records

Report potential record breaking catches at your nearest regional SCDNR office.

### **MEASURING A FISH**

### How to Properly Measure a Freshwater Fish

TL=total length measure; Tip of snout with mouth closed to tip of tail. Tail should be pinched. All freshwater fish species in the state of South Carolina are measured using total length. Some saltwater species are measured with fork length.



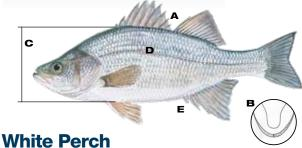
### **GAME FISH SIZE & POSSESSION LIMITS** STRIPED, WHITE & HYBRID BASS

• A total of 40 game fish may be kept in any one day. This total shall not exceed more than the limits or exceptions listed below. Any game fish or species with a size limit listed must be landed with head and tail fin intact. All freshwater fish species in the state of South Carolina are measured using total length. Special limits and regulations apply to SCDNR managed lakes.


Check with state parks, city reservoirs or county parks for special limits and regulations that apply to those areas.

Check with state parks, city reservoirs or county parks for speci	ai iii iiis and regulatio	ins that apply to those area		
WATER BODY	FISH	SIZE LIMIT	POSSESSION LIMIT PER PERSON PER DAY	
Statewide except the Savannah River	White Bass	Any length	10	
Statewide except on the Savannah River and Lakes Hartwell, Russell and Thurmond see below.	Hybrid Bass	None	10	
Statewide except the water bodies list below:	Striped Bass	Any length	10	
Ashepoo River; Ashley River; Back River in Jasper County and the Back River in Berkeley County; Black River; Black Mingo Creek; Bull Creek and Little Bull Creek; Combahee River; Cooper River system (see map, page 31); Coosawhatchie River; Cuckholds Creek; Edisto River; Horseshoe Creek; Intracoastal Waterway (Horry County); Lumber River; Lynches River; Great Pee Dee and Little Pee Dee Rivers; Pocotaligo in Beaufort, Jasper, and	Striped Bass	Oct. 1 - June 15: 26 inches min	3	
Hampton Counties; Salkehatchie and Little Salkehatchie Rivers; Sampit River; Tulifinny River; Thoroughfare Creek; and Waccamaw River		June 16 - Sept. 30 closed	June 16 - Sept. 30 closed	
Santee River system (see map, page 31); includes Saluda River (Lower Reach)	Striped Bass	Oct. 1 - June 15 striped bass between 23 and 25 inches may be harvested except that one fish may be greater than 26 inches	3	
		June 16 - Sept. 30 closed except for Lower Saluda River where catch and release is allowed		
Lake Murray	Striped Bass	Oct. 1 - May 31: 21 inches min	5	
Lake Muliay		June 1 - Sept. 30: any length	Unlawful to take, attempt to take, or possess more than 5	
Saluda River (Middle Reach)  All waters of Saluda River from backwaters of Lake Murray at SC	Striped Bass	Oct. 1 - May 31: 21 inches	5	
Hwy 395 upstream to Lake Greenwood Dam		June 1 - Sept. 30: any length	Unlawful to take, attempt to take, or possess more than 5	
Lake Russell	Striped or Hybrid Bass or a combination	Only 1 fish larger than 34 inches	2	
Lake Hartwell Tailwater	Striped or Hybrid Bass or a combi- nation	Only 1 fish over 34 inches	2	
Savannah River (Lower)  All waters of Savannah River from its confluence with the Atlantic  Ocean upstream to the Lake J. Strom Thurmond Dam	Striped, Hybrid or White Bass or a combination	27 inches min	2	
Lake Hartwell & Lake Thurmond	Striped or Hybrid Bass or a combination	Only 3 fish over 26 inches	10	

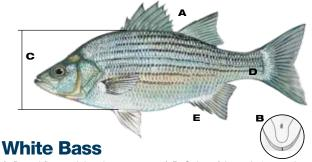
### **TEMPERATE BASS IDENTIFICATION**




- **A.** Dorsal fins joined by a membrane.
- B. No tooth patches on tongue.
- C. Body deepest in front of 1st dorsal fin.
- **D.** No stripes present or only faintly striped on lower body only.
- E. 2nd spine almost equal the length of 3rd spine.



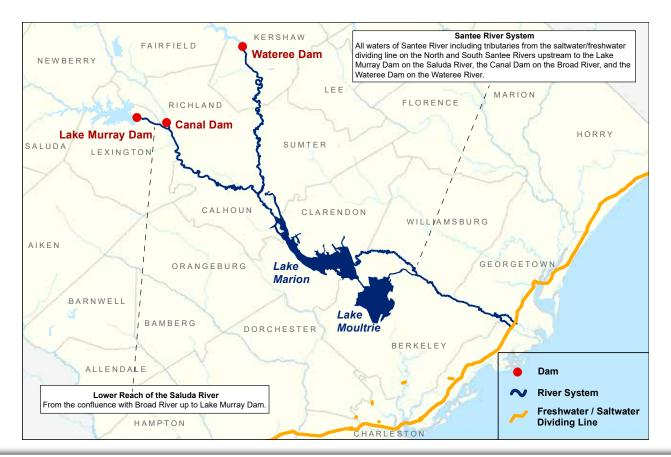
- A. Dorsal fins not joined.
- B. Back of tongue has 2 distinct tooth patches.
- C. Body slender, less than 1/3 length.
- **D.** Stripes distinct, sometimes broken, several extend to tail.
- E. 2nd spine 1/2 the length of 3rd



- A. Dorsal fins not jointed.
- B. Back of tongue has 1 tooth patch.
- C. Body deep, more than 1/3 length.
- D. Stripes faint, only 1 extends to tail.
- E. 2nd spine 2/3 the length or more of 3rd spine.



- A. Dorsal fins not joined.
- B. Back of tongue has 2 distinct tooth patches.
- C. Body deep, more than 1/3 length.
- **D.** Stripes distinct, usually broken, several extend to tail.
- E. 2nd spine 2/3 or more the length of



#### **GAME FISH SIZE & POSSESSION LIMITS BROOK, BROWN & RAINBOW TROUT**


- A total of 40 game fish may be kept in any one day. This total shall not exceed more than the limits or exceptions listed below. Any game fish or species with a size limit listed must be landed with head and tail fin intact. All freshwater fish species in the state of South Carolina are measured using total length. Special limits and regulations apply to SCDNR managed lakes.
- Check with state parks, city reservoirs or county parks for special limits and regulations that apply to those areas.

WATER BODY	SIZE LIMIT	POSSESSION LIMIT	BAIT & TACKLE RESTRICTIONS
Statewide except the water bodies listed below:	Any length	5	None
Waters on Georgia Border	Any length	5	None
Chauga River (SC Hwy 290 [Cassidy Bridge Road] upstream to Bone Camp Creek)	Any length	Nov. 1 - May 14: Catch and Release only	Unlawful to use or possess any lure or bait except single hook artificial lures.
		May 15 - Oct. 31: 5	None
Chattooga River (Hwy 28 to Reed Creek)	Any length	Nov. 1 - May 14: Catch and Release only	Unlawful to use or possess any lure or bait except single hook artificial lures.
		May 15 - Oct. 31: 5	None
Cheohee Creek	Any length	5	None
Cheohee Creek (portion that runs through the Piedmont Forestry Center) Open Mon, Wed, Sat or as posted	Any length	Nov. 1 - May 14: Catch and Release only	Unlawful to use or possess any lure or bait except single hook artificial lures
		May 15 - Oct. 31: 5	None
Corbin Creek (from confluence with Howard Creek upstream to SC Hwy 130)	Any length	Nov. 1 - May 14: Catch and Release only	Unlawful to use or possess any lure or bait except single hook artificial lures.
		May 15 - Oct. 31: 5	None
Devils Fork Creek	Any length	Nov. 1 - May 14: Catch and Release only	Unlawful to use or possess any lure or bait except single hook artificial lures.
		May 15 - Oct. 31: 5	None
Eastatoe Creek (Keowee to Roy Jones Road)	Any length	Nov. 1 - May 14: Catch and Release only	Unlawful to use or possess any lure or bait except single hook artificial lures.
		May 15 - Oct. 31: 5	None

### DO YOU KNOW THE DIFFERENCE?







Note short anal fin

It is unlawful to transport, purchase, possess or sell live snakehead in South Carolina. If you catch a snakehead, DO NOT RELEASE IT! Keep the fish, freeze it or place it on ice and contact:

> S.C. Department of Natural Resources (803) 366-7024 or (843) 661-4767

### GAME FISH SIZE & POSSESSION LIMITS (CONTINUED) BROOK, BROWN & RAINBOW TROUT

- A total of 40 game fish may be kept in any one day. This total shall not exceed more than the limits or exceptions listed below. Any game fish or species with a size limit listed must be landed with head and tail fin intact. All freshwater fish species in the state of South Carolina are measured using total length. Special limits and regulations apply to SCDNR managed lakes.
- Check with state parks, city reservoirs or county parks for special limits and regulations that apply to those areas.

WATER BODY	SIZE LIMIT	POSSESSION LIMIT	BAIT & TACKLE RESTRICTIONS
Eastatoe Creek (portion on Eastatoe Creek Heritage Preserve)	Any length	5	Unlawful to use or possess any lure or bait except artificial lures.
Howard Creek (from confluence with Corbin Creek upstream to confluence with Limberpole Creek)	Any length	Nov. 1 - May 14: Catch and Release only	Unlawful to use or possess any lure or bait except single hook artificial lures.
		May 15 - Oct. 31: 5	None
Lower Saluda River (All waters of Saluda River from confluence with Broad River upstream to Lake Murray Dam)	Only 1 fish may be more than 16 inches	5	None
Lower Saluda River from the east bound I-20 bridge down- stream to Stacey's Ledge	Catch and Release Only	Catch and Release Only	None
Matthews Creek (from Asbury Drive Bridge at Asbury Methodist Camp upstream including all tributaries and headwaters)	Any length	5	Unlawful to use or possess any lure or bait except single hook artificial lures.
Matthews Creek (downstream from Asbury Drive Bridge at Asbury Methodist Camp downstream to the confluence with South Saluda River)	Any length	5	None
Middle Saluda (from the foot bridge at Jones Gap State Park Office upstream to US Hwy 176 in Greenville County)	Any length	5	Unlawful to use or possess any lure or bait except single hook artificial lures.
Middle Saluda (from Hugh Smith Road Bridge upstream to the foot-bridge at Jones Gap State Park) Open Mon, Wed, Sat	Any length	Catch and Release only	Unlawful to use or possess any lure or bait except single hook artificial lures.
Whitewater River (Oconee County)	Any length	5	Unlawful to use or possess any lure or bait except single hook artificial lures.
Lake Jocassee	Oct. 1 - May 31: 15 inches, but only 1 fish more than 20 inches	3	Unlawful to use or possess corn, cheese, fish eggs or imitations of
Lane uucassee	Jun. 1 - Sept. 30: Any length	Unlawful to take, attempt to take, or possess more than 3	them.
Lake Russell	Any length	5	None



### WHAT IS AN ARTIFICIAL LURE?

Artificial lure: means manufactured or handmade flies, spinners, plugs, spoons, and reproductions of live animals, which are made completely of natural or colored wood, cork, feathers, hair, rubber, metal, plastic, tinsel, styrofoam, sponge, or string, or any combination of these materials, in imitation of or as substitute for natural bait. Lures or fish eggs enhanced with scents or salts are not artificial lures. Artificially produced organic baits are not artificial lures.



### **STATE LAKES**

COUNTY	WATER BODY	ACRES	OPEN DAYS	OPEN TO FISHING	MAXIMUM BOAT/MOTOR HP
Barnwell	Lake Edgar Brown	100	Every day	24 hours a day	Motor allowed, only outboard motors rated at 10 hp or less are allowed north of Wellington Road
Berkeley	Bonneau Ferry Lakes*	150	Thur. – Sun. Mar. 2 – Oct. 31	Daylight hours	Paddle or electric trolling motor only
Cherokee	Lake Cherokee	50	Every day	24 hours a day	Paddle or electric trolling motor only
Cherokee	Lake Thicketty	100	Every day	24 hours a day	Paddle, electric trolling motor, or gas outboards 10 hp or less
Chester	Lake Oliphant	40	Mon., Wed., & Sat.	½ hour before official sunrise to ½ hour after official sunset	Paddle or electric trolling motor only
Chester	Mountain Lake 1	42	Tue., Thur., Sat., & Sun.	½ hour before official sunrise to ½ hour after official sunset	Paddle or electric trolling motor only
Chester	Mountain Lake 2	7	Tue., Thur., Sat., & Sun.	½ hour before official sunrise to ½ hour after official sunset	Paddle or electric trolling motor only
Darlington	Dargan's Pond	50	Closed	Closed	N/A
Greenwood	Star Fort Pond	22	Wed., Fri., & Sat. April 1 - Nov. 1	½ hour before official sunrise to ½ hour after official sunset	Paddle or electric trolling motor only
Hampton	Lake George Warren	400	Every day	24 hours a day	Paddle, electric trolling motor, or gas outboards 10 hp or less
Lancaster	Lancaster Reservoir	60	Thur. & Sat.	½ hour before official sunrise to ½ hour after official sunset	Paddle or electric trolling motor only
Lancaster	Sunrise Lake	25	Mon., Wed., & Sat.	½ hour before official sunrise to ½ hour after official sunset	Paddle or electric trolling motor only
Lee	Lake Ashwood	75	Every day, except Tue.	Closed	Paddle, electric trolling motor, or gas outboards 10 hp or less
Marlboro	Lake Paul Wallace	300	Every day	24 hours a day	Fishing side - Paddle, electric trolling motor or outboard motors 10 hp or less
Spartanburg	Lake Edwin B. John- son	40	Every day	½ hour before official sunrise to ½ hour after official sunset	Paddle or electric trolling motor only
Union	Jonesville Reservoir	25	Mon., Wed., & Sat.	½ hour before official sunrise to ½ hour after official sunset	Paddle or electric trolling motor only
Union	Lake John D. Long	80	Every day	½ hour before official sunrise to ½ hour after official sunset	Paddle or electric trolling motor only
York	Draper WMA Lakes**	2.5, 1.2, & 1.3	Every day, except Tue.	½ hour before official sunrise to ½ hour after official sunset	No boats allowed

Note: Statewide size & possession limits apply for all other species, unless noted otherwise. For detailed information, visit www.dnr.sc.gov/lakes/state/

<sup>\*</sup> Adult/youth fishing only. Each youth (17 and younger) must be accompanied by no more than 2 adults, 18 years of age or older. The youth must actively fish. Fishing is not allowed during scheduled deer and turkey hunts. See Bonneau Ferry WMA hunt regulations for hunt dates.

<sup>\*\*</sup> Daily creel limits are combined for all Draper WMA Lakes.

CATFISH CREEL/ SIZE LIMITS	BASS CREEL/ SIZE LIMITS	BREAM CREEL/SIZE LIMITS	STATEWIDE CRAPPIE CREEL LIMIT APPLY?	MINNOWS ALLOWED AS BAIT?	BOAT RAMP	FISHING PIER	HANDICAP ACCESS
3	3 (16" or longer)	20	Yes, but no min size	Yes	x	x	×
5	2	10	Yes	Yes	Х		Limited
3	3	20	Yes, but no min size	Yes	X	X	x
3	3	20	Yes, but no min size	Yes	X		
3	3	10	Yes, but no min size	No	х	х	x
3	1	10	Yes, but no min size	No	X		
3	1	10	Yes, but no min size	No		x	X
N/A	N/A	N/A	N/A	N/A	X	X	x
3	3	10	Yes, but no min size	No		х	x
3	3	20	Yes, but no min size	Yes	X	X	x
3	2 (16" or longer)	20	Yes	No	X		
3	2	10	Yes, but no min size	No	x		
3	3	15	Yes, but no min size	No	x	X	x
3	Catch & Release only	20	Yes, but no min size	No	X	x	
3	3	10	Yes, but no min size	No	x	X	x
3	3	10	Yes, but no min size	No	x	x	x
3	3	10	Yes, but no min size	No	X	X	X
3	3	15	Yes, but no min size	No			

# **FRESHWATER NONGAME FISHING REGULATIONS**

# **Freshwater Nongame Fish**

Freshwater nongame fish are any freshwater fish species not classfied as game fish.

# **General Information**

- Nongame fish may be taken with any lawful nongame fishing device. Nongame fish may also be taken with hook and line. A fisherman may only use four rods and reels. A fisherman fishing from a boat may use an unlimited number of rods and reels if all persons in the boat 16 years and older have valid fishing licenses.
- Nongame fishing permits and tags may be purchased from SCDNR only. Applications may be obtained at www.dnr.sc.gov or by calling 803-734-3833.
- Nongame fishing permits and tags are required, in addition to a valid South Carolina recreational fishing license (also applies to youth under 16), to use the following devices for recreational purposes:
  - » up to 1 trotline with not more than 50 hooks
  - » not more than 50 set hooks
  - » not more than 50 jugs
  - » up to 2 traps
  - » 1 gill net no more than 100 yards in length or 3 gill nets, none of which exceed
- 30 yards in length (This does not apply to shad and herring. See page 43).
- » up to 2 eel pots
- » 1 recreational net on the Wateree River, licensee 65 years and older. Repeals January 1, 2021.
- With a valid South Carolina fishing license and no additional tags
  or permits, archery equipment, cast nets, crayfish traps (5 or less),
  gigs, hand grabbing, minnow seines, minnow traps and spears
  may be used in freshwaters except lakes owned or managed by
  the DNR to take nongame fish. This requirement applies to all
  freshwaters of the state inland of the saltwater-freshwater dividing lines, except privately-owned ponds.
- Nongame fishing devices are not allowed in certain waters. The maximum number of devices allowed per area is shown in the Nongame Device Limits by Location (See page 40).
- A tag must be attached to the device for which it was issued, and each permit and tag identification receipt must be in the licensee's possession while engaging in the activity.
- On Lakes Marion and Moultire and the Congaree, Wateree and upper reach of Santee Rivers only 1 blue catfish over 36 inches and there is no possession limit.
- Native freshwater mussels cannot be taken without a permit from the Department of Natural Resources. The non-native Asian clams, also known as *Corbicula* may be taken. Contact the Freshwater Fisheries Section at 803-734-3891 for permit.
- Game fish must be immediately released if caught by net or trap
  or any other device used for catching nongame fish.
- Federal law requires passenger for hire service operating on U.S. navigable waters to comply with minimum federal safety and personnel licensing laws and regulations. Vessels that are carrying paying passengers must have a Captain that is USCG Licensed/ USCG Vessel Inspected. Please contact USCG for more information 1-888-427-5662.

# Shad/Herring

Includes American and hickory shad and blueback herring.

 To take shad for recreational purposes by hook and line, cast net, or skimbow net in waters of the state, a person must have the appropriate freshwater or saltwater recreational fishing license.

- American shad and herring may be harvested by skimbow net from February through April. Only 10 shad per person per day or 1 US bushel of herring per person per day, except in the Santee River and Rediversion Canal (which is 20 shad per person per day), can be harvested. Gill nets are allowed to harvest American shad and herring for commercial use. If fishing gill nets recreationally, one must adhere to the recreational limits.
- It is unlawful to possess saltwater or freshwater game fish or fishing tackle capable of taking saltwater or freshwater game fish while taking or attempting to take shad or herring with gillnets.
- It is unlawful to take shad by hook and line or by skimbow net while operating or possessing any commercial fishing equipment for taking shad or herring.
- Herring fishery area closures: Herring fishery closed in the Savannah River seaward of the Augusta Diversion Dam. All rivers in
  the Winyah Bay River System (which are all waters of Winyah Bay
  east of a line running south from the southern tip of North Island
  to the eastern tip of Sand Island, and extending to the mouths of
  the Sampit, and Waccamaw Rivers) are closed to herring fishing,
  except for the Great Pee Dee River.
- Herring fishing is prohibited within one hundred feet of the fish lift exit channel at St. Stephens Powerhouse.
- See detailed shad & herring info on page 43.

# **Commercial Fishing**

- A commercial freshwater fishing license must be in possession to take nongame fish by any method from public waters and sell or offer for sale such nongame fish, and/or fish with the following nongame fishing devices:
  - » 6 or more crayfish traps
  - » 3 or more eel pots
  - » 2 or more hoop nets
  - » 3 or more traps, or
- » 2 or more trotlines or fish trotlines with more than 50 hooks.
- » 4 or more gill nets (or a total of more than 100 yards of net). (This does not apply to shad and herring. See page 43.)
- Strikers are defined as persons other than the licensed freshwater commercial fishermen, who under immediate supervision assists a licensed commercial freshwater fisherman, but does not use separate nongame fishing devices from the vessel engaged in commercial fishing. A striker is not required to have a commercial or recreational freshwater fishing license.
- On Lakes Marion and Moultire and the Congaree, Wateree and upper reach of Santee Rivers only 1 blue catfish over 36 inches and there is no possession limit.
- To qualify for a resident commercial saltwater fishing license, one must have been a resident of this state for the past 365 consecutive days and furnish proof to SCDNR at the time of application.

# **Markers & Identification of Nongame Devices**

• Trotlines, traps, eel pots, gill nets, and hoop nets must be marked with a white floating marker not less than a capacity of one quart and not more than a capacity of one gallon and must be made of solid, buoyant material that does not sink if punctured or cracked. A floating marker must be constructed of plastic, PVC spongex, plastic foam, or cork. A hollow buoy or float, including plastic, metal, or glass bottles or jugs, must not be used, except that a manufactured buoy or float specifically designed for use with nongame fishing devices may be hollow if constructed of heavy duty plastic material and approved by the department. The owner's name and department customer identification number must be legible on each of the white floating markers. Both com-

mercial and recreational fishermen shall comply with provisions of this title pertaining to the marking and use of a nongame fishing device. A trotline must be marked on both ends.

 A commercial trotline must be marked at intervals of every 50 hooks. A commercial trotline which uses fifty or fewer hooks must be marked at intervals of 25 hooks. A recreational trotline must be marked at intervals of every 25 hooks. Each interval float must be 'International Orange' in color.

# **Bait**

- No game fish (except bream, excluding redbreast, cut into two or more equal parts), live bait or any bait other than bait listed below shall be used with trotlines, set hooks and jugs: soap, doughballs, shrimp, grapes or meat scraps (which may not include insects, worms and other invertebrates).
  - » On the Edisto, Black, Sampit, Great Pee Dee, Little Pee Dee, Lumber, Lynches and Waccamaw Rivers, live nongame fish and bream, excluding redbreast, may be used with single-barbed set hooks that have a shank-to-point gap of fifteen-sixteenths inches or greater.
  - » On the Black, Great Pee Dee, Little Pee Dee, Lumber, Lynches and Waccamaw rivers, live nongame fish and bream, excluding redbreast, may be used on trotlines having not more than 20 hooks with a shank-to-point gap of fifteen-sixteenths inches or greater.
- However, it is unlawful for a person to have in possession more than the lawful creel limit of bream while fishing with nongame devices on these rivers.
- There are no restrictions on the type of bait permissible in traps or eel
  pots, except that no game fish or parts thereof shall be used as bait.
- Except for bait lost while fishing, it is unlawful to intentionally release any aquatic species, including bait, regardless of the stage of its life cycle, into the waters of this State without a permit from the SCDNR.
- It is unlawful to use any nonindigenous fish as bait that is not already established in the water body being fished except the following minnows: fathead minnows, golden shiners, and goldfish, including 'black salties'. Except for bream (other than redbreast), no other game fish is allowed to be used as bait, provided, trout are allowed to be used as bait only on Lakes Hartwell, Russell, Thurmond, Tugaloo, Yonah, Stevens Creek Reservoir, and the Savannah River. When using game fish as bait to catch fish recreationally they must be included in the daily creel limit.
- There are no restrictions on the type of bait permissible in traps or eel pots except that no gamefish or parts thereof shall be used as bait.

# **Prohibited Areas**

 No nongame fishing devices of any kind may be used in SCDNR State Managed Lakes.

# **Prohibited Practices**

- Possession or use on the freshwaters of this state of any device or gear designed or used to catch nongame fish not authorized by law is prohibited. Nongame fish may not be taken by explosives, electrical devices, poison or similar means.
- Possession of game fish or tackle designed to catch game fish is prohibited while fishing traps, trotlines, or other nongame fish devices except cast nets.
- It is unlawful for any person to tamper with, fish, or use in any
  manner the nongame fishing device or gear owned and tagged
  by another person, or to take from any such device or gear, any
  fish caught therein. No fishing device shall be used, placed, set
  or fished so as to create a hazard to boating.
- No trotlines, traps or eel pots shall be placed within 200 yards of any permanent man-made structure on Lakes Marion and Moultrie nor placed anywhere in the Diversion Canal connecting Lakes Marion and Moultrie, the Tailrace Canal nor the area known as the Borrow Pit (also known as "Bar Pit") in Clarendon County.
- Nongame devices, such as set hooks, may not be attached or secured to any vegetation or structure on the Congaree National Park property bordering the Wateree or Congaree Rivers. Rules and regulations concerning the Congaree National Park may be obtained from the National Park Service at 803-776-4396 or at www.nps.gov/cong.
- A dip net is not a legal device for taking nongame fish.

# **Penalties**

- The boat, motor, fishing gear and fish of any person who is charged with unlawfully fishing, using or having in possession a gill net or hoop net on any freshwater lake or reservoir shall be confiscated.
- Any person who tampers with any non-game fishing device with intent to damage or to make it ineffective for the purpose of taking fish shall be fined not less than \$100 nor more than \$200 or imprisoned for not more than 30 days, and for stealing a device or fish caught in the device shall be fined not less than \$500 nor more than \$1,000 or imprisoned for not more than 6 months or both.
- Upon the conviction of any commercial freshwater fisherman of illegal possession of game fish or the sale or traffic in game fish, SCDNR shall suspend such person's license or privilege to fish in this state for a period of one year.



# **NONGAME METHODS & DEVICES**

# NONGAME FISH TAGS UPDATED REGULATIONS

Updated regulations and information are provided when nongame fish tags or permits are issued. Tags, permits and commercial freshwater fishing licenses are available by visiting any regional SCDNR Office, through the internet or by writing to: SCDNR-License Section, PO Box 167, Columbia, SC 29202-0167 or calling 803-734-3833. Nongame fish tags are issued at each Regional SCDNR office. Tags purchased through the internet or by mail are mailed from the Columbia office and the privilege is not valid until the tag is received by the licensee.

A fishing license is required of all persons who fish nongame fishing devices. Some devices are not permitted on certain waters. See page 40, Nongame Device Limits by Location.

# Gill Nets

(Not for shad and herring; see page 43).

# Description

Nets must have a mesh size not less than 4-1/2 inches stretch mesh. The maximum length is 100 yards in the freshwater and no net, cable line or other device used for support of a gill net may extend more than halfway across any stream or body of water. Nets must be marked with a white floating marker (see Markers and Identification of Nongame Devices on page 36).

# Permits/Regulations

A gill net tag is required. A gill net may be placed in the freshwaters on a first come first serve basis but a gill net must not be placed within 200 yards of another gill net. Along the Little Pee Dee River upstream of Punch Bowl Landing, no net may be set within 75 feet of a gill net previously set or drifted within 75 feet of another drifting net. Nongame fish taken in shad nets lawfully fished during the open season for taking shad may be kept. A sturgeon caught must be returned immediately to the waters from where it was taken.

# Hours/Seasons

The season for taking nongame fish other than American shad and herring in the freshwaters of this State with a gill net is from Nov. 1 to Mar. 1 (where authorized) on Wednesdays, Thursdays, Fridays, and Saturdays only.

# **Hoop Nets**

#### Description

Nets made of textile netting (no wire) of a mesh size between 1 and 2 inches square enclosing a series of round hoops with two or more muzzle openings made of a netting material. The maximum size net allowed is 16 feet by 5-1/2 feet. Hoop nets must be marked with a white floating marker (see Markers and Identification of Nongame Devices on page 36).

# Permits/Regulations

A hoop net tag is required. Hoop nets must rest on the bottom and cannot be placed within 100 feet of the mouth of any tributary stream.

# Hours/Seasons

No closed season.

# Jugs

# **Description**

A single hook and line attached to a freefloating device with a minimum capacity of one pint and a maximum of one gallon. May not have more than one line.

# Permits/Regulations

A permit is required to fish up to 50 jugs (50 jug limit). A licensee's name and customer ID number must be clearly marked on each jug. Jug fishing is legal only in lakes Greenwood, Hartwell, Secession, Russell, and Thurmond and Stevens Creek Reservoir. A jug permit is not required for residents assisting jug permit holders. Jugs must be marked with name and customer ID number (see pages 37-39).

# Hours/Seasons

Must be removed from the water before one hour after official sunrise each day and not replaced prior to one hour before official sunset.

# **Set Hooks**

# **Description**

A single hook and line attached to bushes, limbs, poles, sticks or similar structures. Each set hook must be labeled with customer name and customer ID number.

On the Black, Edisto, Great Pee Dee, Little Pee Dee, Lumber, Lynches (including Clarks, Mill and Muddy Creeks), Sampit and Waccamaw Rivers, live nongame fish and bream, excluding redbreast, may be used with singlebarbed set hooks that have a shank-to-point gap of fifteen-sixteenths inches or greater. However, it is unlawful for a person to have in possession more than the lawful creel limit of bream while fishing with nongame devices on these rivers.

# Permits/Regulations

A permit is required to fish up to 50 hooks (50 hook limit). Set hooks must be marked with name and customer ID number (see page 39).

#### Hours/Seasons

Must be removed prior to one hour after official sunrise each day and cannot be reattached prior to one hour before official sunset.

# **Traps**

Traps & eel pots described below must be marked with a white floating marker (Markers and Identification of Nongame Devices, page 36-37).

# Trap Type 1 Description

The trap may be made of wire or textile material and be cylindrical in shape of a length not more than 6 feet and a width of not more than 3 feet. The mesh shall not be smaller than 1 inch by 1 inch, and there shall be only one application of exterior wire to the trap. The muzzle shall have one of the following designs: A trap door on the second muzzle or catch muzzle which remains in a closed position and which only opens for the entry of fish into the trap; or constructed of netting so that the opening of the small end of the second muzzle or catch muzzle is held in the shape of a slit and the trap configuration constructed such that as the trap rests on the bottom, the slit shall be oriented horizontally with the greatest vertical opening being no greater than 1 inch.

# Trap Type 2 Description

The trap may be made of wood strips or slats and be cylindrical or rectangular in shape. The length shall not exceed 6 feet, and the width or diameter shall not exceed 2 feet. The throat opening of the catch muzzle in a resting position shall not exceed 3 inches measured in any direction. The sides, top and rear of the trap shall have a minimum of one inch opening between the slats to allow for the escape of small catfish. This shall apply only to the last 12 inches of the trap.

# **Eel Pot Description**

Pots no larger than 24 inches by 48 inches and constructed of wire with a mesh size no smaller than 1/2 by 1/2 inch, except for the throat or muzzle and the end opposite the throat or muzzle. The throat opening shall not exceed 2 inches measured in any direction. (Permit required, call 843-953-9311)

# Permits/Regulations

A tag is required for each trap or eel pot. A permit is required for the harvest of eels in both freshwater and saltwater. Traps and eel pots may be suspended in water at a depth which does not create a hazard to watercraft. No trap or eel pot shall be placed within 100 feet of the mouth of any tributary stream. No crab pot or trap of like design may be used in the freshwaters of this state.

#### Hours/Seasons

No closed season.

# **Trotlines**

# **Description**

Two or more hooks attached to a line which is rigged horizontally and marked with a white floating marker. Stainless steel hooks are prohibited statewide. Hooks used in Lakes Marion and Moultrie ONLY must measure 7/16 inch or less between point and shank.

On the Black, Great Pee Dee, Little Pee Dee, Lumber, Lynches (including Clarks, Mill and Muddy Creeks) and Waccamaw rivers, live nongame fish and bream, excluding redbreast, may be used on a trotline having not more than 20 hooks with a shank-to-point gap of fifteen-sixteenths inches or greater. However, it is unlawful for a person to have in possession more than the lawful creel limit of bream while fishing with nongame devices on these rivers. (See Markers and Identification of Nongame Devices on page 36-37).

# **Permits/Regulations**

A tag is required for each trotline with up to 50 hooks. Trotlines with more than 50 hooks require a tag for every 50 hooks or less. No trotline shall be attached in any manner to another trotline or to the support or float of another trotline. No trotlines allowed within 100 feet of the mouth of any tributary stream.

# Hours/Seasons

Trotlines must be inspected and fish removed at least every 24 hours. From Apr. 1 to Oct. 1, no trotline is permitted in any waters from one hour after official sunrise to one hour before official sunset, unless the trotline is sunk to the bottom or a minimum depth of four feet below the surface. From Oct. 2 to Mar. 31, trotlines may be left in the water 24 hours per day at any depth.

# Other Devices Crayfish Trap

A device constructed of coated wire with the opening of the throat or flues not exceeding 2-1/4 inches with a minimum mesh size of 1/4 inch bar mesh. All crayfish traps must be marked with the name and customer ID number. These traps only may be used in those bodies of water permitted. A commercial fisherman may fish up to fifty crayfish traps. A recreational fisherman may fish up to five crayfish traps.

#### Minnow Seine

Must not be greater than 4 feet in depth by 20 feet in length with a mesh size of not more than 1/4 inch square mesh. It is unlawful to have in possession a minnow seine from 10 PM to official sunrise. Must be marked with name and customer ID number.

# Minnow Trap

A cylindrical device not longer than 24 inches and no more than 30 inches in circumference or a rectangular device not larger than 24 inches long, 8 inches high, and 9 inches wide. The mesh must be no smaller than 1/4 inch bar mesh. The throat opening of the funnel of the trap may not exceed 1 inch in diameter. All

minnow traps must be marked with the user's name and customer ID number. A minnow trap may be fished with a recreational license only, with a limit of 5 for each person, and must not be fished for commercial purposes.

# Seine

A net having a stretch mesh of not less than 1 inch and not more than 1-1/2 inches which does not exceed 75 feet in length or 6 feet in depth. It shall be unlawful to anchor a seine and leave it unattended.

# **Skimbow Net**

A hand-operated dip net with the bow constructed of wood with wire or textile netting with a mesh size not greater than 1-1/2 inches square. The bow shall not exceed 14 feet in any direction and may be used only from Feb. 1 through Apr. 30 for shad or herring. A skimbow net can only be fished from a boat and used only for recreational fishing.

# **Dip Net**

A dip net is not a legal device for taking nongame fish.





# **NONGAME DEVICE LIMITS BY LOCATION**

#### **Ashepoo River**

#### **Recreational Devices**

- Eel Pots: 2
- Set Hooks: 50

#### **Commercial Devices**

- Eel Pots: 75
- Set Hooks: 50

# **Ashley River**

#### **Recreational Devices**

- Eel Pots: 2
- Set Hooks: 50

### **Commercial Devices**

- Eel Pots: 75
- Set Hooks: 50

## Black Creek including Lakes Robinson & Prestwood

Darlingon, Florence & Chesterfield counties.

## **Recreational Devices**

- Gill Nets: nongame nets in season
- Set Hooks: 50
- Trotlines: 1 line with 50 hooks maximum

#### **Commercial Devices**

- Gill Nets: nongame nets in season
- Set Hooks: 50
- Trotlines: 250 hooks maximum no more than 5 lines

#### **Black River**

# **Recreational Devices**

- Gill Nets: nongame nets in season
- Set Hooks: 50
- Traps (only from Pea House landing downstream): 2
- Trotlines: 1 line with 50 hooks maximum

#### **Commercial Devices**

- Gill Nets: nongame nets in season
- Set Hooks: 50
- Traps (only from Pea House landing downstream): 10
- Trotlines: 250 hooks maximum no more than 5 lines

# **Broad River**

#### **Recreational Devices**

- 1 Seine upstream from SC State Highway 34 Bridge to the NC/ SC state line only: 1
- Set Hooks: 50
- Traps: 2
- Trotlines: 1 line with 50 hooks maximum

#### **Commercial Devices**

- Set Hooks: 50
- Traps: 5
- Trotlines: 150 hooks maximum no more than 3 lines

#### **Bush River**

#### **Recreational Devices**

• Seine: 1

#### **Catawba River**

From the Lake Wylie Dam to the Cedar Creek Dam including the in-stream reservoirs.

#### **Recreational Devices**

- Seines not allowed.
- Set Hooks: 50
- Traps: 2
- Trotlines: 1 line with 50 hooks maximum

#### **Commercial Devices**

- Seines not allowed.
- Set Hooks: 50
- Traps: 2
- Trotlines: 150 hooks maximum no more than 3 lines

# **Combahee River**

#### **Recreational Devices**

- Eel Pots: 2
- Set Hooks: 50
- Trotlines: 1 line with 50 hooks maximum

#### **Commercial Devices**

- Eel Pots: 75
- Set Hooks: 50
- Trotlines: 250 hooks maximum no more than 5 lines

#### **Congaree River**

#### **Recreational Devices**

- Set Hooks: 50
- Traps: 2
- Trotlines: 1 line with 50 hooks maximum

#### **Commercial Devices**

- Hoop Nets: 10
- Set Hooks: 50
- Traps: 10
- Trotlines: 150 hooks maximum no more than 3 lines

#### **Cooper River**

Berkeley & Charleston counties.

#### **Recreational Devices**

- Eel Pots (not allowed upstream from Wadboo Creek): 2
- Pump Nets: 1
- Set Hooks (not allowed upstream from Wadboo Creek): 50
- Skimbow Nets: 1
- Traps (not allowed upstream from Wadboo Creek): 2
- Trotlines (not allowed upstream from Wadboo Creek): 1 line with 50 hooks maximum

#### **Commercial Devices**

- Eel Pots (not allowed upstream from Wadboo Creek): 5
- Elver Fyke nets allowed on all tributaries and on the main branch from the saltwater/freshwater dividing line upstream to the CSX railroad trestle on the Tail Race Canal: 10
- Set Hooks (not allowed upstream from Wadboo Creek): 50
- Traps (not allowed upstream from Wadboo Creek): 25
- Trotlines (not allowed upstream from Wadboo Creek): 150 hooks maximum no more than 3 lines

#### **Coosawhatchie River**

#### **Recreational Devices**

• Set Hooks: 50

#### **Commercial Devices**

• Set Hooks: 50

# **Durbin Creek**

Greenville & Laurens counties.

#### **Recreational Devices**

Seines: 1

#### **Edisto River**

Including the North and South Forks

## **Recreational Devices**

- Eel Pots: 2
- Set Hooks: 50
- Trotlines: 1 line with 50 hooks maximum

## **Commercial Devices**

- Fel Pots: 75
- Set Hooks: 50
- Trotlines: 250 hooks maximum no more than 5 lines

#### **Enoree River**

#### **Recreational Devices**

- Seine allowed from the Norfolk-Southern Railroad in Greenville County downstream to the confluence with the Broad River: 1
- Set Hooks: 50
- Traps: 2
- Trotlines: 1 line with 50 hooks maximum

#### Commercial Devices

- Set Hooks: 50
- Traps: 2
- Trotlines: 150 hooks maximum no more than 3 lines

# **Four Holes Lakes system**

In Dorchester County which includes Bridge Lake, John's Hole Lake, Little Pond Lake, Mallard's Lake, Mims Lake, Mouth of Four Holes Lake, Rock's Lake, Shuler Lake, Steed's Lake and Woods Lake.

#### **Recreational Devices**

- Gill Nets: nongame nets in season
- Set Hooks: 50

#### Commercial Devices

- Gill Nets: nongame nets in season
- Set Hooks: 50

# **Great Pee Dee River**

The waters from the US Interstate Highway 95 to the saltwater/ freshwater dividing line including the navigable oxbows and sloughs and Bull Creek.

# Recreational Devices

- Eel Pots downstream from US Highway 701 to the saltwater/ freshwater dividing line: 2
- Gill Nets: nongame nets in season
- Set Hooks: 50
- Skimbow Nets: 1
- Traps: 2
- Trotlines: 1 line with 50 hooks maximum

## Commercial Devices

- Eel Pots downstream from US Highway 701 to the saltwater/ freshwater dividing line: 75
- Gill Nets: nongame nets in season
- Set Hooks: 50
- Traps: 50
- Trotlines: 250 hooks maximum
  no more than 5 lines

#### **Great Pee Dee River**

The waters from US Interstate Highway 95 to the NC/SC State Line including the navigable oxbows and sloughs.

#### **Recreational Devices**

- Gill Nets: nongame nets in season
- Set Hooks: 50
- Traps: 2
- Trotlines: 1 line with 50 hooks maximum

#### **Commercial Devices**

- Gill Nets: nongame nets in season
- Hoop Nets: upstream from SC Highway 34 to the NC/SC State Line: 50
- Set Hooks: 50
- Traps: 50
- Trotlines: 250 hooks maximum no more than 5 lines

#### **Jefferies Creek**

#### Florence County.

#### **Recreational Devices**

- Gill Nets: nongame nets in season
- Set Hooks: 50
- Trotlines: 1 line with 50 hooks maximum

# **Commercial Devices**

- Gill Nets: nongame nets in season
- Set Hooks: 50
- Trotlines: 250 hooks maximum no more than 5 lines

#### Lake Greenwood

# **Recreational Devices**

- Jugs: 50
- Traps: 2
- Trotlines: 1 line with 50 hooks maximum

## **Commercial Devices**

- Traps: 5
- Trotlines: 150 hooks maximum no more than 3 lines

# Lake Hartwell

#### **Recreational Devices**

- Jugs: 50
- Traps: 2
- Trotlines: 1 line with 50 hooks maximum

#### **Commercial Devices**

- Jugs: 50
- Traps: 5
- Trotlines: 150 hooks maximum no more than 3 lines

#### **Lake Keowee**

#### **Recreational Devices**

- Traps: 2
- Trotlines: 1 line with 50 hooks maximum

#### **Commercial Devices**

- Traps: 5
- Trotlines: 150 hooks maximum no more than 3 lines

# Lakes Marion and Moultrie and the upper reach of the Santee River

#### **Recreational Devices**

- Traps: 2
- Trotlines (hooks must have a gap or clearance between point and shank no greater than 7/16"): 1 line with 50 hooks maximum

## **Commercial Devices**

- Traps: 25
- Trotlines (hooks must have a gap or clearance between point and shank no greater than 7/16"): 3 lines with not more than 400 hooks on each line

## **Lake Murray**

# **Recreational Devices**

- Traps: 2
- Trotlines: 1 line with 50 hooks maximum

#### **Commercial Devices**

- Traps: 5
- Trotlines: 150 hooks maximum no more than 3 lines

#### **Lake Russell**

# **Recreational Devices**

- Jugs: 50
- Traps: 2
- Trotlines: 1 line with 50 hooks maximum

#### **Commercial Devices**

- Traps: 5
- Trotlines: 150 hooks maximum no more than 3 lines

# **Lake Secession**

## **Recreational Devices**

- Jugs: 50
- Traps: 2
- Trotlines: 1 line with 50 hooks maximum

#### **Commercial Devices**

- Traps: 5
- Trotlines: 150 hooks maximum no more than 3 lines

#### Lake Thurmond and Stevens Creek Reservoir

#### **Recreational Devices**

- Jugs: 50
- Traps: 2
- Trotlines: 1 line with 50 hooks maximum

#### **Commercial Devices**

- Traps: 5
- Trotlines: 150 hooks maximum no more than 3 lines

# **Lake Wateree**

#### **Recreational Devices**

- Traps: 2
- Trotlines: 1 line with 50 hooks maximum

#### **Commercial Devices**

- Traps: 5
- Trotlines: 150 hooks maximum no more than 3 lines

## **Lake Wylie**

#### **Recreational Devices**

- Traps: 2
- Trotlines: 1 line with 50 hooks maximum

#### **Commercial Devices**

- Traps: 5
- Trotlines: 150 hooks maximum no more than 3 lines

#### **Little Pee Dee River**

Including Russ's Creek and other navigable oxbows and sloughs.

## Recreational Devices

- Gill Nets: nongame nets in season
- Set Hooks: 50
- Trotlines: 1 line with 50 hooks maximum

#### **Commercial Devices**

- Gill Nets: nongame nets in season
- Set Hooks: 50
- Trotlines: 250 hooks maximum no more than 5 lines

# **Little River**

From Mars Bridge in McCormick County up to the confluence of Barkers Creek (Long Branch) and Corner Creek in Anderson County.

#### **Recreational Devices**

• Seine: 1

## Log Creek

# Edgefield County. Recreational Devices

• Seine: 1

## **Long Cane Creek**

McCormick County from above Patterson Bridge on SC Highway S-33-117 upstream to the SC Highway S-1-75 in Abbeville County.

#### **Recreational Devices**

• Seine: 1

# **Louther's Lake**

Darlington County.

#### **Recreational Devices**

- Gill Nets: nongame gill nets in season
- Set Hooks: 50

#### **Commercial Devices**

- Gill Nets: nongame gill nets in season
- Set Hooks: 50

#### **Lumber River**

## **Recreational Devices**

- Gill Nets: nongame gill nets in season
- Set Hooks: 50
- Trotlines: 1 line with 50 hooks maximum

# **Commercial Devices**

- Gill Nets: nongame gill nets in season
- Set Hooks: 50
- Trotlines: 5 lines with 250 hooks maximum

# Lynches River

Includes Clarks Creek, Mill Creek

# and Muddy Creek.

- Recreational Devices
   Gill Nets: nongame nets in
- season
- Set Hooks: 50Trotlines: 1 line with 50 hooks

# maximum

- Commercial Devices
   Gill Nets: nongame nets in season
- Set Hooks: 50
- Trotlines: 5 lines with 250 hooks maximum

# **Mulberry Creek**

Greenwood County.

# Recreational Devices

Seine: 1

# **New River**

#### Recreational Devices

Set Hooks: 50

# **Commercial Devices**

• Set Hooks: 50

# **NONGAME DEVICE LIMITS BY LOCATION**



#### **Pacolet River**

#### **Recreational Devices**

- Seine: 1
- Set Hooks: 50
- Traps: 2
- Trotlines: 1 line with 50 hooks maximum

#### **Commercial Devices**

- Set Hooks: 50
- Traps: 2
- Trotlines: 3 lines with 150 hooks maximum

# **Rabon Creek**

Laurens County.

#### **Recreational Devices**

Seine: 1

## **Reedy River**

#### **Recreational Devices**

- Seine from the Norfolk-Southern Railroad in Greenville County downstream to the backwaters of Lake Greenwood: 1
- Set Hooks: 50
- Traps: 2
- Trotlines: 1 line with 50 hooks maximum

#### **Commercial Devices**

- Set Hooks: 50
- Traps: 2
- Trotlines: 3 lines with 150 hooks maximum

#### **Rocky River**

Anderson County.

#### **Recreational Devices**

• Seine: 1

#### Salkehatchie River

# Recreational Devices

Set Hooks: 50

# **Commercial Devices**

Set Hooks: 50

# Saluda River

From SC Highway 183 in Greenville County to the backwaters of Lake Greenwood and on the Middle Reach of the Saluda River.

#### **Recreational Devices**

- Seine: 1
- Set Hooks: 50
- Traps: 2
- Trotlines: 1 line with 50 hooks maximum

#### **Commercial Devices**

- Set Hooks: 50
- Traps: 2
- Trotlines: 3 lines with 150 hooks maximum

## Saluda River, Lower Reach

#### **Recreational Devices**

- Traps: 2
- Trotlines: 1 line with 50 hooks maximum

#### **Sampit River**

#### **Recreational Devices**

- Gill Nets: nongame nets in season
- Set Hooks: 50
- Skimbow Nets: 1
- Traps: 2

## **Commercial Devices**

- Set Hooks: 50
- Traps: 25

#### **Santee River**

From USGS gauging station 1715 about 2.4 miles below Santee Dam downstream to the saltwater/freshwater dividing line including the North and South Santee Rivers.

#### **Recreational Devices**

- Eel Pots: 2
- Skimbow Nets: 1
- Traps: 2

 Trotlines: 1 line with 50 hooks maximum

#### **Commercial Devices**

- Eel Pots: 75
- Traps: 50
- Trotlines: 5 lines with 250 hooks maximum

#### Savannah River

Lower reach to the saltwater/freshwater dividing line.

#### **Recreational Devices**

- Eel Pots: 2
- Gill Nets: nongame nets in season
- Set Hooks: 50
- Traps: 2
- Trotlines: 1 line with 50 hooks maximum

#### **Commercial Devices**

- Eel Pots: 75
- Gill Nets: nongame nets in season
- Hoop Nets: 10
- Set Hooks: 50
- Traps: 40
- Trotlines: 5 lines with 250 hooks maximum

## **Stevens Creek**

From SC Highway S-19-53 upstream to the confluence of Hard Labor and Cuffytown Creeks.

# Recreational Devices

• Seine: 1

## **Thicketty Creek**

Cherokee County.

#### **Recreational Devices**

• Seine: 1

## **Tulifinny River**

# Recreational Devices

- Set Hooks: 50
- **Commercial Devices**
- Set Hooks: 50

# **Turkey Creek**

Edgefield and Greenwood counties

#### **Recreational Devices**

Seine: 1

#### **Tyger River**

#### **Recreational Devices**

- Seine: 1
- Set Hooks: 50
- Traps: 2
- Trotlines: 1 line with 50 hooks maximum

#### Commercial Devices

- Set Hooks: 50
- Traps: 2
- Trotlines: 3 lines with 150 hooks maximum

#### **Waccamaw River**

# **Recreational Devices**

- Eel Pots downstream of the junction of Bull Creek to the saltwater/freshwater dividing line; 2
- Gill Nets: nongame nets in season
- Set Hooks: 50
- Skimbow Net: 1
- Trotlines: 1 line with 50 hooks maximum

#### **Commercial Devices**

- Eel Pots downstream of the junction of Bull Creek to the saltwater/freshwater dividing line: 2
- Gill Nets: nongame nets in season
- Set Hooks: 50
- Trotlines: 5 lines with 250 hooks maximum

# **Warrior Creek**

Laurens County.

#### Recreational Devices

Seine: 1

# **Wateree River**

# Recreational Devices

- Set Hooks: 50
- Traps: 2
- Trotlines: 1 line with 50 hooks maximum
- Hoop Nets: 1 recreational net on the Wateree River, licensee 65 years and older. Repeals Janu-

# ary 1, 2021. Commercial Devices

- Hoop Nets: 10
- Hoop Nets: 10
   Set Hooks: 50
- Traps: 40
- Trotlines: 3 lines with 150 hooks
   maximum

# Wilson Creek

Greenwood County from the confluence of Wilson Creek and Ninety-Six Creek upstream to US Hwy 25/ US Hwy 178 in Greenwood County.

# Recreational Devices

• Seine: 1

# **SHAD** & HERRING FISHING REGULATIONS

# Applies to American and hickory shad and blueback herring only

# **Shad Gill Net**

A gill net used for taking or attempting to take shad in the inshore saltwaters must have a stretched mesh size of no smaller than 5-1/2 inches and a length not exceeding 900 feet. A gill net used for shad in the freshwaters must have a stretched mesh size of no smaller than 5-1/2 inches and be no longer than 600 hundred feet. Gill nets for taking shad may be freely drift fished or set.

# **Herring Gill Net**

A gill net used for taking or attempting to take herring in the salt waters of this State must have mesh size of 2-1/2 inches stretched and a length no greater than 900 hundred feet. Gill net used for taking or attempting to take herring in freshwaters must have a stretched mesh of 2-1/2 inches stretched and a length no greater than 600 hundred feet.

For more information on recreational or commercial blueback herring, American shad or hickory shad fishing requirements, contact the Office of Fisheries Management at 843-953-9311 or visit http://www.dnr.sc.gov/marine/shad.

# Recreational (unlawful to sell catch)

# Limits

# Shad

Ten shad per person per day except in Santee River and Rediversion Canal (where it is 20 per person per day)

#### Herring

One US bushel of herring per person per day. Herring Fishery closed in the Savannah River and in all rivers in the Winyah Bay River System (which means all waters of Winyah Bay east of a line running south from the southern tip of North Island to the eastern tip of Sand Island, and extending to the mouths of the Sampit, Great Pee Dee, and Waccamaw Rivers) except for the Great Pee Dee River.

# **Gear Type:**

 It is unlawful to take American shad and herring using the following nongame fishing devices: archery equipment, crayfish trap, eel pot, elver fyke net, gig, hand grabbing, hoop net, jug fishing device, minnow seine, minnow trap, pump net, seine, set hook, spear, trap or trotline.

# Hook and Line, Cast Nets or Skimbow Nets

 To take shad or herring for recreational purposes by hook and line, cast net (for bait), or skimbow net in freshwaters a person MUST have a recreational freshwater fishing license.

# **Shad Gill Net or Herring Gill Net**

- To take shad or herring for recreational purposes using a shad or herring gill net, a person MUST have a recreational fishing license, gear license, and related permits.
- Only one shad or herring gill net may be fished by occupants of a boat, and if drifted, it must be attended at all times when deployed. Additional boats in tow may not be used to increase the number of authorized nets. Must adhere to legal commercial fishing areas and the recreational limit.

# Recreational License Requirements

- If fishing recreationally in the freshwaters
  of the state, a person needs a recreational
  freshwater fishing license. If fishing recreationally in the saltwaters of the state,
  a person needs a recreational saltwater
  fishing license. If fishing in both fresh
  and saltwaters, a person MUST have
  both a recreational freshwater fishing
  license and a recreational saltwater fishing license.
- MUST have a shad gill net or herring gill net license (not the same as a gill net license).
- MUST have the required permit from the Office of Fisheries Management 843-953-0453.

# **Commercial** (selling your catch) **Gear Type:**

## **Cast Net**

 To use a cast net to take herring for commercial purposes, a person MUST have a commercial license, a gear license, and related permits.


#### **Shad Gill Net or Herring Gill Net**

 To take shad or herring for commercial purposes using a shad or herring gill net, a person MUST have a commercial fishing license, gear license, and related permits.

# Commercial License Requirements

If fishing commercially in the freshwaters
of the state, a person needs a commercial
freshwater fishing license. If fishing commercially in the saltwaters of the state,
a person needs a commercial saltwater
fishing license. If fishing in both fresh and
saltwaters, a person MUST have both a
commercial freshwater fishing and a commercial saltwater fishing license.

- MUST have a shad gill net, herring gill net or herring cast net license (not the same as a gill net license).
- MUST have the required permit from the Office of Fisheries Management 843-953-0453.









NO building permits! NO property taxes!
Classified as an RV

\*\*Easy to Finance\* & Easy to Insure\*\* \*WAC
Arrives Fully Assembled — Not A Kitt Delivered to 48 States
Available in Vinyl, Cedar, Log and Hardiboard Exteriors

866-574-5159

WWW.pinacleparkhomes.com
\*\*HILLINGUIG AVAILABLE — \*WAC
\*\*HILLINGUIG AVAILABLE — \*WAC
\*\*HILLINGUIG AVAILABLE — \*WAC

ISHIN GA HWY 3 - DCHLOCKNEE, GEORGIA 31773

# **BOATING**

# All Boats

In South Carolina, vessels may not be operated in excess of idle speed within 50 feet of an anchored vessel, wharf, pier, dock, or a person in the water. Vessels may not operate in excess of idle speed within 100 yards of the Atlantic coastline (Sec. 50-21-870).

# **Equipment**

# **Personal Flotation** Devices (PFDs)

All boats must have a US Coast Guard approved wearable type PFD for each person on board or being towed. Each PFD must be in good condition, readily available and the proper size for the intended wearer. In addition, boats 16 feet in length or longer must carry a Type IV throwable device. In South Carolina, any person under twelve years of age must wear a US Coast Guard approved Type I, II, III, or V PFD when on board a class "A" (less than 16 ft. long) boat.

# Fire Extinguisher

One Coast Guard approved hand-held portable fire extinguisher must be aboard each boat less than 26 feet if the boat is carrying passengers for hire or if the construction permits the entrapment of flammable vapors or if it has a permanently installed gas tank, including gas tanks that use any type of fastener that would hamper the immediate removal of the tank from the boat. Additional extinguishers are required in boats larger than 26 feet. Contact the SCDNR for complete regulations.

# **Navigation Lights**

Navigation Lights must be on between official sunset and sunrise.

#### Flares

Flares are required for vessels in coastal waters.

# Bells, Whistle

All boats less than 39.4 feet must carry an efficient sound producing device. Every vessel from 39.4 to 65.6 feet must carry a whistle and a bell.

# Personal Watercraft

In South Carolina, each person on a personal watercraft must wear a US Coast Guard-approved Type I, II, III or V PFD.

A personal watercraft may not be operated between sunset and sunrise and must be equipped with a self-circling or lanyard-type engine cutoff switch.

When operating a personal watercraft, one may not operate in a manner so as to leave the water completely while crossing (jumping) the wake of another vessel within 200 feet of the vessel creating the wake.

# **Marine Events**

A permit is required for any marine event with more than 20 boats. For permits or information on these and other marine events, contact Marine Law Enforcement, P.O. Box 12559, Charleston, SC 29422, 843-953-9302.

# Minimum Age of Operators

In South Carolina, boat operators under age 16 must complete a boating course approved by the SCDNR to operate a boat or personal watercraft with a 15 h.p. motor or greater, unless accompanied by an adult age 18 years or older.

# Reporting Boating Accidents

The operator of every vessel involved in a boating accident shall report to the SCDNR whenever the accident results in loss of life, loss of consciousness, medical treatment beyond first aid or disability in excess of 24 hours, or property damage in excess of the minimum amount as set by the USCG. For more information, call 843-953-9302.

# Restrictions

Airboats are prohibited on public waters of this state from the freshwater-saltwater dividing line seaward, and on that portion of Lake Marion and Santee Swamp west of the I-95 bridge upstream to the confluence of the Congaree and Wateree rivers during the season for hunting waterfowl.

# Titling & Registration Titling

The seller of a used watercraft or outboard motor in South Carolina must produce a South Carolina Certificate of Title in his/her name at the time of sale. Titles are valid until the watercraft or outboard motor is sold, traded or exchanged. A title with erasures, white out or information marked through is not valid. The owner must request a duplicate title. Titles are required for all sailboats, all outboard motors 5 horsepower and greater, and all other watercraft except: documented vessels, windsurfers, and those propelled by human power with oars, paddles or similar devices.

# Registration

Watercraft propelled by any mechanized means on navigable waters must be registered in addition to being titled in the owner's name.

# Stolen Watercraft/ Outboard Motors

The owner of a watercraft or outboard motor which has been stolen should immediately contact local law enforcement to file a report, and then the SCDNR Marine Investigations at 803-734-3856 to receive a Theft

Report form. Forms can also be found at www.dnr.sc.gov/boating in the Forms section.

# Mailing Address

SCDNR Watercraft Section, P.O. Box 167, Columbia, SC 29202-0167, or call 803-734-3857 M-F 8:30 AM-4:45 PM

For more information on boating, please refer to our Boating Handbook, visit www.dnr.sc.gov/education/boated.html or call 1-800-277-4301.

# PERSONAL PROPERTY TAXES

The bill of sale or title to any watercraft or outboard motor requires certification that personal property taxes have been paid by the named owner as of the date of sale. Selling a watercraft or outboard motor with taxes due is a violation of the law. An owner must notify the SCDNR Watercraft Section within 30 days of selling a watercraft or outboard motor. Check the status of watercraft and outboard motor titles at www.dnr.sc.gov/boating and select "SC Boat Facts" before you buy.

# VESSEL SEWAGE REGULATIONS

# It is Illegal:

- · To have a toilet installed aboard your boat without a marine sanitation device.
- · For any boat used for habitation moored at a private dock to discharge raw or treated sewage.
- · For houseboats to discharge treated or raw sewage in freshwater.
- · For any vessel to discharge treated or untreated sewage in a No Discharge Zone.

#### **Designated No Discharge Zones**

- Broad Creek (Hilton Head Island)
  - Lake Murray Lake Thurmond
- Lake Hartwell
- Lake Keowee
- · Lake Wylie

## What Can You Do?

To prevent the possible dangers that sewage can cause to humans and the environment, boaters should: use portable toilets, utilize onshore or floating restrooms, and have a Marine Sanitation Device installed on board and use a pumpout at a local marina.

For more information about vessel sewage regulations, contact SC-CVA@dnr.sc.gov, or visit www.dnr.sc.gov/cleanvessel.

KEEP OUR WATER CLEAN











LakeHartwellCountry.com (864) 646-3782



@LakeHartwellCountry









# **GENERAL INFORMATION**

# **General Information**

The following laws pertain to recreational saltwater fishing, shrimping, crabbing and shellfishing. Individuals (age 16 and older) harvesting marine resources, including finfish, oysters, clams, shrimp and crab must purchase an annual, temporary or 3 Year Saltwater Recreational Fishing License - unless fishing on a licensed public fishing pier; fishing on a licensed charter/headboat vessel while under hire; using 3 or fewer drop nets, 3 or fewer fold up traps, or 3 or fewer handlines with no hooks and a single bait per line (chicken necking); or shrimp baiting (which requires a shrimp baiting license).

Fishing piers and chartered vessels charging a fee for fishing must purchase an annual Public Fishing Pier or Charter/Headboat Vessel license, respectively. Applications for Public

Fishing Pier and Charter Vessel Licenses are available from the SCDNR office in Charleston.

Any person engaged in selling any fish or fishery product, including bait harvested in SC state waters, must first obtain the appropriate license. To qualify for a resident commercial saltwater fishing license, one must have been a resident of this state for the past 365 consecutive days and furnish proof to SCDNR at the time of application.

Regulations concerning commercial saltwater fishing are provided with commercial licenses and are available through the Marine Resources Division at the address below.

As required by S.C. Code Section 8-29-10, applicants for a commercial license or permit are required to complete an affidavit entitled "Verification of Lawful Presence in the United

States" certifying that the applicant is lawfully in the United States. The affidavit MUST be completed, notarized and returned with the application.

For more information, contact: SCDNR Licensing, P.O. Box 12559, Charleston, SC 29422, 843-953-9301, http://www.dnr.sc.gov/licensing.html.

For federal fishery limits and regulations, contact: South Atlantic Fishery Management Council, 4055 Faber Place Drive, Suite 201, North Charleston, SC 29405, 843-571-4366, www.safmc.net.

To learn about the projects and programs that received support from the Saltwater Recreational Fishing License Program this fiscal year, visit <a href="http://saltwaterfishing.sc.gov">http://saltwaterfishing.sc.gov</a>.

# Saltwater Fishing Methods & Devices

For information on how to purchase a Saltwater Recreational Fishing License see page 8.

# **Bush Lines / Pole Lines**

#### Permits/License

Saltwater Recreational Fishing License required.

#### Restrictions

Recreational fisherman may not use more than ten bush or pole lines with single hooks or baits.



508-951-9991

# **Hook & Line**

#### Permits/License

Saltwater Recreational Fishing License required. Federal Highly Migratory Species Permit required when fishing for tuna, bill-fish, swordfish, and sharks in federal waters. The same federal permit is also required for possession of these species in state waters, with the exception of sharks.

#### Restrictions

- It is unlawful to fish from a boat within 300 feet of commercial fishing piers extending into the Atlantic Ocean.
- Fishing from the shore in the waters under or within 50 feet on either side or beyond the end of any ocean fishing pier in Horry County is prohibited.

# **Gigging**

(Gig, Spear, & Bow & Arrow)

#### Permits/Licenses

Saltwater Recreational Fishing License required.

#### Restrictions

- It is unlawful to gig for flounder in salt waters during daylight hours. For the purposes of this section, gigging does not include underwater spear fishing.
- It is unlawful to gig for sharks.
- It is unlawful to gig red drum or spotted seatrout during Dec., Jan. and Feb.
- It is unlawful in Georgetown County to gig for fish in saltwaters from the northern tip of North Island to the northern tip of Magnolia Beach during daylight hours.

# **Cast Nets**

(Other than Shrimp Baiting)

#### Permits/Licenses

Saltwater Recreational Fishing License required.

# Seines & Gill Nets

(Anchor, Set, Stake & Drift Nets)

#### Permits/Licenses

Saltwater Recreational Fishing License and Gill Net Equipment License required. For more information on equipment licenses call 843-953-9311.

#### **Seasons**

No closed season in saltwater (except shad and herring see page 43).

# Restrictions

- SC gamefish (cobia, red drum, spotted seatrout, tarpon, and striped bass) may not be taken by nets. Sharks may not be taken by gill nets.
- No more than one lawful gill net can be used recreationally.
- Gill nets no longer than 100 feet with a 3-inch minimum stretched mesh size may be used only in unrestricted areas of the Atlantic Ocean. Gill nets no longer than 100 yards with 3-inch minimum stretched mesh size may be used only in special designated inshore areas.
- Gill nets must be marked with one end buoy that is international orange in color with the name and address of the owner. Operator must be within 500 feet of the net, be within hailing distance and have visual contact with the net at all times when deployed.
- Nets may not be set more than halfway across any waterway at any time.
- Stationary or fixed nets, including gill nets, may not be set or placed within 600 feet of a net previously set.
- It is unlawful to use any seine or gill net in any waters within a state park; except, small hand seines and cast nets for taking shrimp are allowed.

# **Trotlines** (Long Lines)

#### Permits/Licenses

Saltwater Recreational Fishing License and Trotline Equipment License required. For more information on equipment licenses call 843-953-9311.

#### Restrictions

- No more than two trotlines with a cumulative total of 50 hooks or baits can be used recreationally.
- Trotlines used in the inshore SC saltwaters must have at least one end buoy, international orange in color with the name and address of the owner.
- Trotlines used in the Atlantic Ocean must be marked with a buoy not less than 20 inches in diameter at each end, international orange in color, which floats in a manner to be clearly visible at all times.

# **Special Information**

# **Special Management Zones**

The following Artificial Reefs have been declared "Special Management Zones" and are protected by federal regulations: BP-25, Beaufort 45, Betsy Ross, Bill Perry, C.J. Davidson, Cape Romain, Capers, Charleston 60, Comanche, Eagles Nest, Edisto 40, Edisto 60, Edisto Offshore, Fripp Island, Georgetown, Greenville, Hilton Head, Hunting Island, Kiawah, Little

River Offshore, North Inlet, Paradise, Pawleys Island, Ten Mile, Vermilion, Wayne Upchurch, Will Goldfinch and Y-73. Fishing may be conducted only with handheld hook and line gear and spearfishing gear (excluding powerheads). The use of fish traps, longlines, gill nets and trawls is prohibited. Powerheads (bangsticks) are prohibited except for safety purposes. It is unlawful to possess, land or sell any species of fish taken with a bangstick (reef and non-reef areas). The harvest and possession of snapper grouper and coastal migratory pelagic species by commercial and recreational fishermen will be limited to the recreational bag limit within the Special Management Zones.

#### **Unlawful to Sell Gamefish & Billfish**

The following species have been declared gamefish and native caught fish may not be sold: cobia, red drum (channel bass), spotted seatrout, striped bass and tarpon. The purchase, barter, trade, or sale of billfish, including marlin, sailfish and spearfish, is unlawful regardless of where taken or landed.

#### **Prohibited Practices**

- Harvest of red drum from federal waters (3-200 miles offshore) is prohibited.
- The use of dynamite, gun powder, lime or any other explosive in or about any waters of this state is unlawful.
- It is unlawful to take, have in one's possession or to land or sell any species of fish taken by means of a bangstick or similar device.

- The commercial sale of diamondback terrapins is prohibited.
- Harvest and possession of horseshoe crabs is prohibited without a commercial permit. A permit is not required to possess a castoff or molted shell of a horseshoe crab.
- It is unlawful to sell or offer for sale any sea turtles or to offer for sale, sell or destroy any sea turtle eggs. Sea turtles are protected by the Federal Endangered Species Act.
- It is unlawful to display, feed, net, trap, harpoon, molest or otherwise interfere with the well-being or normal activity of marine mammals of the orders Cetacea, Sirenia and Pinnipedia, including but not limited to bottlenose dolphin, spotted dolphin, common dolphin, manatee, porpoise, harbor seal and any species of whale in any waters of the state. Marine mammals are also protected by federal law.
- It is unlawful to buy, sell, possess or ship Shortnose Sturgeon and Atlantic Sturgeon.

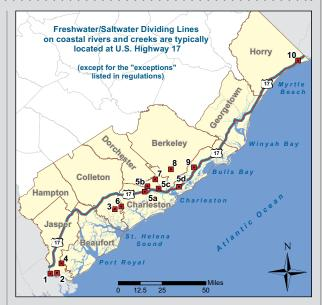
#### Marine Protected Areas (MPA's)

Four MPA's (Snowy Grouper Wreck, Northern SC, Edisto, and Charleston Deep Artificial Reef) are located off of the SC coast. Fishing or possession (unless gear is appropriately stored) of snapper grouper species and shark bottom longline gear is prohibited in these areas. For locations and more details on these MPAs, please visit www.safmc.net or call 843-571-4366.

# FRESHWATER/SALTWATER DIVIDING LINE

The dividing line between saltwater and freshwater on the rivers listed is defined in this section. All waters of the rivers and their tributaries, streams and estuaries lying seaward of the dividing lines are considered saltwaters, and all waters lying landward or upstream from all dividing lines are considered freshwaters for purposes of licensing and regulating commercial and recreational fishing. Except as otherwise provided below, the saltwater/freshwater dividing line is US Highway 17:

- On Savannah River the dividing line is the abandoned Seaboard Railroad track bed located approximately one and three-fourths miles upstream from the US Highway 17A bridge.
- 2. Wright River is salt water for its entire length.
- 3. On Ashepoo River the dividing line is the old Seaboard Railroad track bed.
- 4. On New River the dividing line is at Cook's Landing.
- Wallace River (5a), Rantowles Creek (5b), Long Branch Creek (5c), and Shem Creek (5d) are saltwater for their entire lengths.
- 6. On Edisto River the dividing line is the abandoned Seaboard Railroad track bed near Matthews Canal Cut.
- On Ashley River the dividing line is the confluence of Popper Dam Creek directly across from Magnolia Gardens.
- On Cooper River the dividing line is the seaward shoreline of Old Back River at the confluence of Old Back River downstream from Bushy Park Reservoir.
- 9. Wando River is saltwater for its entire length.
- On the Intracoastal Waterway in Horry County the dividing line is the bridge across the Intracoastal Waterway at the intersection of S.C. Highway 9 and US Highway 17.



For more information visit: www.dnr.sc.gov/marine/dividingline

# **SIZE & CATCH LIMITS**

TL=Total Length, FL=Fork Length; See page 54 for information on how to measure a fish.

**AIW**=Atlantic Intracoastal Waterway; **State Waters** extend from the saltwater-freshwater dividing line to the 3-mile limit. **Federal Waters** extend from the 3-mile limit to 200 miles offshore (international waters).

Up to date fishing regulations can be found on the SCDNR website at www.eregulations.com/ southcarolina/huntingandfishing/general-information/

Check out South Carolina saltwater fishing regulations on the Fish Rules App at *www. fishrulesapp.com*.

All species in this section must be landed with head and tail intact.

# FINFISH: INSHORE & OFFSHORE


	FINFISH: INSHORE & OFFSHORE						
SPECIES	CLOSED SEASON	BAG LIMIT	SIZE LIMIT	RESTRICTIONS			
		INSHORE FINFISH					
American Shad	No closed season for recreational hook & line harvest; For all other gears, seasons as for commercial harvest.	10 shad per person per day except in Santee River and Rediversion Canal (20 per person per day)		See page 43 for licensing, per- mitting, and gear requirements.			
Herring	See page 36 for closed areas.	1 US bushel of herring per person per day		See page 43 for licensing, per- mitting, and gear requirements.			
Black Drum		5 per person per day	14-inch to 27-inch TL				
Bluefish		3 per person per day (5 per person in the for-hire fishery)					
<b>Flounders</b> (Southern, Summer & Gulf)		10 per person per day not to exceed 20 per boat per day	15-inch TL	Bag limits apply to hook and line or gig.			
Red Drum	May not be harvested by gig Dec. 1 - Feb. 28	2 per person per day (state waters) not to exceed 6 per boat per day Possession prohibited in federal waters.	15-inch to 23-inch TL	<ul> <li>May only be taken by rod &amp; reel and gig.</li> <li>May not be harvested from federal waters.</li> </ul>			
Saltwater Catfishes (Hard- head & gafftopsail catfishes)	Possession prohibited	Possession prohibited		If caught must be released immediately.			
Sheepshead		10 per person per day not to exceed 30 per boat per day	14-inch TL				
<b>Spotted Seatrout</b>	May not be harvested by gig Dec. 1 - Feb. 28	10 per person per day	14-inch TL	<ul> <li>May only be taken by rod &amp; reel and gig.</li> </ul>			
Striped Bass	Possession prohibited: June 1 – Sept. 30 except in lower reach of the Savannah River (2 per person per day year round; see page 30 for details.)	Possession prohibited: June 1 – Sept. 30; 3 fish per person per day: Oct. 1 – May 31 except in lower reach of the Savannah River (2 per person per day year round; see page 30 for details.)	26 inch TL except in lower reach of the Savan- nah River (27 inch TL; see page 30 for details.)	May only be taken by rod & reel.			
Hybrid Bass, White Bass, & Combinations		In lower reach of the Savannah River: 2 per person per day  All other saltwaters: no bag limit	In the lower reach of the Savannah River: 27 inch TL All other saltwaters: no size limit				
Tarpon		1 per person per day	77-inch FL	May only be taken by rod & reel.			
Tripletail		3 per person per day not to exceed 9 per boat per day	18-inch TL				
Weakfish		1 per person per day	12-inch TL				
Atlantic Croaker, Spot, Whiting		50 per person per day aggregate bag limit		Bag limit applies to hook and line only.			

An operator or crew member onboard a for-hire or commercial vessel must have a valid Operator Card when underway fishing for Dolphin/Wahoo. These species are also managed by the South Atlantic Fishery Management Council (SAFMC) in federal waters. Regulations may change. Please contact the SAFMC at 843-571-4366 or *www.safmc.net* to get the most up to date regulations on these species.

The harvest and possession of coastal migratory pelagic species by commercial and recreational fishermen will be limited to the recreational bag limit within the Special Management Zones. See "Special Information" (page 47) for information on SMZs.

# FINFISH: INSHORE & OFFSHORE

SPECIES	CLOSED SEASON	BAG LIMIT	SIZE LIMIT	RESTRICTIONS				
	OFFSHORE FINFISH							
Cobia	May 1 to May 31 in state waters south of 032° 31.0' N latitude (Jeremy Inlet, Edisto Island) In federal and all other state waters, closed when Annual Catch Limit (ACL) is met	1 per person per day and no more than 3 per boat per day in State waters <b>south</b> of 032° 31.0' N 1 per person per day and no more than 6 per boat per day federal waters and state waters <b>north</b> of 032° 31.0' N	36-inch FL	<ul> <li>For-hire vessels must have a Coast- al Migratory Pelagics permit to fish for this species in federal waters.</li> <li>In state waters may only be taken by rod &amp; reel and gig.</li> </ul>				
Dolphin		10 per person per day not to exceed 60 per boat per day.  Headboats have no boat limit	20-inch FL	<ul> <li>For-hire vessels must have a Dolphin Wahoo permit to fish for this species in federal waters.</li> <li>Sale of recreational catch is prohibited.</li> </ul>				
King Mackerel		3 per person per day	24-inch FL	<ul> <li>For-hire vessels must have a Coast- al Migratory Pelagics permit to fish for this species in federal waters.</li> </ul>				
Spanish Mackerel		15 per person per day	12-inch FL	<ul> <li>For-hire vessels must have a Coast- al Migratory Pelagics permit to fish for this species in federal waters.</li> </ul>				
Wahoo		2 per person per day		<ul> <li>For-hire vessels must have a Dolphin Wahoo permit to fish for this species in federal waters.</li> <li>Sale of recreational catch is prohibited.</li> </ul>				





# **SIZE & CATCH LIMITS**

# SOUTH CAROLINA SNAPPER GROUPER COMPLEX

Many of these species are managed under annual catch limits. Seasons may be closed when catch limits are met. Visit http://sero.nmfs.noaa.gov for the latest information on the status of annual catch limits.

These species are also managed by the South Atlantic Fishery Management Council (SAFMC) in federal waters. Regulations may change. Please contact the SAFMC at 843-571-4366 or *www.safmc.net* to get the most up to date regulations on these species. You can also download the FREE mobile application Fish Rules. Fish Rules is available for both android and apple products.

Recreational, for-hire, and commercial fishermen are required to use dehooking tools and to possess a descending device that is ready for use when fishing for or possessing snapper-grouper species. They are also required to use non-stainless, non-offset circle hooks when fishing with hook and line and natural baits for snapper-grouper species.

Sale of snapper grouper under the recreational bag limit is prohibited. For-hire vessels must have a Snapper Grouper permit to fish for these species in federal waters.

The harvest and possession of snapper grouper species by commercial and recreational fishermen will be limited to the recreational bag limit within the Special Management Zones. See "Special Information" (page 47) for information on SMZs.

Sea Turtle Release Gear Requirements: For-hire vessels fishing for snapper grouper species and possessing a federal for-fire permit must have onboard NMFS approved sea turtle release gear and follow release protocols. For more information, call 727-824-5312 or visit, http://sero.nmfs.noaa.gov/sustainable fisheries/gulf sa/turtle sawfish release/index.html

SPECIES	CLOSED SEASON	BAG LIMIT	SIZE LIMIT	RESTRICTIONS
Greater Amberjack		1 per person per day	28-inch FL	<ul> <li>In April, for-hire ves- sels are limited to</li> <li>1 per person/day or</li> <li>1 per person/trip.</li> </ul>
Hogfish		2 per person per day	17-inch FL	
Wreckfish	Closed: Jan. 1 – June 30 and Sept. 1 – Dec. 31	1 per vessel per day		
		SEABASS		
Black Seabass	In federal waters, closed when Annual Catch Limit (ACL) is met	7 per person per day	13-inch TL	
		PORGIES AND SNAPPERS		
Red Porgy		3 per person per day	14-inch TL	
Vermilion Snapper		5 per person per day	12-inch TL	
Red Snapper	Possession prohibited	Possession prohibited		
Lane Snapper			8-inch TL	
Cubera, Yellowtail, Gray		10 per person per day from this group	12-inch TL	
Blackfin, Silk and Queen Snapper		To por porour por day normano group		
Mutton Snapper		5 per person per day, included in the above group limit of 10 per person per day	18-inch TL	
		GROUPER AND TILEFISH		
Gag & Black Grouper	Closed: Jan. 1 - Apr. 30	Included in the 3 grouper aggregate daily bag limit; Maximum of 1 gag or black grou- per (but not both) per person/day	24-inch TL	
Scamp, Red, Yellowfin, & Yellowmouth Groupers	Closed: Jan. 1 - Apr. 30	Included in the 3 grouper aggregate daily bag limit	20-inch TL	
Golden Tilefish, Blue- line Tilefish, and Sand Tilefish	Closed: Sept. 1 - Apr. 30	Included in 3 grouper aggregate bag limit; Blueline tilefish - 3 per person per day (May- August only); Golden tilefish – 1 fish per person per day		
Misty & Yellowedge Grouper		Included in the 3 grouper aggregate daily bag limit		
Coney, Graysby, Red Hind & Rock Hind	Closed: Jan. 1 - Apr. 30	Included in the 3 grouper aggregate daily bag limit		

SPECIES	CLOSED SEASON	BAG LIMIT	SIZE LIMIT	RESTRICTIONS
Snowy Grouper	Sept. 1 - Apr. 30	Included in the 3 grouper aggregate daily bag limit; Only 1 fish per VESSEL per day (May - August only)		
Warsaw and Speckled Hind	Possession prohibited	Possession prohibited		
Nassau & Goliath Grouper	Possession prohibited	Possession prohibited		<ul> <li>If caught must be released by cutting the line and not removing the fish from the water.</li> </ul>
	ALL OTH	ER SNAPPER GROUPER COMPLEX SPE	CIES	
Including but not limited to: Lesser Amberjack; White Grunt; Scup; Almaco & Bar Jacks; Margate; Whitebone, Knobbed, Jolthead, Saucereye & Longspine Porgies; Banded Rud- derfish; Sailors Choice; Bank Seabass		20 per person per day aggregate with no more than 10 of any one species		Tomtates are excluded from the bag limit.
Gray Triggerfish			12-inch FL	
Spadefish			14-inch TL (state waters)	30 per boat per day (state waters)



# **SIZE & CATCH LIMITS**

# SOUTH CAROLINA BILLFISH & ATLANTIC TUNAS

Federal Highly Migratory Species Permit required to fish for these species. All billfish to be released may not be removed from the water. All recreationally caught Atlantic billfish landed must be reported to NMFS within 24 hours of landing at the dock. Anglers can report by calling 1-800-894-5528 or by visiting https://hmspermits.noaa.gov/. Recreationally caught billfish may not be sold.

SPECIES	CLOSED SEASON	BAG LIMIT	SIZE LIMIT	RESTRICTIONS				
BILLFISH								
Blue Marlin			99-inch FL from lower jaw	May only be taken by rod & reel.				
White Marlin			66-inch FL from lower jaw	May only be taken by rod & reel.				
Sailfish			63-inch FL from lower jaw	May only be taken by rod & reel.				
Swordfish		1 per person per day not to exceed 4 per vessel per trip	47-inch FL from lower jaw	<ul> <li>May only be taken by rod &amp; reel and handlines. Handlines must be attached to, or remain in contact with, the vessel at all times.</li> <li>See https://hmspermits.noaa.gov for for-hire vessel bag limits.</li> </ul>				
Roundscale Spearfish			66-inch FL from lower jaw	May only be taken by rod & reel.				
Longbill Spearfish	Possession prohibited			If caught fish must be released immediately.				
ATLANTIC TUNAS								

Federal Highly Migratory Species Permit required to fish for these species except for the Other Tunas. Check current federal regulations by calling 1-888-USA-TUNA (1-888-872-8862) or checking https://hmspermits.noaa.gov/.

Albacore, Skipjack	No associated regulations.						
Bigeye Tuna	27-inch curved FL						
Bluefin Tuna	NOAA Fisheries has adjusted the Atlantic Bluefin tuna daily retention limits which applies to vessels permitted in the Highly Migratory Species Angling category and the HMS Charter/Headboat category. Visit https://www.fisheries.noaa.gov/bulletin/bluefin-tuna-angling-category-daily-retention-limit-adjustment for detailed information regarding bag limits prior to fishing.						
Yellowfin Tuna	3 per person per day per trip 27-inch curved FL						
Other tunas: Blackfin, Bonita, and Little tunny	No associated regulations.						

# **SHARKS**

Federal Highly Migratory Species Permit with a Shark Endorsement are required in federal waters to recreationally fish for, retain, possess, or land sharks. All sharks must be landed with fins, head and tail naturally attached. Recreational anglers may only catch sharks using a rod & reel or handline. All other gears prohibited. Additionally, angers fishing recreationally for sharks are required to use non-offset, non-stainless steel circle hooks, except when fishing with flies or artificial lures. Check current federal regulations and find a shark identification guide by visiting <a href="http://www.nmfs.noaa.gov/sfa/hms/compliance/regulations/index.html">http://www.nmfs.noaa.gov/sfa/hms/compliance/regulations/index.html</a>

SPECIES	CLOSED SEASON	BAG LIMIT	SIZE LIMIT	RESTRICTIONS
Dogfish (spiny & smooth)	No associated	d regulations.		
Atlantic Sharpnose		1 per person per day		
Bonnethead		1 per person per day		
Blacknose, Blacktip, Blue, Bull, Finetooth, Lemon, Nurse, Porbeagle, Spinner, Thresher, Tiger and Oce- anic Whitetip Sharks			54-inch FL	
Shortfin Mako - Females		1 shark per vessel per	83-inch FL	
Shortfin Mako - Males		day	71-inch FL	
Great Hammerhead, Scalloped Hammerhead and Smooth Hammerhead Sharks			78-inch FL	
Atlantic Angel, Basking, Bignose, Dusky, Galapagos, Longfin Mako, Narrowtooth, Night, Caribbean Reef, Sandbar, Sevengill, Caribbean Sharpnose, Silky, Big- eye Sixgill, Sixgill, Smalltail, Bigeye Thresher, Bigeye Sand Tiger, Sand Tiger, Whale and White Sharks	Possession prohibited	Possession prohibited		<ul> <li>If caught, sharks from this group must be released immediately, with- out removing it from the water.</li> </ul>

# CRUSTACEANS & SHELLFISH REGULATIONS

SPECIES	CLOSED SEASON	POSSESSION & SIZE LIMIT	RESTRICTIONS					
	CRAB, LOBSTER AND SHELLFISH							
Blue Crabs		Size Limit: 5-inch minimum cara- pace width (point to point)	Females with egg mass (sponge) must be returned to water unharmed immediately.					
Stone Crabs		Size Limit: Claws must be 2 3/4-inch minimum forearm (propodus)	<ul> <li>Only crabs with 2 claws can have one removed.</li> <li>Only the larger of the 2 claws may be kept.</li> <li>No claw may be removed from a female with egg mass.</li> <li>It is unlawful to possess any stone crab body live or dead.</li> </ul>					
Spiny Lobster		Possession Limit: 2 per person per day Size Limit: 3-inch minimum carapace	<ul> <li>Removal of tail at sea prohibited.</li> <li>No harvest of berried females.</li> <li>No explosives, poisons, spears, or piercing devices other than fishing hooks are allowed.</li> </ul>					
Oysters	Typically closed May 16 – Sept. 30; may be shortened or extended by the SCDNR. Call 843-953-9300 for season dates.	Possession Limit: 2 US bushels per person per day from public or state shellfish grounds; No boat, vehicle, or boat/vehicle combination may contain more then 3 personal limits regardless of the number of people on the boat or in the vehicle	A person may recreationally harvest shellfish (oysters and/or clams) no more than 2 days per 7 day period.					
Clams	Typically closed May 16 – Sept. 30; may be shortened or extended by the SCDNR. Call 843-953-9300 for season dates.	Possession Limit: 1/2 US bushel per person per day from public or state shellfish grounds; No boat, vehicle, or boat/vehicle combination may contain more then 3 personal limits regardless of the number of people on the boat or in the vehicle.  Size Limit: 1-inch minimum thickness	A person may recreationally harvest shellfish (oysters and/or clams) no more than 2 days per 7 day period.					
		SHRIMF						
Taking Shrimp Without Bait	Closed: Dec. 16 - Apr. 30	48 quarts whole or 29 quarts headed per day (sunrise to sunrise) per boat, per person if no boat is used, or per seining party	<ul> <li>12 dozen dead or live shrimp allowed per boat during closed season.</li> <li>See Crustacean and Shellfish Methods and Devices for Shrimp Seine Gear Restrictions (see above).</li> </ul>					
Shrimp Baiting	2020 Shrimp baiting season Sept. 11 (Noon) - Nov. 10 (Noon)	48 quarts whole or 29 quarts headed per day (sunrise to sunrise) per set of poles	<ul> <li>Participants must have a shrimp baiting license.</li> <li>License holders, while shrimping from a boat, may be assisted by a resident who is not required to have a shrimp baiting license.</li> <li>Shrimp caught over bait cannot be sold.</li> <li>No more than 10 poles can be used per license per day. Poles must be marked with reflective tape and may not exceed 1-inch in diameter and each pole must have a numbered tag attached which corresponds with the shrimp baiting license.</li> <li>No more than 10 poles can be used per boat.</li> <li>All poles of a licensed set must be within 100 linear yards of each other and sets of poles must be at least 25 yards apart. Poles may not be set within 50 yards of any dock, public landing or boat ramp. Unattended poles will be confiscated.</li> <li>Owners of private docks or persons with written permission may bait from those docks once properly licensed and with numbered tag displayed.</li> <li>Shrimp pots or traps are prohibited.</li> <li>Cast nets used for taking shrimp over bait must have a minimum mesh size of 1/2-inch square (1-inch stretch).</li> <li>Individuals who may NOT obtain a shrimp baiting license are: 1) owners or officers of a corporation which owns a vessel specified on a trawl license; 2) masters of a vessel specified on a trawl license; 3) licensed to use a cast net for a commercial purpose; 5) licensed as a wholesale seafood dealer.</li> </ul>					

# **SEASONS** & LIMITS

# Crustacean & Shellfish Methods & Devices

When fishing for crustaceans or shellfish, a Saltwater Recreational Fishing License is required — unless you are using 3 or fewer drop nets, 3 or fewer fold up traps, or 3 or fewer handlines with no hooks and a single bait per line (chicken necking); or shrimp baiting (which requires a shrimp baiting license).

## Crab Pots

# Permits/Licenses

Saltwater Recreational Fishing License required.

#### Restrictions

- Licensee can fish no more than two pots recreationally. A Commercial Saltwater Fishing License, Vessel Decal, and Gear license are required for over two pots.
- If unattended each pot float must bear the name and address or license number of owner.
- No crab pot shall be left unattended in coastal waters more than 5 days.
- No crab trap or pot may be set within 200 yards of a public boat landing or launching area or set so as to be left dry at low tide.
- A float attached to a crab pot or trap must be made of solid, buoyant material which does not sink upon being punctured or cracked. The floats must be constructed of plastic, PVC Spongex, plastic foam, or cork. The primary float for a recreational pot or trap must be yellow in color and at least ten inches in length if rectangular, cylindrical, or conical and at least five inches in diameter or width. Round or spherical floats must be at least six inches in diameter. Buoy lines for crab pots must be made of nonfloating material.
- Retaining blue crabs caught in the freshwater of the state is prohibited; any blue crabs caught must be returned to the waters immediately.

#### Shellfish

(Oysters, Clams, Mussels, Whelks, and other Mollusks)

#### Permits/Licenses

Saltwater Recreational Fishing License required.

#### Season

Typically open Oct. 1 through May 15 (1/2 hour before sunrise to 1/2 hour after sunset.) Call 843-953-9300 for season dates.

## Restrictions

 Shellfish may be harvested recreationally from State shellfish grounds and Public shellfish grounds. Public and State shellfish grounds are marked with signs. Recreational harvesting is allowed on culture permit grounds (formerly leases), but only when the harvester has in possession written permission from the culture permit holder. License must be in possession while harvesting.

\*A bushel is two 5 gallon buckets filled to a level top. Three personal limits is 6 bushels for oysters and 1.5 bushels for clams.

Maps of areas where shellfish may be gathered in season for recreation may be found on the web at www.dnr.sc.gov/marine/shellfish/shellfishmaps.html, by calling 843-953-9854 or by writing Marine Resources at PO Box 12559, Charleston, SC 29422.

# Shrimp Seines

#### Permits/Licenses

Saltwater Recreational Fishing License required.

#### Restrictions

- Maximum length of shrimp seine 40 feet, maximum depth 6 feet, minimum mesh size, 1/2 inch square (1 inch stretch), maximum mesh size 7/8 inch square (1.75 inch stretch).
- Tail bags or pockets are not allowed on seines when pulled by hand.
- Staked seines are considered commercial channel net devices; allowances and restrictions are provided with the purchase of a commercial license.

# **Trawling**

#### Permits/Licenses

Commercial Saltwater Fishing License, Vessel Decal and Gear license required.

#### Restrictions

 Trawling for personal use is restricted to the same license requirements, areas and seasons as commercial trawling. This information is provided with the license.

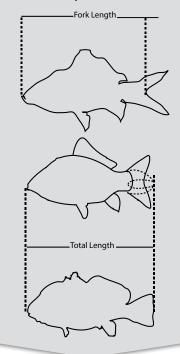
# **Shell Recycling**

Oyster shells are collected throughout the coastal area and reused for maintenance of public grounds. Call 843-953-9300 for shell drop-off site locations, or visit www.saltwaterfishing.sc.gov/oyster.html for detailed maps of locations.

# MEASURING A FISH

# How to Properly Measure a **Saltwater Fish**

TL=total length measure: From the closed mouth (snout) to the tip of the tail fin when pinched together. It is a straight line measure, not over the curvature of the body. FL=fork length measure: From the tip of the closed mouth (snout) to the center of the fork of the tail. It is a straight line measure, not over the curvature of the body.



# GUIDELINES FOR SEA TURTLE PROTECTION

If you hook or entangle a sea turtle while fishing, contact South Carolina DNR Hotline: 1-800-922-5431. Sea Turtle Handling Release Guidelines Quick Reference www.dnr.sc.gov/marine/tagfish/pdf/SeaTurtleHandlingReleaseGuidelines.pdf

- Keep hands away from turtle's mouth and flippers.
- Do not lift the turtle by the hook or by pulling on the line.
- Safely land the turtle using a net or by walking it to shore.
- Leave the hook in place with three foot of line, as removing it can cause more damage.
- Keep the turtle out of direct sunlight and cover with damp towel.
- Use non-stainless, barbless hooks when possible.

If circumstances don't permit you to hold the animal and contact DNR, cut the line as short as possible and release the turtle.

# **GENERAL RULES & REGULATIONS**

# General Information on Hunting

Hunting is defined as trying to find, seek, obtain, pursue, or diligently search for game. Regulations in this section apply to both private and public lands statewide, unless otherwise specified.

# Licenses & Permits

Licenses and permits are required for hunting in South Carolina. Detailed information on types of licenses and permits is located on pages 12 & 14. All residents and nonresidents born after June 30, 1979 must successfully complete a hunter education course that is approved by the SC Department of Natural Resources (SCDNR) before a hunting license can be obtained. For exceptions, see page 8.

# Game Zones & WMAs

South Carolina is divided into four game zones, as defined on the maps on page 60.

The SCDNR sets and regulates the methods of harvest, bag limits and other requirements for hunting on Wildlife Management Areas (WMA) statewide.

The SC General Assembly establishes seasons, limits and methods for private land statewide. The SCDNR is responsible for law enforcement statewide.

# Protected Game

The following species may be hunted ONLY during legally established seasons: bear, beaver, bobcat, deer, fox, mink, muskrat, opossum, otter, rabbit, raccoon, skunk, squirrel, weasel, waterfowl (goose, brant and duck), bobwhite quail, mourning dove, rails (marsh hen), coot, gallinule, ruffed grouse, crow, wild turkey, common snipe and woodcock.

# Protected Nongame

The following species are protected and may not be hunted, molested, caught, transported, sold or possessed in any manner without a permit: any species appearing on the state list of non-game and endangered species (R 123-150), birds of prey (eagles, hawks, osprey, owls, kites, and vultures) and non-game birds (except English sparrows, pigeons, Eurasian collard doves and starlings). Falconers must possess a SCDNR permit.

# Importation & Possession

It is unlawful to import, possess or transport for the purpose of release, or to introduce or bring into this state any live wildlife of the following types without a permit from the SCDNR: a member of the family Cervidae (deer, moose, elk, etc.), bear, turkey, furbearers (fox, raccoon, opossum, muskrat, mink, skunk, coyote, otter, bobcat, weasel and beaver), a nondomestic member of the families Suidae or Tayassuidae (pigs), or Bovidae (bison, antelope, mountain goat, mountain sheep) (50-16-20). The importation or possession of live alligators is illegal without a permit from the Department (50-15-390).

The importation or sale of live wolves is prohibited in South Carolina, except for exhibition or scientific purposes upon the approval of the SCDNR as provided by regulations (50-11-1765). It is unlawful to import coyotes. The possession and sale of live foxes and covotes is restricted by law (50-11-2630). A person may not have a live wolf in his possession without a SCDNR permit. Federal law prohibits importing, exporting, selling, buying, receiving or acquiring big cats across state lines. For information and exceptions, contact the US Fish and Wildlife Service Southeast Region, 1875 Century Blvd., Atlanta, GA 30345. Prohibition of Sale, Purchase, Donation, or Transfer of Ownership Wildlife as Pets - The Department of Health and Environmental Control's (DHEC) Rabies Control Act (47-5-50) prohibits the sale, purchase, donation, or transfer of ownership of nondomesticated carnivores (raccoons, foxes, skunks, bobcats, coyotes, wolves, wolf dogs, weasels, civet cats, spotted skunks, and lynx or the offspring born to any combinations of crossbreeding (hybrids) between these wild animals and domestic dogs or cats) to private individuals in this State. It is illegal to import native furbearing species into the state for any purpose except with a permit issued by the SCDNR. Requests for importing furbearing animals for private possession violate the spirit of the Rabies Control Act and will be denied.

Note: The SCDNR does not advocate or encourage keeping wildlife in captivity.

# **Equipment & Methods** Archery

Archery means a longbow, recurve bow, compound bow or crossbow (50-11-565). There are no restrictions on draw weight/length, arrow weight/length, or broad head weight, width, or style.

# Crossbows

Crossbows may be used on private lands and WMA lands statewide during all archery, muzzleloader or gun seasons for deer, bear and turkey.

# Primitive Weapons

For special primitive weapons seasons, primitive weapons include bow and arrow, crossbows and muzzleloading shotguns of twenty gauge or larger, and rifles of .36 caliber or larger with open or peep sights or scopes, which use black powder or a black powder substitute that does not contain nitrocellulose or nitro-glycerin components as the propellant charge. There are no restrictions on ignition systems including flintstone, percussion cap, shotgun primer, disk, or electronic. During primitive weapons season, no revolving rifles are permitted (50-11-310). Falconry Allowed.

# Transporting Firearms

There are no SCDNR restrictions on transporting firearms by licensed hunters and fishermen in a vehicle to and from the place of hunting and fishing except on WMA lands. For regulations on WMA lands see Weapons 3.4 on page 91.

# Calls, Recorded or Electronically Amplified

It is illegal to hunt, catch, take, kill or attempt to hunt, catch, take or kill any game bird or game animal with the aid of recorded calls or sounds or recorded or electronically amplified imitations of calls or sounds (50-11-40). Crows, coyotes or hogs are not game birds/animals and therefore can be hunted using electronic calls on private lands and WMA lands.

# Youth Hunting Days

Youth Hunting Days are scheduled for many species of game and are for youth 17 years of age and younger. Youth who have not completed the hunter education program must be accompanied by an adult at least 21 years of age. Only the youth may take or attempt to take game. License and tag requirements are waived for the youth hunter (50-9-740).

# Free Hunting Days - January 16 & 17 on Private Lands and January 16 on WMA lands.

This special opportunity IS ONLY VALID FOR RESIDENTS OF SC THAT DO NOT HAVE A CURRENT STATE HUNTING LICENSE. On these days, those individuals are permitted to hunt without a state hunting license or other required permits, to include Wildlife Management Area (WMA) permit, or Migratory Waterfowl Permit (formerly State Duck Stamp) on all lands in which hunting is allowed, including private lands & Wildlife Management Areas (WMAs) that are not otherwise closed to hunting. Many WMAs may be closed to waterfowl hunting or other types of hunting or have special restrictions. Refer to info beginning on pg. 94 for specific WMAs. All existing seasons, bag limits & methods of take still apply.

Free Hunting Days are offered by the State of South Carolina and do not waive any Federal requirements for a Federal Migratory Bird Hunting and Conservation Stamp (Federal Duck Stamp) to hunt migratory waterfowl.

# **Prohibited Acts** Shining

In all game zones, the use of artificial lights for the purpose of observing or harassing wildlife is unlawful, except that a property owner, lessee, or person with written permission from the property owner may use artificial lights to observe wildlife prior to 11:00 PM. This section does not prohibit an owner of real property

# **GENERAL RULES & REGULATIONS**

from using artificial lights for the purpose of protecting the property. This section does not prohibit the use of remote trail monitors or cameras from fixed locations on a property, nor does it prohibit a person or group, with written permission of the landowner or leaseholder of the property, from observing wildlife with the use of artificial lights who is engaged in research or documentary filming (50-11-708). This section does not prohibit a person from lawfully hunting coyotes, armadillos, and hogs at night as provided for by law (See page 71).

# Sunday Hunting

Hunting is prohibited on Sundays on all WMA lands. On private lands statewide, Sunday hunting for all game is legal.

# Selling Game Animals

It is unlawful to sell, except by special permit, any protected wildlife (50-1-290). Furbearing animals may be sold with a valid commercial fur harvest license. See page 69 for more information.

# **Trespass**

It shall be unlawful to enter upon the lands of another for the purpose of hunting, fishing, trapping or retrieval of dogs without the consent of the landowner or manager.

# **Hunting from Public Roads**

It is unlawful to hunt from a public road unless the hunter has permission to hunt the adjacent property. Hunting as used in this section includes possessing, carrying or having readily accessible a loaded centerfire rifle, or a shotgun loaded with shot size larger than number four. Loaded means a weapon within which any ammunition is contained. This does not include weapons contained in a closed compartment, closed vehicle trunk, or a vehicle traveling on a public road. A person convicted of unlawful road hunting forfeits hunting privileges for one year. See WMA Regulation 3.6 page 91 for restrictions on WMA lands.

# **Negligent Hunting**

It is unlawful to use a firearm or archery tackle in a criminally negligent manner while in preparation for, engaged in the act of, or returning from hunting. Criminal negligence is defined as the reckless disregard for the safety of others.

# Night

Night is defined as that period of time between one hour after official sunset of a day and one hour before official sunrise of the following day (50-11-710).

# Night Hunting

Night hunting is unlawful except that raccoons, opossums, foxes, mink, skunk, coyotes, armadillos and hogs may be hunted at night. Information related to hunting coyotes, armadillos and feral hogs during night is provided

# SHOOTING RANGES

The SCDNR operates multiple shooting ranges that are open for use during certain hours which are subject to change according to time of year, hunting seasons, etc. All SCDNR ranges are 100 yards or less. To confirm hours of operation, call the SCDNR Hunter Education office at 803-734-3995.

SCDNR Pickens County Range (Pickens Co.) From Easley, take SC Highway 8 approximately 4 miles towards Pickens. Turn left on Breazeale Road. Drive 1/2 mile beyond SC Dept. of Transportation Maintenance Shop and turn left on Porter Rd. Go approximately 1/2 mile and turn left at the red gate. The range is located at the end of the gravel road.

Hours: Tuesday - Saturday: 9 AM - 5 PM (EST). Closed Sunday and Monday. For more information, call 864-855-5747.

#### **SCDNR James O. Thomason Shooting** Range (Spartanburg Co.)

From Pauline, take SC Highway 215 approximately .5 mile east toward Glenn Springs. Turn left on Foster Mill Circle and drive 2.5 miles (paved road becomes gravel road). Range is on the left side of the road.

Hours: Tuesday - Saturday: 9 AM -5 PM (EST). Closed Sun. and Mon. For more information call 864-380-6276.

# **SCDNR Twin Ponds Range**

(Charleston Co.)

7492 Willow Hall Rd, Awendaw, SC 29429

Hours: Tuesday - Saturday: 9 AM - 5 PM (EST) Closed Sunday and Monday.

#### **SCDNR Wateree Range**

(Richland Co.)

14068 Garners Ferry Rd, Eastover, SC 29044

Hours: Tuesday-Saturday: 9AM-5PM (EST) Closed Sunday and Monday. Range offers shooting opportunities for rifle, pistol, skeet, trap, five-stand, and sporting clays. There is a charge of \$5 per 25 clay targets on shotgun ranges. For more information, call 803-240-7368.

#### SCDNR Belfast WMA Shooting Range (Laurens Co.)

6655 Highway 560, Kinards, SC 29355

Hours: Open Wednesday - Saturday. Daylight hours only, Sunday 2 PM - Dark Closed Monday and Tuesday.

# SCDNR Palachucola Range (Hampton Co.)

Wednesday-Saturday: 8:00am - dark and Sunday 1:00pm - dark except during deer and turkey hunts. Dates are posted at the range or call 803-625-3569 for more information.

#### **Manchester State Forest Shooting Range** (SC Forestry Commission, Sumter Co.)

\$5.00 per day or \$25.00 per year. Hearing protection required. For more information, call 803-494-8196.

Hours: Open Saturday 8:30 AM - 4:30 PM and Sunday 1:00 PM - 5:00 PM.

## US Forest Service Rifle Ranges

Cedar Creek Shooting Range (Oconee Co.) Year round. Fully accessible to disabled visitors. Three of five shooting tables are under a shelter. For more information, call 864-638-9568 or fax 864-638-2659. Hours: Open Thursday - Sunday

Candy Branch Shooting Range (Abbeville Co.) Year round, sunrise to sunset. Five firing lines with left or right benches including one accessible to disabled visitors. For more information call 803-637-5396 or fax 803-637-2273.

Beaverdam Shooting Range (Edgefield Co.) Year round, sunrise to sunset. Eight open firing lines with left or right benches. For more information call 803-637-5396 or fax 803-637-2273.

Fairforest Shooting Range (Union Co.), Leeds Shooting Range (Chester Co.), Philson Crossroads Shooting Range (Laurens Co.), Indian Creek Shooting Range (Newberry Co.) Year round, day use. All have six firing lanes, left and right benches are available, including one bench accessible to disabled visitors. For more information call 803-276-4810.

#### Boggy Head Rifle Range (Berkeley Co.)

Year round, daylight hours only. Shooting tables, including one fully-accessible to disabled visitors. For more information call Francis Marion Ranger District office at 843-336-2200.

For additional shooting ranges visit http://www.dnr.sc.gov/shooting/

on page 71 of this document under specific headings for these animals.

Raccoons, opossums, foxes, mink, and skunk may not be hunted with artificial lights except when treed or cornered with dogs. Devices that amplify light using some type of power source (including night vision and infrared devices) are considered artificial light. No buckshot or any shot larger than a No. 4, or any ammuni-

tion larger than .22 rimfire may be used. It is unlawful to use artificial lights at night, except vehicle headlights while traveling in a normal manner on a public road or highway, while in possession of or with immediate access to, both ammunition of a type prohibited for use at night and a firearm capable of firing the ammunition (50-11-710). Rabbit hunting at night without weapons is lawful on private land.

# **DEER RULES & REGULATIONS**

# **DEER TAG INFORMATION**

All harvested deer in South Carolina are required to be tagged at the point of kill. Tag must remain attached until the deer/carcass is quartered or received by a processor. For Additional Deer Tag Information visit www.eregulations.com/southcarolina/huntingandfishing/deer-tag-information/

Deer tags **ARE NOT** available over the counter at point of sales vendors (Walmart, Dick's Sporting Goods, etc.). They are available over the counter at SCDNR offices located in Charleston, Clemson, West Columbia at the State Farmer's Market, Florence, and York. Tags may be requested after July 1 by phone at 1-866-714-3611 or online at: <a href="https://www.dnr.sc.gov/purchase">www.dnr.sc.gov/purchase</a>. Tags will not be mailed until early August. Allow 7-10 days for tags to arrive in the mail for online and telephone orders.

Tags are valid for the entire deer season, however, hunters must maintain an active License/Big Game Permit to legally deer hunt. The statewide limit on antlered bucks using personal tags is 5 for residents and 4 for non-residents. In each case, 2 of these bucks must have at least 4 points on one antler or a 12-inch inside spread. Daily limit of 2 for antlered bucks or antlerless deer using personal tags for residents and non-residents.

#### Residents

When a resident purchases a Hunting License/Big Game Permit **OR** if they have an active Hunting License/Big Game Permit that will be valid when deer season begins they will automatically receive a free base set of deer tags prior to deer season or 7-10 days following the purchase of the Hunting License/Big Game Permit if deer season has begun.

Youth hunters and Lifetime and Senior/ Gratis/Disability Licensees must request the free base set of tags annually. (Note: Lifetime Licensees that now live out-of-state should call SCDNR Licensing directly at 803-734-3833.)

The base set of resident tags consist of the following:

- 3 Unrestricted Antlered Deer Tags
- 2 Individual Antlerless Deer Tags
   Based on feedback from hunters SCDNR
   worked with the legislature to eliminate the
   8 date specific antlerless tags and replace
   them with 2 antlerless tags that may be used
   on any day beginning Sept. 15 in Game
   Zones 2, 3, and 4 and Oct. 1 in Game Zone
   1 until the end of the deer season. This
   increases resident hunter's opportunity and
   flexibility to take antlerless deer from 8 days
   to 109 days.

#### Residents - optional deer tag purchases

Residents including youth hunters and Lifetime and Senior/Gratis/Disability Licensees may purchase 2 additional antler restriction buck tags for \$5 each. The restriction is the buck must have 4 points on one antler or a minimum 12-inch inside spread. There is no particular order in which the antlered buck tags must be used

As in the past, all residents may purchase up to 4 individual antierless tags for \$5 each. Tags are valid on any day beginning September 15 in

Game Zones 2, 3, 4 and October 1 in Game Zone 1 until the end of the deer hunting season.

Hunters who purchase 4 tags receive 2 free bonus tags valid on private land only in Game Zones 3 and 4 to help control deer damage to agriculture.

#### Non-Residents

Non-Resident adults receive no free tags with the purchase of their Hunting License/Big Game Permit and must also purchase deer tags in order to deer hunt

Non-Resident deer tags are as follows:

- . May purchase up to 4 antlered deer tags.
- · 2 Unrestricted Antlered Deer Tags
- 2 Antler Restriction Deer Tags
   4 points on one antler or a minimum 12-inch inside spread. Cost: \$50 for first antlered buck tag-\$20 for each additional (\$110 for all 4).
- After the purchase of an unrestricted buck tag, there is no particular order in which the buck tags must be purchased or used.

May purchase up to 4 Individual Antlerless Tags (\$10 each) as in the past.

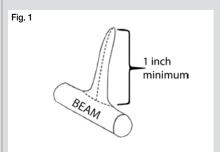
Hunters who purchase 4 tags receive 2 free bonus tags valid on private land only in Game Zones 3 and 4 to help control deer damage to agriculture.

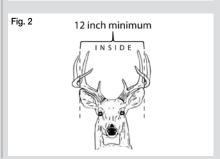
Non-resident youth receive base set of tags for free by request like resident youth. May then purchase one antler restriction buck tag (\$50) and up to 4 Individual Antlerless Tags (\$10 each).

#### Measurement Procedures & Standards for Antiered Deer

For the 2 Optional Antler Restriction Tags a deer must have a minimum of 4 points on one antler OR a minimum 12" inside antler spread.

- A point is defined as a projection that is at least one inch long. Points are measured starting at base where it arises from the top of the beam or another point. (Fig. 1)
- Inside antler spread is measured at a right angle (perpendicular) to the center line of the skull at its widest point between the main beams. (Fig. 2)





# **NEED DEER OR TURKEY TAGS IMMEDIATELY?**

If you have just purchased a Hunting License and Big Game Permit, or have just requested or purchased deer or turkey tags and want to hunt immediately, a temporary set of deer or turkey tags can be downloaded and printed by accessing the Customer Privileges Portal on the SCDNR website at https://www2.dnr.sc.gov/customerprivilegesportal. These self-printed

temporary tags are only valid until your permanent tags arrive in the mail. Any deer or turkey that is tagged with temporary tags must be reported to the Customer Privileges Portal on SCDNR website at <a href="https://www2.dnr.sc.gov/customerprivilegesportal">https://www2.dnr.sc.gov/customerprivilegesportal</a> by midnight of the day of harvest. You will need the tag identification number and county of kill as part of the reporting process.

# **DEER** RULES & REGULATIONS

# Deer

All deer must be tagged with a valid deer tag as prescribed by the department before the animal is moved from the point of kill. Tag must remain attached until the deer/carcass is quartered or received by a processor. Processors see page 59. (50-11-320).

Legal hunting time for deer is the time between one hour before official sunrise until one hour after official sunset (50-11-710).

In Game Zones 1 and 2 it is unlawful to pursue deer with dogs (50-11-310).

It is unlawful to hunt, shoot or in any way kill deer from a motorboat, raft or any other water conveyance, or to molest a deer while any part of the deer is in water (50-11-730).

Possessing any deer with the head detached while in transit from the point of kill is prohibited (50-11-400).

It is unlawful to hunt deer with a firearm within three hundred yards of a residence when less than ten feet above the ground without permission of the owner and occupant. The provisions of this section do not apply to a landowner hunting on his own land or a person taking deer pursuant to a department permit.

Archery, muzzleloaders, crossbows, and pneumatic weapons are allowed during gun hunts.

# **Antlered Deer**

An antlered deer is defined as a deer with antlers 2 inches or more above the hairline.

# **Antierless Deer**

An antlerless deer is defined as a deer with no antlers or a deer with less than two inches of antler visible above the hairline. Antlerless deer may not be possessed, hunted, shot or in any way killed except during special seasons or by special permit (50-11-410).

# Optional Antlerless Deer Harvest Programs

**Resident and Nonresident hunters** have the option of participating in the Individual Antlerless Deer Tag Program and the Deer Quota Program.

# Individual Antlerless Deer Tag Program

SC Resident deer hunters receive two (2) Individual Antlerless Tags free of charge as part of their base set of deer tags. Additionally all hunters may purchase up to 4 Individual Antlerless Tags (\$5 each for residents and \$10 each for nonresidents). The following Game Zone and WMA limitations include the 2 free resident base set tags combined with any additional Individual Antlerless Tags that are purchased:

In Game Zone 1 only three (3) Individual Antlerless Tags are valid on private or WMA land starting October 1. In Game Zones 2, 3, and 4 Individual Antlerless Tags are valid on private or WMA land starting September 15. No more than five (5) total Individual Antler-

less Tags may be used on private land in Game Zone 2 and on all WMAs combined in Game Zones 2, 3, and 4. All Individual Antlerless Tags may be used on private land in Game Zones 3 and 4. Individual Antlerless Tags are not valid on properties which are enrolled in the Deer Quota Program for antlerless deer. Tags do not alter the daily or seasonal bag limits for Game Zones or alter the type of weapon allowed. Tags may only be possessed or used by the person whose name appears on the tag.

Hunters who purchase 4 Individual Tags will receive 2 free bonus tags valid only on private land in Game Zone 3 & 4 to help control deer damage to agriculture.

Tags are available over the counter at SCD-NR offices in Clemson, Charleston, West Columbia (Farmer's Market), Florence, & York or by calling 1-866-714-3611 or at the following website: <a href="http://dnr.sc.gov/purchase.html">http://dnr.sc.gov/purchase.html</a> A handwritten application may be obtained on page 117, by calling SCDNR at 803-734-3886 or at <a href="http://dnr.sc.gov/regs/pdf/speciallicenseapp.pdf">http://dnr.sc.gov/regs/pdf/speciallicenseapp.pdf</a>

# Deer Quota Program (DQP)

Deer quotas are issued to qualifying land owners or lessees statewide who complete and submit an application along with a \$50 fee prior to July 1. This program is generally better suited for landowners or lessees with large acreages. Under the DQP, a quota of antlerless deer tags is issued to a particular tract of land based on criteria including; density





of the local deer population, condition of the local deer population, the size of the tract of land, presence of agriculture or agricultural damage, and the overall deer management objectives of the owner. Participants in the DQP also have the option of receiving a quota for antlered bucks. Buck quotas are based on the average number of acres per buck harvested as reported by program participants in the county in recent years.

Utilization of DQP antierless tags is subject to the following restrictions. In Game Zone 1 tags are valid beginning Oct. 1. In Game Zones 2, 3, and 4 tags are valid beginning Sept. 15. Tags issued for a particular tract of land can only be used on that tract and they must be used on all deer (antierless and/or antiered) for which a quota was issued. Tags do not alter the use of weapons during special weapons seasons. Statewide, Game Zone, and daily limits do not apply on properties enrolled in the DQP because the limit is on the property not the persons hunting the property. A harvest report must be completed by the applicant at the close of the season.

# **Deer Processors**

It is unlawful to keep any deer in cold storage or refrigerating plants unless the carcass is clearly marked with the hunter's name, address and hunting license number (50-11-1700). This does not apply to storage at a private residence or to deer on which a hunter's personal tag

remains attached to the hamstring because the tag identifies the hunter. Processors may not accept untagged deer; however they are not responsible for any missing information on a deer tag, e.g. notches, marking, etc. The deer tag may be removed by the processor once processing begins or the deer is quartered. Processors are encouraged to report tagging violations to SCDNR Law Enforcement. Deer processors should recognize that it is unlawful to sell deer meat to regain the processing fee for deer that have not been picked-up by the owner (50-11-1910). The best practice is to take a deposit for the processing service when deer are left at the facility. If meat is not picked-up by the owner, it can be given to another individual at no charge.

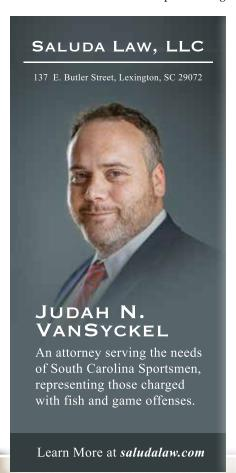
# **CWD Carcass Importation Regulations**

Chronic wasting disease (CWD) is a fatal neurological disease of cervids (deer family) that represents a significant risk to deer in North America. In order to protect against the spread of CWD into SC, the following regulations are in place - No person may import or possess a whole cervid carcass or carcass part from an infected state except the following may be imported: quarters or other portions of meat with no part of the spinal column or head attached; meat that has been boned out; hides with no heads attached; clean (no meat

or tissue attached) skulls or skull plates with antlers attached; antlers (detached from the skull plate); clean upper canine teeth, also called "buglers," "whistlers" or "ivories;" and finished taxidermy heads. Hunters traveling elsewhere should check with the wildlife agency in their destination state to determine its CWD status and to determine what restrictions the state may have on the movement of carcasses. CWD has been diagnosed in 26 states and 3 Canadian provinces. A current list of these locations can be viewed at http://www.dnr.sc.gov/wildlife/deer/chronicwasting.html. (Reg. 123-54).

# CWD Natural Cervid Urine Regulation

Commercial natural deer urine products are made of urine collected from deer in other states, many of which have diagnosed CWD. The CWD agent can be found in deer urine. Distributing this urine may contaminate the environment. For this reason no person shall possess or use any substance or material that contains or purports to contain any excretion collected from a cervid (deer) including urine, feces, blood, gland oil, or other body fluid for the purpose of taking, attracting, or scouting any wild animal in SC. This does not prohibit the use of synthetic products or substances collected by a hunter from deer legally harvested in SC. (Reg. 123-54).



# REAL TOOLS FOR REAL FOOD PLOTS

With more than 50 years experience, Kasco knows that serious sportsmen want serious food plots. Our line of No-Till Drills, Overseeders, and Broadcast Spreaders will ensure quality plots.





Rugged enough for the toughest terrain, with precision metering systems for the most accurate and simplest calibration on the market, Kasco's Seeding Equipment are the most versatile on the market.







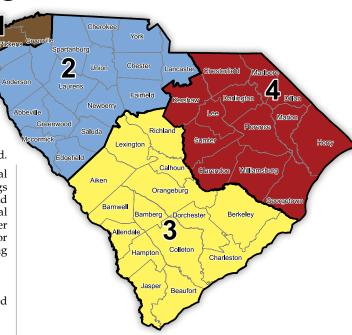
1-800-458-9129 www.kascomfg.com



# **DEER RULES & REGULATIONS**

# **Deer Seasons on Private Lands**

- All harvested deer must be tagged at the point of kill prior to being transported. Tag must remain attached until the deer/carcass is quartered or received by a processor. Processors see page 59.
- · Antlered deer statewide limit:
  - » Residents 2 per day, 5 total all seasons and methods combined.
  - » Nonresidents 2 per day, 4 total all seasons and methods combined.
- Antlerless deer limit 2 per day. Must be tagged with Individual Antlerless Deer Tag. Only three (3) Individual Antlerless Deer Tags may be used in Game Zone 1. Tags are valid in Game Zones 2, 3, and 4 beginning Sept. 15 and in Game Zone 1 beginning Oct. 1. Individual tags are not valid on properties enrolled for anterless deer in the Deer Quota Program. Individual tags do not alter the daily (2 per day) or seasonal limit or change the type of weapon that can be used during special weapons seasons.
- Limits listed include deer taken on private & WMA lands.
- Limits listed do not apply to quota deer taken on properties enrolled in the Deer Quota Program.
- · Sunday hunting allowed on private lands.
- Archery and crossbows allowed during all seasons.
- Crossbows are considered archery equipment.
- In Game Zones 1 and 2 it is unlawful to pursue deer with dogs.
- Baiting or hunting deer over bait is permitted on private lands statewide.



# Statewide Youth Day - Private Lands

Listed by Game Zone. For youth 17 years old and younger. Youth hunters who have not completed the hunter education program must be accompanied by an adult at least 21 years of age. No license or tag requirements for youth or adult. Adult may guide, however, only the youth may take or attempt to take.

# ANNUAL MEMBERSHIPS • CORPORATE RETREATS • WEDDINGS • FUNDRAISERS









# TROPHY HUNTING FOR DEER, DUCKS & FISHING











On-Site Deluxe Lodging, Skeet Range, Entertainment Center, Out Buildings & Much More!







We host corporate meetings/retreats, family vacations, and destination weddings. We also have two other lake front vacation homes available for rent!





Summerton, SC CALL FOR DETAILS! 803.460.9379

Clarendon.Club@outlook.com

# **Deer Seasons on Private Lands**

# **Game Zone 1**

(Private Lands)

**Antlered Deer Limit:** Statewide limits apply.

**Antlerless Limit:** 2 per day, 3 total all seasons and methods combined.

Primitive Weapons: Oct. 1-10 Gun Hunts: Oct. 11-Jan. 1 Youth Deer Hunt Days: September 26, Antlered deer only, limit 1. January 2, Either-sex, limit 2. Tags not required.

# **Game Zone 2** (Private Lands)

**Antlered Deer Limit:** Statewide limits apply.

Antlerless Limit: 2 per day, 5 total all seasons and methods combined.

Archery Only: Sept. 15-30 Primitive Weapons: Oct. 1-10 Gun Hunts: Oct. 11-Jan. 1 Youth Deer Hunt Days: September 12, Antlered deer only, limit 1. January 2, Either-sex, limit 2. Tags not required.



#### **TEAM DNR OUTDOOR FUN CHECKLIST**

- ☐ South Carolina Hunting License
- ☐ South Carolina Fishing License
- ☐ South Carolina Boater's Registration
- ☐ South Carolina Wildlife Subscription

Visit SCDNR's new licensing office at the State Farmers Market located at 326 Little Brooke Lane, West Columbia, SC 29172 for all your licensing needs.

Call 1-800-678-7227 or visit our website, *SCWildlife.com* to subscribe to *South Carolina Wildlife* magazine.

# **Game Zone 3** (Private Lands)

**Antlered Deer Limit:** Statewide limits apply.

Antlerless Limit: 2 per day. 8 total all seasons and methods combined.

**Archery & Gun Hunts:** Aug. 15-Jan. 1

Youth Deer Hunt Days: August 8, Antlered deer only, limit 1. January 2, Either-sex, limit 2. Tags not required.

# **Game Zone 4** (Private Lands)


**Antlered Deer Limit:** Statewide limits apply.

Antlerless limit: 2 per day. 8 total all seasons and methods combined.

Archery Only: Aug. 15-31 Gun Hunts: Sept. 1-Jan. 1

Youth Deer Hunt Days: August 8, Antlered deer only, limit 1. January 2, Either-sex, limit 2. Tags not required.





# **TURKEY REGULATIONS**

# YOU MUST REPORT YOUR TURKEY HARVEST

NEW All persons (including youth) harvesting a wild turkey are required to report their harvest by midnight of the day of harvest using SC Game Check. Harvest reporting is at no cost to the hunter.

There are three ways to complete the harvest reporting process. Hunters can either (a) log the harvest into the free SC Game Check reporting application on a smartphone; (b) enter the harvest via the SC Game Check website at www.dnr.sc.gov/scgamecheck, or (c) call the SC Game Check reporting phone line at 1-833-4SC-GAME (1-833-472-4263).

Turkey hunters will receive additional details and complete instructions on harvest reporting and SC Game Check with their 2021 turkey tags. Full details and instructions will also be available on the SCDNR website in early February 2021.

The SC Game Check smartphone app will allow you to report a harvested turkey with or without cell phone service. iPhone and Android users can download the free app on your mobile device through the Apple or Google Play Store. (App will be available for download beginning Feb. 1, 2021)







# Seasons & Limits

- Private lands Game Zone 1 and 2: April 1 -May 10
- Private lands Game Zone 3 and 4: March 22 April 30
- WMA lands statewide: April 1 April 30
  - » Some WMAs may be more restrictive, see page 64 for specified hunt dates.
- Limit statewide private and WMA lands:
  - » Residents: 3 gobblers per season, no more than one per day, no more than one (1) from April 1-10 on private land and WMAs in Game Zones 1 & 2. No more than one (1) from March 22-31 on private land in Game Zone 3 & 4.
- » Nonresidents: 2 gobblers per season, no more than one per day, no more than one (1) from April 1-10 on private land and WMAs in Game Zones 1 & 2. No more than one (1) from March 22-31 on private land in Game Zone 3 & 4.
- » Some WMAs may be more restrictive, see page 64 for specified limits

# **Statewide Youth Hunting** Weekend on Private Lands

For youths 17 years old and younger. Game Zones 1 and 2 March 27-28, Game Zones 3 and 4 March 20-21.

Youth hunters who have not completed the hunter education program must be accompanied by an adult at least 21 years of age. No license or tags required for youth or adult on these designated youth days. Adult may call or guide, however, only the youth may take or attempt to take. Limit one (1) gobbler total for the weekend which counts towards the season limit.

# General Turkey Hunting Laws and Regulations for Hunting on Private & WMA Lands

- Sunday hunting allowed on private lands (SC 50-11-555). No Sunday hunting allowed on WMA land (Reg. 123-51).
- Statewide limit of 3 gobblers for residents and 2 for nonresidents, no more than 1 per day (SC Code 50-11-580). Bearded hens are not legal.

- All hunters, including hunters younger than 16 or those who are calling or guiding must possess a valid set of turkey tags except on designated youth days. Except on designated youth days, all harvested turkeys must be tagged and validated as prescribed on the tag form before being moved from the point of kill. No person may possess more than one set of turkey tags (SC 50-11-544).
- Hunters who have used all their tags may call or guide for other hunters provided they possess their tag form.
- Legal weapons shotguns, muzzleloading shotguns, bows and crossbows. All other weapons or methods are prohibited including rifles, pistols, slugs, and buckshot (SC 50-11-500, Reg. 123-51).
- Turkeys may not be hunted with dogs, live decoys or electronic calls (SC 50-11-40, Reg. 123-51).
- Unlawful to shoot any turkey between 30 minutes after official sunset and 30 minutes before official sunrise. Unlawful to take or attempt to take a wild turkey from a vehicle on a public road. Unlawful to trap or snare a wild turkey. Unlawful to take wild turkey from a watercraft (SC 50-11-500).
- Unlawful to hunt or take a wild turkey by means of bait or on or over any baited area (SC 50-11-510). Bait means placing, depositing, exposing, distributing, or scattering of salt, corn, wheat, or other grain, or foodstuffs to constitute a lure or attrac-

# Make Hunting & Fishing **Dreams Come True!**

**Hunt of a Lifetime** is a nonprofit organization that grants hunting and fishing dreams to children, age 21 and under, who have been diagnosed with life threatening illnesses.



If you are interested in helping a child live their dream, please contact us for more information.

Toll Free 866.345.4455 HuntofaLifetime.org

tion for wild turkeys. An area remains a baited area for ten days following the complete removal of all bait. NOTE: The following activities can result in a baited area if done prior to or during turkey season: planting, discing or manipulating chufa to expose the tubers; mowing or manipulating standing grain crops where grain is scattered or exposed; top sowing of any grains; bait or feed intended for other species.

 On WMA lands the practice of fanning or reaping is prohibited. Fanning/reaping is defined as hunting or stalking wild turkeys while holding or using for hunter concealment any of the following items: a tail fan, a partial or full decoy with a tail fan, or a tail fan mounted to a firearm. Tail fans include those made of real or synthetic feathers or an image or likeness of a tail fan applied to any material (Reg. 123-51). This regulation does not apply on private land.




**Turkey Tags** 

TURKEY TAGS ARE NO LONGER FREE. In addition to the required hunting license and big game permit, all turkey hunters, including youth, are required to have turkey tags in possession while hunting except on the designated youth days. The fee for a SC resident is \$5 per set of three (3) tags and for a nonresident \$100 per set of two (2) tags. Youth under sixteen and Lifetime/Senior/Gratis/Disability licensees may receive a free set of tags by request annually. Tags may be purchased

on-line, by phone or at license vendors and will be mailed beginning in mid-February. Tags will also be available over the counter at SCDNR regional offices starting in late February. Fees associated with turkey tags are dedicated to turkey research, management, and enforcement. Prior to the fee on tags, there was no dedicated source of funding for SCDNR's Wild Turkey Program.

Need turkey tags now? See page 57 for how you can download and print a set of temporary tags if you recently requested your tags.



# **SPRING** TURKEY SEASONS ON WMAS

#### Savannah River Site Draw Hunts for **Persons with Disabilities**

Savannah River Site will hold a draw hunt for persons with disabilities in Apr. for hunt applications, contact NWTF's Wheelin' Sportmen's Coordinator, 800-843-6983 ext 7421.

#### **Wildlife Management Area Lottery Hunts**

Donnelley WMA, Santee Cooper WMA, Bonneau Ferry WMA, Belfast WMA, and Wateree River WMA (Adult hunts and Youth hunts). Turkey hunts available by public hunt drawing ONLY. To apply, visit our website at www.dnr.sc.gov/hunting/drawhunts. Online applications available in January.

#### Carolina Sandhills National Wildlife Refuge

Turkey hunts available by public hunt drawing only. Contact: Carolina Sandhills NWR, 23734 Highway 1, McBee, SC 29101 or call 843-335-602

# Quail · Pheasant · Deer · Boar

Moree's Sportsman's Preserve is the favorite of many who love guaranteed opportunity hunting for whitetail, hogs, quail, duck and pheasant in South Carolina.

Turkey ·Fishing ·Golf

In addition to the very best possible hunting environment and game Moree's offers a very attractive golf package at nearby Moree's Cheraw Country Club.



(843) 841-6031 after 6PM

## WILDLIFE MANAGEMENT AREAS OPEN TO TURKEY HUNTING APR. 1 - APRIL 30

AREAS OPEN	LIMIT
Aiken Gopher Tortoise HP WMA	2
Bluefield WMA (Adult/youth Only, ThursSat. only)	2
Cartwheel Bay HP WMA (ThursSat. only)	2
<sup>2</sup> Crackerneck WMA (Fri. & Sat. only)	2
<sup>5</sup> <b>Draper WMA</b> (ThursSat. only)	2
Edisto River WMA (ThursSat. only)	2
Fants Grove WMA	2
Forty-Acre Rock HP WMA	2
Francis Marion Hunt Unit (WMA Only)	2
<sup>5</sup> <b>Great Pee Dee River HP WMA</b> (ThursSat. only)	2
Hickory Top WMA	2
<sup>1</sup> Keowee WMA	2
Lewis Ocean Bay HP WMA (ThursSat. only)	2
<sup>5</sup> Liberty Hill WMA	2
<sup>3</sup> Little Pee Dee River Complex HP WMA (ThursSat. only)	2
Longleaf Pine HP WMA (ThursSat. only)	2
Manchester State Forest WMA (ThursSat. only)	2
<sup>5</sup> Marsh WMA (ThursSat. only)	2

AREAS OPEN	LIMIT
McBee WMA (ThursSat. only)	2
McCalla WMA	2
Moultrie Hunt Unit (ThursSat only), Greenfield, Hall, North Dike, Porcher WMAs	2
<sup>4</sup> Oak Lea WMA (ThursSat. only)	2
<sup>5</sup> Pee Dee Station Site WMA (ThursSat. only)	2
Sand Hills State Forest WMA	2
Santee Dam WMA	2
Tillman Sand Ridge HP WMA (ThursSat. only)	2
Victoria Bluff HP WMA (ThursSat. only)	2
Waccamaw River HP WMA (ThursSat. only)	2
⁴Webb-Palachucola-Hamilton Ridge WMAs	2
Wee Tee State Forest WMA (ThursSat. only)	2
<sup>5</sup> <b>Woodbury WMA</b> (ThursSat. only)	2
<sup>5</sup> <b>Worth Mountain WMA</b> (ThursSat. only)	2
Game Zones 1, 2, 3, & 4 "regular" WMAs including  US Forest Service Land	
Residents	3
Nonvocidente	0

#### Statewide Youth Hunt Day on Wildlife Management Areas

March 27, 2021 for all areas listed above, except Keowee WMA. Limit one (1) gobbler total which counts towards the season limit.

1 Keowee WMA - Shotguns only -- north of Highway 123 and west of the Keowee Arm of Lake Hartwell and west of Highway 291. Archery Only on other sections.

Nonresidents

- 2 Crackerneck WMA Main gate opens at 4:30 AM and closes at 1:00 pm. All hunters must check in and out at main gate.
- 3 Little Pee Dee River Complex includes Tilghman, Dargan (including Upper Gunters Is. and Huggins tracts), Little Pee Dee River and Ward Heritage Preserves in portions of Horry and Marion counties.
- 4 On Webb, Palachucola, Hamilton Ridge and Oak Lea WMAs, all turkey hunters must pick up and return data cards daily to kiosk and display hang tags on vehicles. Harvested turkeys must be checked in at the self-check kiosk located adjacent to the check stations at the respective properties.
- 5 On Pee Dee Station site WMA, Great Pee Dee River WMA, Woodbury WMA, Liberty Hill WMA, Worth Mountain, Draper WMA and Marsh WMA all hunters must sign in and sign out.
- 6 Delta South WMA is closed except for special hunts.

# PINE SEEDLINGS with NUTRA GUARD

available exclusively from





# GET YOUR SEEDLINGS OFF TO A FAST START.

Insist on NUTRA GUARD Pine Seedlings from Meeks' Farms and Nursery, Inc.



Meeks' Farms & Nursery, Inc., Kite, GA Sales 877.809.1737

# **REGIONAL SALES:**

Pensacola, FL 850.572.3932

Holly Ridge, NC 910.512.1743

Swainsboro, GA 478.455.0808

# **ALLIGATOR & BEAR REGULATIONS**

# Alligators

It is unlawful to feed or entice an American alligator with food (50-11-750), or possess any live alligator without a permit (50-15-40).

# Public Alligator Lottery Hunts

Hunters are selected by a preference-based computer drawing and may apply online beginning May 1 of each year. A \$10 nonrefundable application fee is required to participate in the drawing and applicants must be at least 16 years old in order to apply. If selected, the permit/tag fee is \$100, and if not selected, the applicant will be awarded one preference point for future alligator lottery hunts. All selected hunters are required to possess a SC Hunting License in addition to the \$100 permit/tag fee. Any nonresident al-

ligator hunter chosen must pay an additional \$200 Nonresident Alligator Hunting Fee along with the permit/tag fee, and must possess a SC Nonresident Hunting License.

Anyone may assist a permitted hunter during the hunt, but all assistants must possess a hunting license unless they are under the age of 16. In addition, ALL nonresident alligator hunting assistants (16 years of age or older) must pay the \$200 Nonresident Alligator Hunting Fee and possess a SC Nonresident Hunting License, available from any license sales vendor. The deadline for applying for each year's Public Alligator Hunting Season is June 15th at 5:00pm.

The application link and other details may be found on the SCDNR website. For information regarding the Alligator Program, and licensing requirements for taking, possessing, and sale of alligators or their products, call 843-546-6062 or 803-734-3886 (the Nonresident Alligator Hunting fee for nonresident alligator hunters and nonresident assistants may be paid at any license vendor location, online at www.dnr.sc.gov, or by phone at 1-866-714-3611).

# Bear

It is unlawful to buy, sell, barter or exchange a bear or bear part or attempt to buy, sell, barter or exchange a bear or bear part. Transportation of a freshly killed bear or bear part is unlawful except during the bear season. Any person violating these offenses must be fined not more than \$2,500 or imprisoned for not more than 2 years, or both, and hunting and fishing privileges must be suspended for 3 years. It is unlawful to feed bears or to hunt bears by the aid of bait (50-11-430, 50-11-440, 50-1-130, 50-1-125).

# Bear Tags

For the privilege of hunting bear, in addition to the required hunting license and big game permit, a hunter must obtain a bear tag issued in his/her name at a cost of \$25 for residents and \$100 for nonresidents. Youth under the age of 16 are required to obtain a youth bear tag from the department at no cost. Bear tags are available over the counter at SCDNR offices in Charleston, Clemson, Florence, York and at SCDNR at the Market (West Columbia). Tags can be ordered by telephone a 1-866-714-3611 or online at: http://dnr.sc.gov/purchase.html.

A handwritten application can be obtained on page 117 of this publication or at http://dnr. sc.gov/regs/pdf/speciallicenseapp.pdf.

The possession and use of bear tags is limited to the individual to whom it was issued. Tags must be attached to the bear before being moved from the point of kill.

# Bear Seasons on Private Lands

#### Game Zone 1

- Tag required to hunt bear (see Bear on page 95)
- Harvested bear must be reported by midnight on day of harvest to Clemson SCDNR at 864-986-6249 or 1-844-SC1-BEAR (1-844-721-2327) or www.dnr.sc.gov/ scgamecheck.

#### Still Hunt (No Dogs): Oct. 17-23

Limit: 1 bear; no sow with cubs, no bears 100 lbs. or less.

## Party Dog Hunts: Oct. 24-30

- Statewide Limit: 5 bears per party; no sow with cubs, no bears 100 lbs. or less.
- All parties (maximum party size of 25) must register by application due Sept. 1. For application write SCDNR, 311 Natural

Resources Dr., Clemson, SC 29631 or download @ www.dnr.sc.gov/bearhunting. Groups hunting together are considered 1 party.

# Game Zone 2

(Private land only in Spartanburg and portions of Greenville, Oconee, and Pickens counties south of Game Zone 1)

- Quota 20 bears all counties combined.
- If bear quota is met prior to Oct. 30, season will close 24 hours following season closure notice. Hunters are responsible for monitoring season status.
- Harvested bears must be reported by midnight on day of harvest.
- To report harvested bears or to check season status contact: 1-844-SC1-BEAR (1-844-721-2327) or www.dnr.sc.gov/scgamecheck.
- Still Hunts (No Dogs): Oct. 17-30
- Statewide Limit: 1 bear; no sow with cubs, no bears 100 lbs. or less.

#### Game Zone 4

(Georgetown, Horry, Marion, and Williamsburg counties only)

- Quota 30 bears all counties combined.
- If bear quota is met prior to Oct. 30, season will close 24 hours following season closure notice. Hunters are responsible for monitoring season status.
- Harvested bears must be reported by midnight on day of harvest.
- To report harvested bears or to check season status contact: 1-844-SC1-BEAR (1-844-721-2327) or www.dnr.sc.gov/scgamecheck.

# Still Hunts (No Dogs): Oct. 17-30

Statewide Limit: 1 bear; no sow with cubs, no bears 100 lbs. or less.



# **SMALL GAME REGULATIONS**



# **Small Game**

Small game includes the following species: quail, squirrel, rabbit, raccoon, opossum, fox, beaver, bobcat, mink, muskrat, otter, skunk, grouse and weasel. See small game seasons chart on page 68.

## Rabbit Boxes

It is unlawful for any person to trap rabbits, except that a landlord or tenant may use not more than five rabbit boxes on lands on which he has exclusive control during the gun season for rabbits. A hunting license is required to use rabbit boxes. Rabbit boxes are not permitted on WMA lands (50-11-160).

# **Running Seasons**

# (No gun season)

During any period when rabbits, raccoons, opossums, squirrels or fox may be hunted without firearms, it is illegal to hunt such game when carrying on one's person any firearm.

# Bird Dog Training

Bird dogs may be trained year-round on private land. Trainers must have a valid hunting license and may only use firearms with blank ammunition during the closed season for quail. A Bird Dog Trainer's License is available to persons engaged in the business of training bird dogs in return for money, goods

or services. This license allows a trainer and two assistants to take pen-raised quail, chukars and pheasant during the closed season while training dogs. Applicants must provide documentation of land areas to be used for training. For information, or to obtain a license, contact: SCDNR Small Game Project at P.O. Box 167, Columbia, SC 29202 or call 803-734-3609.

#### Field Trials

It is unlawful to conduct or participate in any field trial unless a permit for such trial has been obtained from the SCDNR. Requests for field trial permits must be submitted to SCDNR at least 14 days prior to the proposed trial date. Requests shall include payment of \$5 per trial and the time and location of the proposed trial. A charter or document indicating that the trial is sanctioned by a nationally recognized field trial organization must accompany all requests for field trial permits.

For information, or to obtain a permit, contact SCDNR Wildlife Permitting Office at P.O. Box 167, Columbia, SC 29202 or call 803-734-3887.



# HUNTING-

# **SMALL GAME REGULATIONS**

# ALL GAME ZONES

# **SMALL GAME SEASONS** — Check individual WMAs for additional restrictions.

SPECIES	GAME ZONE	PRIVATE LAND SEASONS	WMA SEASONS	LIMIT
Mourning Doves	All Game Zones	Sept. 5-7 (afternoons only) Sept. 8-Oct. 11, Nov. 14-28, Dec. 25-Jan.31	See Public Dove Field List pg. 82-85.	15 per day
Crow	All Game Zones	Nov. 1-Mar. 1	Nov. 2-Mar. 1	No Limit
Quail	All Game Zones	Mar. 2-Nov. 22, 2020 (dogs only) Nov. 23-Mar. 1 (guns & dogs) Mar. 2-Nov. 21, 2021 (dogs only)	Sept. 1-15 (dogs only) Nov. 23-Mar. 1 (guns & dogs)	12 per day
Rabbit	All Game Zones	Mar. 2-Nov. 25, 2020 (dogs only) Nov. 26-Mar. 1 (guns & dogs) Mar. 2-Nov. 24, 2021 (dogs only)	Sept. 1-15 (dogs only) Nov. 26-Mar. 1 (guns & dogs)	5 per day
Squirrel-gray & fox	All Game Zones	Mar. 2-Sept. 30, 2020 (dogs only) Oct. 1-Mar. 1 (guns & dogs) Mar. 2-Sept. 30, 2021 (dogs only)	Sept. 1-15 (dogs only) Oct. 1-Mar. 1 (guns & dogs)	10 per day
Fox	All Game Zones	Mar. 2-Nov. 25, 2020 (dogs only) Nov. 26-Mar. 1 (guns & dogs) Mar. 2-Nov. 24, 2021 (dogs only)	Sept. 1-Nov. 25 (dogs only, night only) Nov. 26-Mar. 1 (guns & dogs, night only)	No Limit
Beaver	All Game Zones	Year-round	Oct. 1-Mar. 1	No Limit
Other Furbearers (Bobcat, Otter, Mink, Muskrat, Skunk, Weasel)	All Game Zones	Nov. 26-Mar. 1	Nov. 26-Mar. 1	No Limit
Grouse	Game Zone 1 only	Nov. 26-Mar. 1	Nov. 26-Mar. 1	3 per day
Raccoon & Opossum	All Game Zones	Mar. 16-Sept. 14, 2020 (dogs only) Sept. 15-Mar. 15 (guns & dogs) Mar. 16-Sept. 14, 2021 (dogs only)	Sept. 1-14 (dogs only, night only) Sept. 15-Mar. 1 (guns & dogs, night only)	3 per party, per day No limit for opossum

# STATEWIDE

# **YOUTH DAYS ON PRIVATE LAND**

SPECIES	GAME ZONE	DATE	LIMIT
Raccoon	All Game Zones	Sept. 12, 2020	3 per party per day
Squirrel	All Game Zones	Sept. 26, 2020	10 per day
Quail	All Game Zones	Nov. 21, 2020	12 per day
Rabbit	All Game Zones	Mar. 6, 2021	5 per day

# **TRAPPING & COMMERCIAL FUR HARVESTING**



# Legislative Changes for the 2020-2021 Season

There were no legislative or regulation changes for this season.

# Furbearers Which May Be Commercially Harvested

The following species are legally classified as furbearers and may be taken by hunting or trapping during the open season: beaver, bobcat, coyote, gray fox, red fox, mink, muskrat, opossum, otter, raccoon, spotted skunk, striped skunk, and weasel. The pelts of these animals may be sold with a valid commercial fur harvest license. (50-11-110, 50-11-1080, 50-11-2400)

License: (\$25 resident, \$200 nonresidents)

# A Commercial Fur Harvest License is required for:

- anyone who traps, or attempts to trap furbearing animals, whether commercially or recreationally, or
- anyone that takes furbearing animals by any means, for sale, trade, exchange or barter, or
- anyone who possesses more than 5 furbearing animals or raw or green pelts (this provision does not apply to a licensed fur buyer or fur processor).

All licensed commercial fur harvesters must also possess a valid South Carolina hunting license, regardless of age\*. These licenses shall be carried while involved in fur taking activities. A youth (under 16) is not required to be licensed in order to assist a licensed fur harvester, so long as the youth is in the presence of the licensed fur harvester and the youth does not sell, trade, exchange, or barter any furbearing animals taken under the authority of the licensed fur harvester.

Anyone who purchases any whole furbearing animal, raw or green furs, pelts or hides is required to have a Fur Buyer's License (\$100.00 for residents, \$200 for nonresidents).

Exemptions from Fur Buyer's License: (1) a person who acquires not more than five furs, pelts, hides, or whole animals for his own personal use during one season and not for barter, exchange, or sale; (2) a

person licensed as a fur processor (\$200); (3) a taxidermist who possesses a fur, pelt, hide, or whole furbearing animal legally owned by another person which he is holding temporarily solely for the purposes of processing; (4) a person acquiring furbearing animal carcasses without hides; (5) an owner or enclosure operator of a permitted fox and coyote hunting enclosure who purchases live foxes or coyotes for release into the enclosure. (50-9-450, 50-11-2470, 50-11-2480)

# Verification of Lawful Presence in the U.S.

All Commercial Furharvest License applicants must complete an affidavit entitled "Verification of Lawful Presence in the United States" before any trapping license can be issued. This form is required only once for US Citizens, and annually for all others, and must be notarized and sent in with any required documentation along with your license application.(8-29-10)

# Legal Traps

In South Carolina, a trap is broadly defined as: "any device, other than a weapon, designed or constructed for taking animals."

The following traps are legal to use for trapping statewide:

- Foothold traps with an inside jaw spread of 5 ¾" or smaller on land and 7 ¼" or smaller for water sets. Inside jaw spread is measured at the widest point perpendicular to the pivot points (jaw hinges) when the trap is in the set position (Figure 1).
- Enclosed foothold traps such as "Egg", "Duffer", "Coon-cuff", and similarly designed dog-proof style traps designed for raccoons.
- Body gripping traps of the Conibear® type in water or slide sets only. No bait is allowed to be used with body-gripping traps.
- Cable restraints (snares) may be used in water sets only.
- Live traps. Live traps may also be used to catch feral animals at any time without a license or permit from the Department.
- Small snap, box and other commonly used traps to catch commensal rodents or snakes in homes and businesses may be used at any time by property owners, occupants, or their designees to catch snakes, rats and mice.

Unless otherwise specified in Title 50 of the SC Code, all other traps and trap uses, including deadfalls or other improvised traps, are unlawful, regardless of the intended species. All traps must bear the owner's name and address, or the owner's DNR-issued Customer ID number either directly thereon or by an attached tag (Figure 2). (50-11-2400, 50-11-2460)

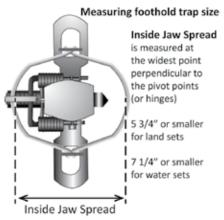


Figure 1. How to measure foothold trap size

JOHN DOE

123 MAIN ST

COLUMBIA, SC 29201

0000123

Figure 2. Examples of trap identification tags

# Seasons

(Trapping & Hunting)

**Trapping:** It is lawful to trap furbearing animals from December 1 of each year to March 1 of the following year with a valid Commercial Fur Harvester's License.

Hunting: Furbearer hunting seasons vary by game zone and are printed in the annual SCDNR Rules and Regulations brochure. Coyotes and beaver may be hunted during daylight hours year 'round on private lands by licensed hunters. Coyotes may be hunted with or without bait

Night Hunting: Raccoons, opossums, foxes, mink, and skunk may be hunted at night during the open hunting season for those species; however, they may not be hunted with artificial lights except when treed or cornered with dogs and no buckshot or any shot larger than #4, or any rifle ammunition larger than a twenty-two rimfire may be used. Devices that amplify light using any type of power source including any having an electronic

\*A youth under 16 years of age must purchase a hunting license in order to purchase a Commercial Fur Harvest License unless the youth has completed an approved Trapper Education Course.

# **TRAPPING & COMMERCIAL FUR HARVESTING**

screen other or similar digital viewfinder, are considered artificial light (including night vision or infrared/thermal imaging equipment). This does not include traditional illuminated scope reticles or dots. (50-11-120, 50-11-710, 50-11-1080, 50-11-2540)

A hunting license is required to hunt coyotes at night. In addition, the landowner must register their property with DNR for night hunting. Coyotes may not be hunted at night on any unregistered property, except with a DNR-issued depredation permit. On registered properties, coyotes may be hunted at night with artificial lights and nightvision devices using any legal firearm, bow, or crossbow. Registered properties may also hunt armadillos and feral hogs at night using the same weapons and devices. It is unlawful to hunt coyotes (or armadillos or feral hogs) at night within 300 yards of a residence without the permission of the occupant. This yardage restriction does not apply to the landowner hunting their own property, or under the authority of a DNR-issued depredation permit. It is unlawful to shoot or attempt to shoot a coyote (or armadillo or feral hog), at night, from, on, or across any public paved road. Property registration to the DNR is required once annually as prescribed by DNR for each property. A brief, annual report of each registered property's night hunting activities is required to re-register a property the following year. Persons convicted of certain night hunting violations during the previous five years are ineligible to hunt coyotes at night. (50-11-1080, 50-11-700 et seq.)

# **Electronic Calls**

It is illegal to hunt, catch, take, kill or attempt to hunt, catch, take or kill any game bird or game animal with the aid of electronic calls. Except for coyotes, all furbearing animals are also classified as small game and cannot be taken with electronic calls. However, it is legal to use electronic calls during the day or night for hunting coyotes on private lands and during the day on WMA lands where hunting for coyotes is allowed. (50-11-40)

# **Depredation Permits**

Depredation permits may be issued at any time of the year by the SCDNR for the taking of furbearing animals that are destroying or damaging private or public property, wildlife habitat, game species, timber, crops, or other agriculture so as to be a nuisance, or for scientific, research, or for wildlife management purposes. There is no cost for this permit. Animals captured under a depredation permit may not be relocated, sold, traded, exchanged, or bartered.

A depredation permit or license is not required by the property owner, or his or her designee, when capturing furbearing animals or squirrels within one-hundred yards of the owner's home when the animals are causing

damage to the owner's property. Animals captured under this exemption may not be relocated and must be released on site or destroyed. (50-11-2570)

# **Trapper's Responsibility**

A person may trap on lands that he owns, or on lands owned by others, provided the trapper has written permission from the landowner. The written permission must be in the trapper's possession at all times while engaged in trapping activities.

There is no trapping allowed on any Wildlife Management Area or Heritage Preserve lands.

All traps must be checked at least once daily from two hours before official sunrise to two hours after official sunset. Body gripping traps used in water sets and other traps used in submersion sets must be checked once every 48 hours. No one, except the owner of the trap, may remove any legally trapped animal from the trap; however, a licensed trapper may tend another's traps with written permission of the trap's owner or agent.

Though no longer required, any person shipping or transporting raw furs, pelts, hides or whole animals out of South Carolina can obtain a shipping certificate from the SCDNR if the receiving state or entity requires one, and/or the fur harvest licensee requests this certificate. A conservation officer must be notified at least 48 hours prior to the need of a shipping certificate in order to inspect the package and issue the certificate. A list of SCDNR Law Enforcement offices can be found on pages 95-104. (50-11-2430, 50-11-2440, 50-11-2445, 50-11-2500)

# Special Tagging Requirement for Bobcat and Otter

Any person required to have a commercial fur license who takes any bobcat or otter must tag the fur, pelt, hide, or whole animal before it is sold, shipped, transferred to any person or business, or transported out of the state, if required by the Federal Government in order to comply with the Convention on International Trade in Endangered Species (CITES).

A commercial fur licensee must apply to SCDNR before CITES tags can be issued. There is no fee for each individual tag, but the SCDNR must charge a processing fee of \$3.00 for each order. No more than 10 tags may be ordered at any one time. Bobcat and Otter tags may only be ordered from Nov. 1st - April 30th.

The tags must be securely attached and may not be removed until the time of processing. CITES tags are nontransferable and may not be altered in any manner. The SCDNR may limit the number of tags issued for each species and the area in which they may be used. Furbearing animals to be sold as live animals are not required to be tagged. (50-11-2510)

# Fur Harvest Reporting Requirement

All commercial fur harvest licensees shall submit an annual report of their harvest to the SCDNR by April 15th of each year, using forms provided by the SCDNR. In addition, a trapper shall maintain an accurate daily record of all live fox and coyote sales or transfers on forms provided by the SCDNR. These live fox and coyote transaction forms must be retained by the trapper and made available for reasonable inquiry by SCDNR employees.

Any trapper who sells or transfers live foxes or coyotes to permitted fox and coyote hunting enclosures must submit all daily records of these transactions by April 15th of each year on the forms provided by the SCDNR.

Failure to report by date due, upon 2nd offense, shall render the violator ineligible for a commercial fur harvest license the following year, in addition to fines for each offense. (50-11-2450, 50-11-2620, 50-11-2630, 50-11-2650)

# Fur Buyers Reporting Requirement

Fur buyers shall keep a daily register of furs purchased on forms provided by the SCDNR. No later than the 10th day of each month the fur buyer shall furnish the SCDNR all daily register sheets from the previous month.

Failure to report will result in the loss of buying privileges for one year in addition to the prescribed penalties. (50-11-2490, 50-11-2560).

# **Importation of Wildlife**

It is unlawful to bring, import, or cause to have imported a live coyote or fox into the state. It is also unlawful to release a coyote or fox into the state, except as authorized.

It is unlawful to import any other furbearers into this state without a permit first being issued by the SCDNR. However, any requests for permits to import furbearing animals as pets will routinely be denied. (50-11-1765, 50-11-2605, 50-11-2640, 50-16-20)

# Possession and/or Sale of Live Foxes or Coyotes

Live foxes or coyotes may only be sold or transferred to the listed owner or operator of a permitted fox and coyote hunting enclosure by the licensed trapper who took the animal.

A licensed trapper may only possess a live fox or coyote during the commercial fur harvest trapping season (Dec. 1- Mar.1) and for 30 days after (Mar. 2-April 1). After this time, it is unlawful for anyone, except a currently permitted fox and coyote enclosure, to possess a live fox or coyote without a permit issued by the SCDNR. (50-11-2605, 50-11-2630)

To obtain an application for a Commercial Fur Harvest License, contact the SCDNR licensing office at: 803-734-3833

## FERAL HOG, COYOTE & ARMADILLO REGULATIONS

## Feral Hogs

Feral or wild hogs occur in the wild in every county of the state. They compete directly with native wildlife species, damage plants, agricultural crops, and threaten public and livestock health. It is illegal to remove a hog from the wild alive unless it is taken pursuant to a permit issued by the SCDNR at a cost of \$50 (50-16-25). All hogs taken pursuant to a permit must be tagged in each ear with tags provided by the Department and may only be released onto the same tract of land or into a permitted hog hunting enclosure within the county where the hogs were captured. Hogs taken under permit within a county cannot be transported into or through another county.

Feral hogs may be trapped year-round on private lands without a license or permit. Cable restraints (snares) are not a legal trap for use on land, so hog traps utilizing any kind of snare are illegal (50-11-2460). Traps used to capture hogs must allow deer or bear a means to escape. All trapping laws regarding trap identification, permission to trap, and trap check requirements apply (see pages 69-70).

#### Swine brucellosis

Swine brucellosis is caused by a bacteria and is primarily a reproductive tract disease in wild pigs that can be transmitted to humans. Infections are manifested by flu-like symptoms including fever, headaches, muscle and joint soreness and weakness. The fatality rate in humans is very low, but the disease often is prolonged and debilitating. Humans have contracted swine brucellosis from handling and dressing wild swine. This disease is present in many wild hog populations in SC. Persons dressing wild swine should take the following precautions: 1) use disposable rubber gloves and protective eyeglasses while dressing the carcass, 2) minimize handling of the reproductive tracts of both sexes, 3) dispose of waste parts by burying or burning, 4) clean up with hot water and soap after processing, and 5) cook meat thoroughly to 160° F prior to eating.

## Hunting Feral Hog, Coyotes, & Armadillos

A hunting license is required, however there is no closed season on hunting feral hogs, coyotes, and armadillos on private land statewide during daylight hours. The use of bait and electronic calls is legal on private lands statewide.

Feral hogs, coyotes and armadillos may be hunted at night on a registered property on which a person has a lawful right to hunt, using any legal firearm, bow and arrow, or crossbow. This includes the use of bait, electronic calls, artificial lights, and night vision devices. A property may be registered online on the SCDNR website (www. dnr.sc.gov/nighthunt), and must be registered annually. It is unlawful to hunt feral hog, coyotes, and armadillos at night on property not registered with SCDNR. Persons convicted of night hunting for deer, bear, or turkey during the previous five years are ineligible to hunt feral hogs, coyotes, or armadillos at night.

No feral hog, coyote, or armadillo hunting with firearms is allowed at night within 300 yards of a residence without the permission of the occupant; however, this does not apply to a landowner hunting his own land, or hunting under the authority of a SCDNR depredation permit. No shooting or attempting to shoot from, on, or across any public paved road.

In order to assess the night hunting program, the person registering the property must report to the department the number of feral hogs, coyotes, and armadillos taken under the provisions of this section within thirty days following the end of the twelve month registration period, or prior to registering the property again. Properties for which reports have not been submitted will not be registered again until such time that reports are submitted (50-11-715).

Feral hog, coyotes, and armadillos cannot be hunted at night on WMA lands, but can be hunted during the day on WMAs where feral hog, coyote, and/or armadillo hunting is allowed. On WMA lands, weapons used to hunt feral hog, coyotes, and armadillos are limited

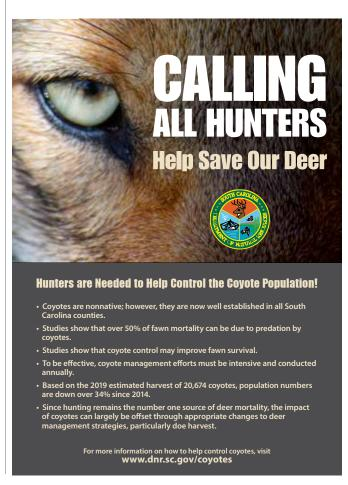
to the weapon(s) that are allowed for the current open season on the WMA unless otherwise specified — see WMA seasons listing in the Game Zones sections beginning on page 95, and see WMA feral hog hunting on page 105. The use of electronic calls for feral hog and coyote hunting is permitted statewide on WMA lands.

Dog hunting for feral hogs and coyotes is allowed year-round on private lands statewide. Deer may not be hunted with dogs on any lands in Game Zones 1 & 2. On WMA lands in Game Zones 1 & 2, feral hogs and coyotes may not be hunted with dogs during still gun and muzzleloader hunts for deer or bear. Dogs can be used to hunt and bay hogs at night on private lands as long as the hunter(s) complies with the property registration requirement. Dogs can be used on WMA lands to hunt feral hogs only during special hunts with dogs – see WMA feral hog hunting on page 105.

The possession or transport of live coyotes is allowed only by licensed trappers during the trapping season and thirty days after the close of the trapping season, or by special permit from the SCDNR. Importation of coyotes into the state is a violation of both State and Federal law.

### Coyote Harvest Incentive Program

The Coyote Harvest Incentive Program was established with a 2016 Legislative budget proviso, directing SCDNR to tag and release four coyotes per game zone (16 total). Anyone taking one of the SCDNR-tagged coyote will be rewarded with a free lifetime hunting license. The person reporting the tagged coyote has the option to designate anyone for the lifetime license such as a child, relative, or friend. This program has continued each year since 2016. At the time of this printing, 64 SCDNR-tagged coyotes have been released with approximately half still remaining.



## GENERAL MIGRATORY BIRD REGULATIONS

## MIGRATORY RIPD SEASONS

DIND 3L	ASONS
SPECIES	DATES
Mourning Doves	September 5, 2020 - October 11, 2020 November 14, 2020 - November 28, 2020 December 25, 2020 - January 31, 2021
Early Teal (Blue & Green Winged)	September 11, 2020 - September 26, 2020
Ducks (Including Sea Ducks), American Coots (There is no Open Season on Harlequin Ducks)	November 21, 2020 - November 28, 2020 December 12, 2020 - January 31, 2021
Canada Geese See Page 73 for Restrictions.	September 1, 2020 - September 30, 2020 November 21, 2020 - November 28, 2020 December 12, 2020 - January 31, 2021 February 14, 2021 - March 1, 2021
White-fronted Geese & Snow Geese	November 21, 2020 - November 28, 2020 December 12, 2020 - January 31, 2021 February 14, 2021 - March 1, 2021
Marsh Hens/Rails, Common Moorhens & Purple Gallinules	September 15, 2020 - September 20, 2020 October 1, 2020 - December 3, 2020
Common Snipe	November 14, 2020 - February 28, 2021
Woodcock	December 18, 2020 - January 31, 2021
Brant	December 13, 2020 - January 31, 2021
Swans	No Open Season
Scaup (Greater & Lesser)	2/day November 21, 2020 - November 28, 2020 December 12, 2020 - December 23, 2020 1/day December 24, 2020 - January 31, 2021

# BIRD SHOOTING HOURS

SPECIES	SHOOTING HOURS
Mourning Dove (September 5, 2020 - September 7, 2020)	12 Noon until Sunset
Mourning Dove (Remainder of Season)	½ Hour before Sunrise until Sunset
Early Teal	Sunrise until Sunset
Ducks, Geese, American Coots, Mergansers, Marsh Hens, Snipe, Woodcock & Brant	½ Hour before Sunrise until Sunset

# BIRD DAILY BAG LIMITS

BIRD DAILY	BAG LIVITS			
SPECIES	DAILY LIMITS			
Mourning Doves	15 Total			
Early Teal (Blue & Green-winged)	6 Total			
Ducks	6 Total including those species not named below.  Including no more than 4 each of the following:  Eiders,  Scoters,  Long-tailed ducks.  Including no more than 3 each of the following:  Wood Ducks.  Including no more than 2 each of the following:  Mallards (no more than 1 hen),  Redheads,  Scaup (2/day, 11/21-28, 12/12-23); (1/day, 12/24 - 1/31),  Canvasback.  Including no more than 1 each of the following:  Pintails,  Fulvous whistling duck,  Black-bellied whistling duck.  For Black Ducks or Mottled Ducks, see note below.			
Canada Geese (September 1—September 30)	15 Total			
Canada Geese & White-Fronted Geese (Remainder of Season)	5 Total No More than 2 White-Fronted Geese			
Snow Geese	25 Total			
American Coots	15 Total			
Mergansers	5 Total, No more than 1 Hooded Merganser			
Marsh Hans/Daile	King and Clapper—15 Total			
Marsh Hens/Rails	Sora and Virginia—25 Total			
Common Moorhens & Purple Gallinules	15 Total			
Common Snipe	8 Total			
Woodcock	3 Total			
Brant	2 Total			
The black duck/mottled duck bag limit is as follows: 1) for areas east and				

The black duck/mottled duck bag limit is as follows: 1) for areas east and south of Interstate #95 - one black or one mottled duck in the total bag; 2) for areas west and north of Interstate #95 - two black ducks or one black duck and one mottled duck in the total bag.

The possession limit is three times the daily bag for each group or individual species as listed above except there is no possession limit for snow geese.

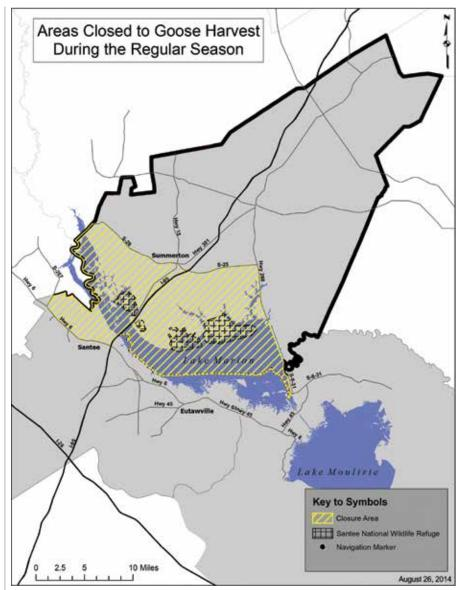
Canada Goose Hunting Area: During the September 1—September 30 segment hunting for Canada Geese is allowed statewide. During the remaining three segments, the hunting area excludes that portion of Clarendon County bounded to the north by S-14-25; to the east by Hwy 260; and to the south by the markers delineating the channel of the Santee River. It also excludes that portion of Clarendon County bounded on the north by S-14-26 and extending southward to that portion of Orangeburg County bordered by Hwy #6.

State Youth Day: Nov. 14, 2020 (Legal Species: Ducks, mergansers, coots, ) Only youth who are 17 years of age or younger may hunt, but they must be accompanied by an adult of at least 21 years of age who is fully licensed. Youth who are 16 and 17 years of age, who hunt on this day, must possess a Migratory Bird Permit and a valid Federal Waterfowl Stamp. Daily and possession bag limits are the same as indicated for regular seasons, except only one scaup.

Federal Youth Days: Feb. 6 and Feb. 13, 2021 (Legal Species: Ducks, geese, mergansers, coots, moorhens, gallinules.) Only hunters 17 of age or younger may hunt on these days but must be accompanied by a person at least 18 years of age. Youth who are 16 and 17 years of age, who hunt on these days, must possess a valid South Carolina hunting license and Migratory Bird Permit and a valid Federal Waterfowl Stamp. Daily and possession bag limits are the same as indicated for regular seasons except scaup limit is two.

Veteran/ Active Duty Military Days: Feb. 6 and Feb. 13, 2021 (Legal Species: Ducks, geese, mergansers, coots, moorhens, gallinules.) Veterans and active duty military who hunt on these dates must possess a valid South Carolina hunting license and Migratory Bird Permit and a valid Federal Waterfowl Stamp. Daily and possession bag limits are the same as indicated for regular seasons except scaup limit is two.

Sea Duck Area and Duck Limits Within this Area: The sea duck area is the Atlantic Ocean waters separated from any shore, island or emergent vegetation by at least one mile of open water. In this area, the sea duck limit is 5 with no more than 4 scoters, 4 eiders or 4 long-tailed ducks. In addition and within this area, a hunter may take up to 6 other ducks as described for the rest of the state but not including sea ducks. The shooting of crippled waterfowl from a vessel under motor power in the sea duck area is allowed.





## **MIGRATORY** BIRD LICENSING & PERMITS

#### **Crows**

A hunting license is required to hunt crows. Crows are migratory birds and as such, are a federally-protected species. The season is based on criteria established by the US Fish and Wildlife Service. The open season for crows on private lands in South Carolina is Nov. 1 - Mar. 1. There is no bag limit. During the open season on private lands, crows may be taken with any firearm, bow and arrow, or by falconry. Crow hunting on WMA lands is permitted. During the open season for small game hunting on WMAs, crows may only be hunted with weapons legal for small game. The use of electronic calls for crow hunting is permitted statewide on private land and WMA land. Crows damaging crops may be taken at any time using non-toxic shot without a federal permit (50 CFR 21.43). Any person acting under this depredation order must provide an annual report to the USFWS Region 4 Migratory Bird Permit Office.

## How do I buy a Federal **Migratory Bird Hunting** & Conservation Stamp?

The Electronic Federal Endorsement is available at SCDNR regional offices, point of sale license vendors and online. The Endorsement is valid for 45 days. The physical stamp is mailed by the USFWS fulfillment vendor within 45 days. Federal stamps are available at select US Post offices, by calling 1-800-STAMP24 (782-6724) or online at www.fws.gov.

## What is the Migratory **Bird Permit?**


Each year, before hunting migratory game birds, including doves and waterfowl, hunters 16 years of age and older are required to obtain a Migratory Bird Permit. Hunters are asked to complete a short survey, also known as the Harvest Information Program (HIP) survey, about migratory game bird hunting in SC for the previous year. The survey is part of the license sales process when a hunting privilege is included. A HIP certification from another state is not valid in SC and hunters are required to register for HIP in each state they hunt migratory game birds.

Hunters 64 years of age or older who hold a lifetime hunting, lifetime combination, senior, gratis or Catawba license are not required to obtain a migratory bird permit.

#### A waterfowl hunter 16 years of age or older must carry:

- 1. A valid South Carolina Annual Migratory Waterfowl Permit (\$5.50) or Lifetime Migratory Waterfowl Permit (\$110) endorsement on their license;
- 2. A valid federal Migratory Bird Hunting and Conservation Stamp (\$25);
- 3. A valid South Carolina Migratory Bird Permit (No Cost) endorsement on their license;
- 4. A valid South Carolina Hunting License;
- 5. A valid South Carolina WMA Permit if hunting on a Wildlife Management Area.

\*The WMA permit is included in the Junior Sportsman, Resident Annual and 3-Year Sportsman License.



## **MIGRATORY BIRD GENERAL REGULATIONS**

## Federal Regulations Overview

In addition to state regulations, the following federal rules apply to the taking, possession, shipping, transporting and storing of migratory game birds.

Caution: The following material is only a summary. Each hunter should also consult the actual Federal Regulations, which may be found in Title 50, Code of Federal Regulations, Part 20, available at <a href="http://www.fws.gov/hunting/whatres.html">http://www.fws.gov/hunting/whatres.html</a>.

### **Illegal Hunting Methods**

No persons shall take migratory game birds:

- 1. With a trap, snare, net, rifle, pistol, swivel gun, shotgun larger than 10 gauge, punt gun, battery gun, machine gun, fish hook, poison, drug, explosive, or stupefying substance;
- 2. With a shotgun of any description capable of holding more than three shells, unless it is plugged with a one-piece filler, incapable of removal without disassembling the gun, so its total capacity does not exceed three shells.
- 3. From or by means, aid, or use of a sinkbox or any other type of low floating device, having a depression affording the hunter a means of concealment beneath the surface of the water;
- 4. From or by means, aid, or use of any motor vehicle, motor-driven land conveyance, or aircraft of any kind, except that paraplegics and persons missing one or both legs may take from any stationary motor vehicle or stationary motor-driven land conveyance;
- From or by means of any motorboat or other craft having a motor attached, or any sailboat, unless the motor has been completely shut off and/or the sails furled, and its progress there from has ceased;
- 6. By the use or aid of live birds as decoys; although not limited to, it shall be a violation of this paragraph for any person to take migratory waterfowl on an area where tame or captive live ducks or geese are present unless such birds are and have been for a period of 10 consecutive days prior to such taking, confined within an enclosure which substantially reduces the audibility of their calls and totally conceals such birds from the sight of wild migratory waterfowl;
- By the use or aid of recorded or electrically amplified bird calls or sounds, or recorded or electrically amplified imitations of bird calls or sounds.
- 8. By means or aid of any motor driven land, water, or air conveyance, or any sailboat used for the purpose of or resulting in the concentrating, driving, rallying, or stirring up of any migratory bird.

By the aid of baiting, or on or over any baited area, where a person knows or reasonably should know that the area is or has been baited.

# What Terms Do I Need To Understand?

## **Daily Bag Limit**

You can take only one daily bag limit in any one day. This limit determines the maximum number of gamebirds of a single species, or combination of species, you may legally have in your possession while in the field or while in route back to your car, hunting camp, home or other destination.

## **Aggregate Daily Bag Limit**

The maximum number of migratory game birds permitted to be taken by one person in any one day during the open season when such person hunts in more than one specified geographic area and/or for more than one species for which a combined daily bag limit is prescribed. The aggregate daily bag limit is equal to, but shall not exceed, the largest daily bag limit prescribed for any one species or for any one specified geographic area in which taking occurs.

### **Possession Limit**

The maximum number of migratory game birds of a single species, or a combination of species, permitted to be possessed by any one person.

## **Aggregate Possession Limit**

The maximum number of migratory game birds of a single species, or combination of species, taken in the United States permitted to be possessed by any one person when taking and possession occurs in more than one specified geographic area for which a possession limit is prescribed. The aggregate possession limit is equal to, but shall not exceed, the largest possession limit prescribed for any one of the species or specified geographic areas in which taking and possession occurs.

### **Tagging**

You cannot put or leave migratory game birds at any place or in the custody of another person unless you tag the birds with your signature, address, number of birds identified by species and the date you killed them.

## **Wanton Waste**

You must make a responsible effort to retrieve all migratory game birds that you kill or cripple and keep these birds in your actual custody while in the field. You must immediately kill any wounded birds that you retrieve and count those birds toward your daily bag limit.



Made in South Carolina, we offer the finest pintail, wood duck, teal/gadwell, mallard and goose calls available! www.biglakeoutdoorproducts.com

## **MIGRATORY BIRD GENERAL REGULATIONS**

## Rallying

You cannot hunt migratory game birds that have been concentrated, driven, rallied or stirred up with a motorized vehicle or sailboat.

#### **Dressing**

You cannot completely field-dress migratory game birds before taking them from the field. The head or one fully-feathered wing must remain attached to the birds while you transport them to your home or to a facility that processes waterfowl.

#### **Dual Violation**

A violation of State migratory game birds hunting regulations is also a violation of Federal regulations.

### **Personal Abode**

One's principal or ordinary home or dwelling place, as distinguished from one's temporary or transient place of abode or dwelling such as a hunting club, or any clubhouse, cabin, tent or trailer house used as a hunting club, or any hotel, motel, or rooming house used during a hunting, pleasure or business trip.

## Migratory Bird Preservation Facility

 Any person who, at their residence or place of business and for hire or other consideration; or

## IF YOU SHOOT A BANDED MIGRATORY BIRD

If you have found or harvested a banded bird, please report it at www.reportband.gov. You'll need the band number, or numbers if the bird has more than one band. You'll also need to know where, when and how you recovered the bird. Your contact information will be requested in case there are any questions. The U.S. Geological Survey's Patuxent Bird Banding Lab will send you a certificate of appreciation that includes information about the sex, age and species of the bird, and where and when it was banded. You may keep the band. Please note: Even if the band you recover is inscribed with a 1-800 telephone number, as of July 2, 2017, you can only report it at www.reportband.gov.

- Any taxidermist, cold-storage facility or locker plant which, for hire or other consideration; or
- 3. Any hunting club which, in the normal course of operations; receives, possesses, or has in custody migratory game birds belonging to another person for purposes of picking, cleaning, freezing, processing, storage or shipment.


## **Protected Birds**

Federal law prohibits the killing of non-game migratory birds. Protected birds that you could encounter while waterfowl hunting include songbirds, eagles, hawks, owls, vultures, herons, egrets and woodpeckers.

## WANTON WASTE AND TRESPASS

The requirement to retrieve downed migratory birds does not allow you to trespass onto the lands of another.

If you hunt near property lines, you are placing yourself at risk of committing wanton waste or trespass.



# WE BUILD STEALTH

Whether you are stalking wild turkey or rainbow trout, Power-Pole Shallow Water Anchors help you ambush your prey while on the river. The virtually silent deployment ensures that you'll be able stop and secure your boat so that you can line up that perfect shot or make that perfect cast without spooking your target. So whether you prefer a rifle or a rod and reel, the Power-Pole anchor is ideal for all those times you don't want to be noticed. Go to **power-pole.com** for more details or to find a dealer near you.



SWIFT. SILENT. SECURE.



f 🥦 🛗 🖸 🚨

## **MIGRATORY** BIRD BAITING LAWS

## **Baiting Laws**

Federal rules prohibit the taking of migratory game birds by the aid of baiting, or on or over any baited area, where a person knows or reasonably should know that the area is or has been baited.

It is legal to take migratory game birds including waterfowl, coots and cranes, on or over the following lands or areas that are not otherwise baited areas:

- Standing crops or flooded standing crops (including aquatics);
- Standing, flooded or manipulated natural vegetation; flooded harvested croplands; or lands or areas where seeds or grains have been scattered solely as the result of a normal agricultural planting, harvesting, post-harvest manipulation or normal soil stabilization practice;
- From a blind or other place of concealment camouflaged with natural vegetation;
- From a blind or other place of concealment camouflaged with vegetation from agricultural crops, as long as such camouflaging does not result in the exposing, depositing, distributing or scattering of grain or other feed; or
- Standing or flooded standing agricultural crops where grain is inadvertently scattered solely as a result of a hunter entering or exiting a hunting area, placing decoys, or retrieving downed birds.

## Who is responsible?

Hunters, guides and landowners are responsible for understanding and obeying regulations about baiting and knowing the conditions of the area to be hunted.

#### What is baiting?

Baiting means the direct or indirect placing, exposing, depositing, distributing or scattering of salt, grain, or other feed that could serve as a lure or attraction for migratory game birds to, on, or over any areas where hunters are attempting to take them.

#### What is a baited area?

A baited area is any area on which salt, grain or other feed has been placed, exposed, deposited, distributed or scattered, if that salt, grain or other feed could serve as a lure or attraction for migratory game birds to, on, or over areas where hunters are attempting to take them.

## For how long?

An area is considered baited for ten days following the complete removal of all salt, grain or other feed.

# What about normal agricultural operations?

Normal agricultural operation means a normal agricultural planting, harvesting, postharvest manipulation or agricultural practice that is conducted in accordance with official recommendations of State Extension Specialists of the Cooperative Extension Service of the U.S. Department of Agriculture.

# What is a normal soil stabilization practice?

A normal soil stabilization practice means a planting for agricultural soil erosion control or post-mining land reclamation conducted in accordance with official recommendations of State Extension Specialists of the Cooperative Extension Service of the U.S. Department of Agriculture for agricultural erosion control. Agricultural erosion control typically involves seeding prior to leaf drop or defoliation, mowing or shredding of crop residue to cover seed, or seeding prior to crop harvest to result in soil-seed contact and/or covering of the seed.

Top sowing of seed to control erosion on impoundment dikes, pond dams, roadways, logging decks, skid trails, power line rights-of-way, or construction sites may be considered erosion control if done according to Clemson Extension Service guidelines.

## What is manipulation?

Manipulation means the alteration of natural vegetation or agricultural crops by activities that include, but are not limited to, mowing, shredding, disking, rolling, chopping, trampling, flattening, burning or herbicide treatments. The term manipulation does not include the distributing or scattering of grain, seed or other feed after removal from or storage on the field where grown.

# What is considered natural vegetation?

Natural vegetation means any non-agricultural, native or naturalized plant species that grows at a site in response to planting or from existing seeds or other propagules. The term natural vegetation does not include planted millet. However, planted millet that grows on its own in subsequent years after the year of planting is considered natural vegetation.

#### **Hunting over agricultural land?**

Nothing in the baiting regulation prohibits the taking of any migratory game bird, including waterfowl, coots, and cranes, on or over standing crops or flooded standing crops (including aquatics); standing, flooded, or manipulated natural vegetation; flooded harvested croplands; or lands or areas where seeds or grains have been scattered solely as the result of a normal agricultural planting, harvesting, post-harvest manipulation or normal soil stabilization practice.

# Hunting over agricultural land manipulated for wildlife management?

The baiting regulation does not prohibit the taking of any migratory game bird, EXCEPT waterfowl, coots and cranes, on or over lands or areas that are not otherwise baited areas, and where grain or other feed has been distributed or scattered solely as the result of manipulation of an agricultural crop or other feed on the land where grown, or solely as the result of a normal agricultural operation.

In order to understand the law's application, the sportsman should know the legal definition of "take," which refers to the attempt to take as well as the act of taking itself: "Take" means to pursue, hunt, shoot, wound, kill, trap, capture or collect, or attempt to pursue, hunt, shoot, wound, kill, trap, capture or collect.

Equally important to understanding the law is a familiarity with what is meant by normal agricultural operations: that is, what constitutes the recommended agricultural practices in South Carolina for planting corn, millet, wheat, sunflowers or other grains. The Clemson University Extension Service is the authority for this in South Carolina and publishes an agricultural planting guide annually. There is a Clemson Extension Service Office in almost every county.





The Hardee by EVH Bird Duster is a machine made for both the sportsman and the farmer! This machine has a 72" deck and is equipped with patented blades made to "beat" the kernels off of a corn cob and the seeds out of a sunflower. It then slings the kernels or seeds 20+ feet across your field for birds to dine on!

## **COME TAKE A LOOK!**

4895 Red Bluff Road, Loris, SC 843-756-2555 • www.hardeebyevh.com

## **DOVE HUNTING & BAITING**

The greatest majority of dove shoots in South Carolina are held over three kinds of fields:

- Harvested fields composed of combined or picked corn, combined soybean fields, or other fall harvested crops.
- 2. Fields where crops are grown and manipulated for wildlife management purposes.
- 3. Fields where wheat or other grains have recently been planted.

Usually the first two types of fields are easily identified as legal fields. The regulations permit shooting doves on or over standing crops, grain crops properly shocked on the field where grown, or grains found scattered solely as the result of normal agricultural planting or harvesting. The regulations also allow shooting doves on or over fields where shelled, shucked or unshucked corn, wheat, other grain, or other feed has been distributed or scattered as the result of normal agricultural operations.

The third type of field, where wheat or other grains have recently been planted, often causes confusion. Clemson Extension now considers the top sowing of wheat without covering to be a normal agricultural practice for wildlife planting as long as the seed is planted between October 1 and November 30 when evenly spread on a well-prepared seed bed established by heavy tilling. The Clemson Extension Service does not consider the top sowing of any other grain (ie-those outside of the small grains listed by Clemson Extension Service guidelines) without covering the seed to be a normal agricultural practice.

## The Law

The federal code of regulations addresses dove hunting in two sections, the first describing when dove hunting is not legal, the second describing when it is legal.

**Illegal Dove Hunting** 

Baiting and the Baited Area – The following regulation states that baiting is illegal and then defines what baiting and a baited area is:

"No person shall take migratory game birds (of which the dove is one) by the aid of baiting, or on or over any baited area."

"Baiting" shall mean the placing, exposing, depositing, distributing or scattering of shelled, shucked or unshucked corn, wheat or other grain, salt or feed so as to constitute for such birds a lure, attraction or enticement to, on, or over any areas where hunters are attempting to take them.

"Baited area" means any area where shelled, shucked or unshucked corn, wheat or other grain, salt or other feed whatsoever capable of luring, attracting or enticing such birds is directly or indirectly placed, exposed, deposited, distributed or scattered.

Baiting by piling grain unfairly concentrates birds in a small area where they will be an easy target for the unethical hunter. Not only do some hunters tend to overshoot their limit on a baited field, but they enjoy an unfair advantage over hunters seeking their share of the resource in nearby legal fields.

The standard for establishing guilt for a person charged with hunting over bait is whether the person "knows or reasonably should know that the area is or has been baited." A hunter is responsible for determining the legality of a field before hunting on the field. Seeds, grain or other feed broadcast on freshly-plowed ground is an obvious baiting violation, and would almost certainly meet the standard that any hunter hunting on the field "knows or reasonably should have known that the area is or has been baited."

Baiting regulations are intended to provide equity among those competing for the dove resource, to encourage sound wildlife management practices, and to protect the dove population, a resource that federal and state

agencies are required to protect by vigorous law enforcement.

New state and federal penalties apply to those convicted of hunting migratory birds over bait or baiting a field.

## **Legal Dove Hunting**

The second section defines two settings where hunting is legal over agricultural land. One is when the hunter shoots over crops just planted or harvested in a normal agricultural manner. The second is when a landowner grows crops using normal agricultural practices with the intent of manipulating them for wildlife management purposes.

## What You Can Do

Besides a sincere effort to understand and abide by the law, the sportsman can protect him/herself from inadvertent violations by observing a few precautions. For instance, when organizing a shoot or a club hunt, make sure you know what has been done to the dove field(s) and when. If possible, visit the field several days before the hunt either in the early morning or mid afternoon. If you are invited on a hunt, check with your host to find out the field's condition.

Anyone previewing a field before a hunt should look for the doves themselves. An unusual concentration will direct your attention to their reason for being there. If the doves are feeding on waste grain from a field that has been harvested, such as combined corn or soybeans, the field is legal. If the birds are feeding on fields where crops have actually been grown and manipulated so as to scatter the grain over the field, that is legal too.

If a field has been top sown with wheat, make sure it was planted according to Clemson Extension Service guidelines between October 1 and November 30 when evenly spread on a well-prepared seed bed established by heavy tilling.

Other fields to avoid are those with cracked grains or wheat placed in piles or strips. This is baiting in its most obvious form. Also steer clear of a field with any sign of rock salt in piles or strips. Because rock salt is lethal to mourning doves, using salt for bait is not only illegal under any circumstances, but inhumane and unethical. In freshly plowed or disked fields, be suspicious. This may be a field affected by the 10-Day Rule. That is, bait was placed in the field, the bait was removed, and then the field was plowed. The field is still not legal until 10 days after removal of all bait.

Finally, if the landowner or person preparing the field has any questions, they can direct their inquiries to any of the SCDNR offices listed in this brochure. If you are an invited guest, your questions concerning the legality of the field can best be answered by the person who prepared the field. In the event of a field check, the officers determination of the field's condition will only apply to the field at the time of inspection.



## **WATERFOWL HUNTING & BAITING**

Waterfowl and other migratory birds are a national resource protected under the Migratory Bird Treaty Act. Federal regulations define key terms for hunters and land managers, and clarify conditions under which you may legally hunt waterfowl. As a waterfowl hunter or land manager, it is your responsibility to know and obey all Federal and State laws that govern the sport. Waterfowl baiting regulations apply to ducks, geese, swans, coots and cranes.

## Can I manipulate crops in a field where waterfowl will be hunted?

NO. Federal regulations are more restrictive for waterfowl hunting than for hunting doves and other migratory game birds. While unharvested agricultural crops may be manipulated to attract doves for hunting, manipulation of an unharvested agricultural crop to attract waterfowl for hunting creates a baited area.

#### What about natural vegetation?

Natural vegetation is any non-agricultural, native, or naturalized plant species that grows at a site in response to planting or from existing seeds or other propagules.

Natural vegetation does not include planted millet (like browntop and Japanese millet) because of its use as both an agricultural crop and a species of natural vegetation for moist soil management. However, planted millet that grows on its own in subsequent years is considered natural vegetation. If you restore and manage wetlands as habitat for waterfowl and other migratory birds, you can manipulate the natural vegetation in these areas and make them available for hunting. Mowing and burning of natural vegetation are common habitat management practices in South Carolina.

Natural vegetation does not include plants grown as agricultural crops. Under no circumstances can you hunt waterfowl over crops manipulated prior to a normal harvest. Nor can you hunt waterfowl over manipulated wildlife food plots or manipulated plantings for soil stabilization.

In South Carolina many hunters and landowners manage native vegetation and planted agricultural crops to attract waterfowl for hunting. The Federal law is different for the management of these two food sources and hunters should pay particular attention to the differences.

## **Shooting Hours**

Shooting hours for waterfowl are 1/2 hour before sunrise until sunset except where noted during early seasons. Shooting hours are uniform statewide.

## **Legal Shot**

The possession of lead shot is prohibited for all waterfowl hunting, statewide. Non-toxic shot (steel, bismuth or other Federally approved shot) is required for all waterfowl hunting.

# Blind Regulations (SC Code of Laws 50-11-25)

It is unlawful to take migratory waterfowl from blinds or positions where the floor level of the blind or the position is:

- more than ten feet above surface level in or around freshwater; or
- more than five feet above the mean high water in or around saltwater.

A blind on public lands or waters must be constructed from biodegradable materials.

Once vacated, a blind on public lands or waters may be used by persons on a "first come, first served" basis.

# Airboat Regulations (SC Code of Laws 50-21-860)

An "airboat" means a watercraft propelled by air pressure caused by a motor mounted on the watercraft aboveboard.

It is unlawful for a person to operate an airboat on the public waters of this State from the freshwater-saltwater dividing line, established by Section 50-17-30, seaward.

It is unlawful to operate an airboat on the waters of the Waccamaw, the Great Pee Dee, the Little Pee Dee, the Black and the Sampit Rivers in Georgetown and Horry Counties from one hour before legal sunset to one hour after legal sunrise and anytime during the season for hunting waterfowl.

It is unlawful to operate an airboat on the waters of that portion of Lake Marion and Santee Swamp west of the I-95 bridge upstream to the confluence of the Congaree and Wateree Rivers during the season for hunting waterfowl.

The provisions of 50-21-860 do not apply to the operation of airboats by law enforcement, emergency medical, civil defense, noxious weed control, military personnel, state and federally approved wildlife banding, surveying, biological research programs and private waters.

# Federal Migratory Bird Hunting & Conservation Stamp

If you are 16 or older, you must carry on your person an unexpired Federal migratory bird hunting and conservation stamp. You must validate your duck stamp by signing it in ink across the face before hunting. You may also purchase a Federal Duck Stamp online as an Electronic Duck Stamp which is valid for 45 days from the date of purchase. Within that time, a physical Duck Stamp will be mailed to you. After 45 days, you must carry your current, signed Federal Duck Stamp while hunting. You must also have a valid South Carolina Migratory Waterfowl Permit or have proof of purchase before hunting.



## WATERFOWL HUNTING ON CERTAIN BODIES OF WATER

Hunting Waterfowl Is Prohibited Within Certain Distances Of Residences On Portions Or All Of The Following Bodies Of Water:

- Bear Creek in Lancaster County (200 yards)
- Broadway Lake in Anderson County (200 yards)
- 3. **Gills Creek** in Lancaster County (200 yards)
- 4. Lake Greenwood (200 yards)
- 5. Lake Keowee (200 yards)
- 6. Lake Murray
  - » Newberry & Saluda Counties (200 yards)
  - » Lexington & Richland Counties (350 yards)
- 7. Lake Wateree (200 yards)
- 8. Lake Marion
  - » Potato Creek (200 yards)
  - » Wyboo Creek (200 yards)
  - » Dean Swamp in Clarendon County and adjacent to Santee Cooper Resort in Orangeburg County. (200 yards)
  - » Public waters in Calhoun County from the confluence of the Congaree and Wateree Rivers downstream to Poplar Creek. (200 yards)
  - » The coves immediately to the East of St. Julien Subd. Extension and Cypress Shores Marina. (200 yards)
  - » Taw Caw Creek in Clarendon County (No Hunting)
  - » The cove immediately to the SE of the Indian Bluff Recreation site. (No Hunting)
- 9. Lake Moultrie (200 yards)
- 10. Lake Wylie (200 yards)
- 11. **Murrell's Inlet Creek** in Georgetown County (100 yards)

It is unlawful to hunt waterfowl on the lakes listed above within the distances provided unless a person has written permission from the owner and occupant of the dwelling. There are no exceptions to the distance restriction on Lake Keowee.

\* Lake Succession is closed to waterfowl hunting.

## **WMA** WATERFOWL ON MANAGEMENT AREAS

## General Waterfowl Management Area Regulations

#### Category I And Category II

Hunting on Category I Designated Waterfowl Areas is permitted only by means of special permit obtained through an annual drawing.

For applications contact: Public Drawing Hunts, SCDNR, PO Box 167, Columbia, SC 29202 or visit our web site at www.dnr.sc.gov or your local DNR office.

Hunting on Category II Designated Waterfowl Areas is permitted only during specified days and times during waterfowl seasons including September seasons for Canada Goose and Teal.

#### **Designated Waterfowl Or Dove Management Areas**

Unless specially designated by the SCDNR as a Waterfowl or Dove Management Area, all

WMAs and Hunt Units are open during the regular season including September seasons for hunting and taking of migratory birds except where restricted to special small game seasons and within migratory bird framework.

The Department may designate sections of Wildlife Management Areas and other lands and waters under the control of the Department as Designated Waterfowl Management Areas or Designated Dove Management Areas. In addition, the Department may set special shooting hours, bag limits, and methods of hunting and taking waterfowl and doves on those areas. All State and Federal migratory bird laws and regulations apply. Regulations pertaining to the use of Dove Management Areas will be filed annually.

On Designated Waterfowl Areas, no species other than waterfowl may be taken during waterfowl hunts. On Designated Dove Management Areas no species other than doves may be taken during dove hunts. Only dove hunting is allowed at Lake Wallace.

#### **Non Toxic Shell Requirement**

On all State-owned, US Forest Service and other Federally owned Category I and II Waterfowl Management Areas each hunter is limited to 25 Federally approved non-toxic shells per hunt.

#### **Hunting From Blinds**

On areas where blinds are not provided, only portable blinds which are removed at the conclusion of the hunt or temporary blinds of native vegetation may be used. Temporary blinds once vacated may be used by other hunters.

#### **Fishing Restrictions**

No fishing is permitted in any Category 1 Designated Waterfowl Management Area during scheduled waterfowl hunts.

#### **Consent To Search**

Entry onto WMA land constitutes consent to an inspection and search of the person, vessel, game bag or creel.

## Category I Areas

Bear Island WMA Beaverdam WMA Bonneau Ferry WMA **Broad River WMA** 

Clemson Donnelley WMA (portions) Samworth WMA Sandy Beach WMA

Santee Coastal Reserve WMA Santee Delta WMA Wateree River HP WMA

## Category II and Other WMA Specific Details

AREA	OPEN PERIOD	COUNTY	LATITUDE	LONGITUDE	SPECIAL CONDITIONS
Beidler Impoundment	Sat. AM Only	Sumter	33.8	-80.556	
Carr Creek (within Samworth WMA)	Wed. and Sat. AM Only	Georgetown	33.463	-79.183	
Ditch Pond	Wed. AM Only	Barnwell	33.0419	-81.466	
Donnelley WMA (east of Donnelley Drive and Blocker Run Rd. See Reg. 10.19)	Wed. AM Only	Colleton	32.7054	-80.6036	Sign in/ Sign out required. No entry before 5:00 AM. No trailered boats or motors. No hunting from dikes.
Dunaway WMA	Sat. AM Only	Union	34.7096	-81.456	Sign in/Sign out required. No Entry before 5:00 AM
Duncan Creek WMA	Sat. AM Only	Laurens	34.5246	-81.7988	Sign in/Sign out required. No Entry before 5:00 AM
Dungannon WMA	Wed. AM Only	Charleston	32.757	-80.194	No hunting is allowed from boardwalk
Enoree River WMA	Sat. AM Only	Newberry	34.432	-81.422	Sign in/Sign out required. No Entry before 5:00 AM
Fant's Grove WMA	Wed. and Sat. AM Only	Anderson & Pickens	34.623	-82.83	
Francis Marion National Forest	Waterfowl Season (Mon Sat.)	Berkeley & Charleston	33.1619	-79.8291	Closed on Waterhorn WMA unit during any scheduled deer hunt
Great Pee Dee Heritage Preserve WMA	Sat. AM Only	Darlington	34.388	-79.705	
Hamilton Ridge WMA	Mon Sat. AM Only	Hampton	32.618	-81.359	Open only during special & scheduled small game seasons and full week of Thanksgiving.
Hatchery WMA	Sat AM only and until sunset on last Sat.	Berkeley	33.256	-80.084	No airboats are allowed in the WMA during Nov. 15-Jan. 31. No fishing allowed during scheduled waterfowl hunts.

AREA	OPEN PERIOD	COUNTY	LATITUDE	LONGITUDE	SPECIAL CONDITIONS
Hickory Top WMA	Mon. thru Sat.	Clarendon	33.607	-80.481	Waterfowl hunting at or above 76 ft. 8 in. in elevation requires a WMA permit.
Hickory Top Greentree Reservoir	Sat. AM Only	Clarendon	33.607	-80.481	Closed to all public access Nov. 1 until Mar. 1 except during scheduled hunts. Hunting hours are from 30 minutes before legal sunrise until 11:00 AM. No shooting from roads or dikes. Hunters may use only electric motors on boats. All hunters must accurately complete a data card and deposit card in receptacle prior to leaving the area. No Entry before 5:00 AM.
Lake Blalock	Wed. AM Only	Spartanburg	35.166	-81.887	Sign in/Sign out required. No Entry before 5:00 AM
Lake Cunningham WMA	Wed. AM Only	Greenville	34.987	-82.284	,
Lancaster Reservoir	Mon. and Friday AM Only	Lancaster	34.702	-80.751	
Little Carr Creek (within Samworth WMA)	Wed. and Sat. AM Only	Georgetown	33.467	-79.178	
Little Pee Dee River Complex	Fri. and Sat. AM Only	Marion and Horry	34.091	-79.255	
Marsh WMA	Fri. and Sat. AM Only	Marion	33.948	-79.468	
Monticello Reservoir WMA	Mon. thru Sat. AM Only	Fairfield	34.327	-81.313	
Moultrie WMA	Mon. thru Sat.	Berkeley	33.379	-80.081	Open only during special and
Palachucola WMA	Mon. thru Sat. AM Only	Hampton	32.599	-81.284	scheduled small game seasons and full week of Thanksgiving.
Parr Reservoir WMA	Mon. thru Sat.	Fairfield	34.315	-81.362	
Potato Creek Hatchery Water- fowl Area	Fri. and Sat. Only	Clarendon	33.533	-80.270	Closed to all hunting and fishing one week prior to and two weeks after the waterfowl season. All hunters must enter and leave this area at the designated public landing on secondary road 260. Completion and submission of data card is required. No airboats are allowed and no hunting from secondary road 260.
Russell Creek WMA	Wed. and Sat. AM Only	McCormick	34.00	-82.549	Sign in/Sign out required. No Entry before 5:00 AM.
Sampson Island Unit (Bear Island WMA)	Thurs. and Sat. AM Only	Colleton	32.599	-80.421	
Santee Cooper WMA	Sat. AM Only	Orangeburg	33.411	-80.292	Sign in/Sign out required.
Tillman Sand Ridge WMA	Mon. thru Sat. AM Only	Jasper	32.494	-81.207	Open only during special and scheduled small game seasons and full week of Thanksgiving.
Turtle Island WMA	Fri. and Sat. AM Only	Jasper	32.06	-80.903	
Tyger River WMA	Sat. AM Only	Union	34.608	-81.632	Sign in/Sign out required. No Entry before 5:00 AM.
Waccamaw River Heritage Preserve WMA	Fri. and Sat. AM Only	Horry	33.905	-78.729	
Webb WMA	Mon. thru Sat. AM Only	Hampton	32.596	-81.308	Open only during special and scheduled small game seasons and full week of Thanksgiving.
Wee Tee WMA	Fri. and Sat. AM Only	Williamsburg	33.357	-79.759	
Woodbury WMA	Fri. and Sat. AM Only	Marion	33.775	-79.29	Includes all SCDNR-owned property south of US Hwy 378 and bounded on the west by the Great Pee Dee River and Bluff Road and to the east by the Little Pee Dee River. No waterfowl hunting is allowed in the area known as Hass Pond that is bounded on all sides by Hass Pond Road.
40-Acre Rock	Sat. AM Only	Lancaster	34.659	-80.517	



## Dove Management Area Regulations

The following fields are open on a first-come basis. A Wildlife Management Area permit is required for all fields. Please consider the other hunters as well as the landowners whose cooperation makes these fields possible. Signs will be placed along roads directing hunters to the fields. All federal and state laws apply. Fields are open only on days and times indicated. Fields denoted by an asterisk (\*) require hunters to sign in (not before 12:00 noon) and sign out on ALL hunts. No species other than mourning doves and Eurasian collared doves may be hunted during scheduled dove hunts. Please remove all litter, including spent shell hulls, from fields when leaving!

# Don't forget to get a Migratory Bird Permit from your license vendor – it's required but it's Free!

**Bag Limit:** Mourning Doves: 15 doves per day. No limit on Eurasian collared doves.

# All Hunters Please Note! The following special regulations apply to ALL Wildlife Management Area Public Dove Fields:

- 1. Hunters are limited to 50 shells per hunt
- 2. Dove hunting on all public fields is "Afternoon Only." No entry onto fields before noon
- 3. No shooting after 6:00 p.m. during the first segment of the season (Sept. 5 Oct. 10)

#### **Abbeville**

#### U.S. Forest Service – Power of Partnerships Field

5 mi. east of Abbeville on SC-72, ¼ mile south on Bass Rd., 60 acres.

- 1st season Saturdays Only beginning Sept. 5.
- 2nd and 3rd seasons Open Mon Sat.
- Call (864) 223-1307 for details

#### **Aiken**

#### \*US Dept of Energy -Crackerneck WMA

From SC 125/CR62 (Silverton Rd) in Jackson, take Silverton 0.4 mi. to Main St., left on Main for 0.4 mi., then right on Brown Rd. for 2.1 mi. Turn left on Bent Rim Rd., at end of pavement go 0.2 mi. to check station, 60 acres.

- 1st season Sept. 9, 23, Oct. 7
- Call (803) 667-0721 for details

#### **Anderson**

#### Clemson University -Fant's Grove WMA

From US 76/ SC 28 south of Clemson Take SC 187 to Fant's Grove Rd. 1.5 miles W, 45 acres.

- 1st season, Saturdays Only Beginning Sept. 5
- FIELD CLOSED OCT 3
- Open 2nd & 3rd seasons Saturdays Only
- Call (864) 986-6249 for details

#### **Berkeley**

## \*U.S. Army Corps of Engineers - Canal WMA

From St. Stephen Take SC 45 west for 1.5 miles or continue to County Rd 35. Go left about .3 miles, 60 acres.

- Sept. 5, 19; Oct. 10; Nov. 21
- Sept. 12 is Wounded Warrior Hunt Only. Invitation Only. For information: joseph.e.moran@usace.army.mil
- Call (843) 825-3387 for details

#### Charleston

#### \*Botany Bay Plantation WMA

Located on Edisto Island south of Charleston. To reach WMA take Hwy 174 from US17 towards Edisto Beach. Turn left onto Botany Bay Rd (just beyond the Edisto Serpentarium), 8.5 mi. south of the McKinley Washington Bridge. Proceed down Botany Bay Rd. approx. 2 mi. until just before it ends, the entrance to the WMA is on the left. The dove fields are located approx. 2 mi. from the entrance. 70 acres.

- Sept. 5, 12; Oct. 10; Nov. 14; Jan. 16
- All hunts are Adult/Youth Only
- Call (843) 869-2713 for details

#### Cherokee

#### **Gaffney Board of Public Works**

From the intersection of I-85 (Exit 95) & Pleasant School Rd (Sec Hwy 82) go 1.2 mi. north on Pleasant School Rd around Lake Whelchel and field is on left (west) side of road, 20 acres.

- Saturdays Only Beginning Sept. 5 Dove hunting Only
- (864) 427-5140

#### Chester

#### **U.S. Forest Service - Worthy Bottoms**

10 miles west of Chester on SC 9, Left on Sec Rd 535, Turn Right on Worthy's Ferry Rd. Field 5 miles on the right. 30 acres.

- 1st season Saturdays Only Beginning Sept. 5
- 2nd & 3rd seasons Open Mon Sat
- Call (864) 427-5140 or (803) 276-4810 for details

#### SCDNR Landsford Canal Forest Legacy Area

From Fort Lawn take Highway 21 North (Catawba River Rd.) toward Landsford. Right on 327 (Landsford Rd.) Entrance to dove field parking area 1.8 miles on left (34°47′4.69″N -80°52′58.21″W) - 43 acres.

- 1st season –Saturdays Only Beginning Sept. 5
- 2nd & 3rd seasons Open Mon Sat.
- Call (864) 427-5140 for details.

#### Chesterfield

#### SC Forestry Commission – Sand Hills State Forest – Wilkes Chapel Field

From Sand Hills State Forest Headquarters on US 1, Go south on Flory Pond Rd for 1.3 miles, Right on Sec Rd 29 for .2 miles, Field on Right, 54 acres.

- 1st season –Saturdays Only Beginning Sept. 5
- 2nd & 3rd seasons Open Mon Sat.
- Call (843) 498-6478 or (843) 661-4768 for details.

#### SC Forestry Commission – Sand Hills State Forest – Davis Field

From the intersection of US 1 and SC 102 in Patrick: Go southeast on SC 102 approx. 1 mi. Bear left on SR 80 and proceed approx. 1.5 mi. Left on Campbell Lake Rd. Continue 0.2 mi. then left on Griggs Loop Rd. Field entrance 0.1 mi. on the right. 30 acres.

- 1st season Opening Day Sept. 5, then Wednesdays Only beginning Sept. 16
- 2nd & 3rd seasons Open Mon. Sat.
- Call (843) 498-6478 or (843) 661-4768 for details.

#### Clarendon

#### \*Santee Cooper - Santee Dam WMA

From Manning, take Hwy 260 south 13 miles to Wilson Dam. At gate, follow gravel road at base of dam 5 miles to dove field parking area. 75 acres.

- Closed due to flooding during the planting season.
- Call (803) 609-7011 for details

## \*SC Forestry Commission - Oak Lea WMA

From Summerton take SC 26 west for 2 mi. Go north on SC 41 for approx 5 mi. Field on right. 102 acres.

- Sept. 5, 12, 19, 26; Oct. 7; Dec. 30; Jan. 6
- Call (803) 609-7011 for details.

#### Colleton

#### \*SCDNR - Donnelley WMA

From US 17 E of Green Pond, Go southeast on Sec Rd 26 4 miles, Turn Right at Donnelley WMA Sign, Field 2 miles on Right, 80 acres.

- Sept. 5, 12; Oct. 10; Nov. 14
- Call (843) 844-8957 for details

#### **Florence**

#### \*Santee Cooper - Pee Dee Station Site WMA

Field is located in Kingsburg 4.7 miles north of US Hwy 378 off S-21-57 (Old River Rd). Field on left (33°56′22.69″-79°29′45.37″) 60 acres.

- 1st Season Saturdays Only Beginning Sept. 5;
- 2nd, and 3rd Seasons Saturdays Only Dove Hunting Only.
- Call (843) 661-4768 for details.

#### Georgetown

#### \*SCDNR - Samworth WMA

Follow Hwy 701 towards Conway from Georgetown. Take right on Choppee Rd. after crossing Black River. Choppee Rd. becomes Plantersville Rd. Turn right onto Samworth Loop. Turn left onto Benvenue Rd. Turn right onto Direlton Rd. at entrance to Samworth WMA. Follow to field. 55 acres. Dove Hunting Only.

- Sept 5, 19; Oct 3, 10; Nov 14
- Call (843) 546-8119 for details

#### Hampton

#### \*SCDNR - Webb Wildlife Center

2.5 miles west of Garnett on Augusta Stage Coach Rd., 30 acres.

- Sept 5, 12, 23; Oct 10; Nov 14
- Call (803) 625-3569 for details.

#### \*SCDNR - Palachucola WMA

Located west of Garnett. Turn on Augusta Stagecoach Rd., follow 0.2 miles, take left on Robertsville Rd., then right on Black Swamp Rd. 20 acres.

- Sept 5, 12, 23; Oct. 10; Nov. 14
- Call (803) 625-3569 for details.

#### Laurens

#### **SCDNR - Gray Court Field**

From the town of Gray Court at the intersection of Sec Hwy 101 and Sec Hwy 14, go south on Sec Hwy 14 toward Laurens for 0.9 mile to the Fire Station, turn left on Dove Rd and go 0.3 mile and the parking area will be on the right. 15 acres.

- 1st season Saturdays Only Beginning Sept 5
- 2nd & 3rd seasons Open Mon-Sat
- Call (864) 427-5140 for details.

#### Lexington

#### **Hallman Field**

Get off of I-20 on Exit 39, turn left. Take Hwy 178 East for 2.4 mi. to Truex Rd. Turn left on Truex and go 1.2 mi. to Rish Dr. Turn right on Rish and go 0.1 mi. to parking area on left – 47 acres.

- 1st season Saturdays Only Beginning Sept. 5;
- 2nd, and 3rd seasons -Saturdays Only, Dove Hunting Only
- Call (803) 667-0721 for details.

#### **Marlboro**

#### **SCDNR - Lake Wallace WMA**

Northwest of Lake Wallace on Sec Rd 47 Bennettsville, Beauty Spot Rd., from Hwy 9 (west of Bennettsville) turn left on Beauty Spot Rd, go 1.9 mi. Field on right. 50 acres.

- 1st season- Saturday Only Beginning Sept. 5;
- 2nd & 3rd seasons Saturdays Only Dove Hunting Only
- Call (843) 661-4768 for details.

#### **McCormick**

## \*U.S. Army Corps of Engineers - Bordeaux Field

From intersection of Hwys 28 & 378 in Mc-Cormick: Hwy 378 west 5.5 mi. to Hwy 7. Right onto Hwy 7; go 3 mi. to S-33-135 (Willington Academy Dr) Left onto S-33-135; go 1.5 mi. to S-33-110 (McIntosh Rd) Left onto S-33-110; go 1.5 mi. to field entrance on the left.

- Sept. 5 & 23; Oct. 14; Nov. 25; Dec. 30; Jan. 13 & 27.
- Dove Hunting Only. 40 acres Call (864) 223-1307 for details.
- Must sign-in & out @ 1009 McIntosh Rd

## **WMA** PUBLIC DOVE FIELDS

#### **U.S. Army Corps of Engineers** - Parksville Field

1/4 mi. north of Parksville on Hwy 28. 22 acres.

- 1st season Saturdays Only Beginning Sept. 5
- 2nd & 3rd seasons Open Mon.- Sat. Call (864) 223-1307 for details.

#### U.S. Army Corp of Engineers - Plum Branch Fields

From Plum Branch take S-33-57 (Collier St) 2 mi. west, field on right in sharp-left curve. 30 acres.

- 1st season Saturdays Only Beginning Sept. 5
- 2nd & 3rd seasons Open Mon-Sat, Call (864) 223-1307 for details.

#### Newberry

**SCDOT McCullough Field** 

From I-26 North on Hwy 121 towards Whitmire 9.2 mi. Right on McCullough Rd., 0.7 mi. Field on right. 30 acres.

- Saturdays Only Beginning Sept 5. Dove Hunting Only.
- Call (803) 609-4522 for details.

#### **Belfast WMA**

From the intersection of US 76 (Wilson Rd) and SC 560 in Kinards go 5.9 miles southwest on SC 560; turn left onto SC 56. Go 3.9 miles; turn right at silver gate. Field is 0.5 mile ahead. 26 acres.

- Sept. 5, 12, 19, 26; Oct. 3; Nov. 28.
- 3rd season Open Mon Sat.
- Call (803) 609-4522 for details.

#### **Oconee**

#### S.C. Forestry Commission -Piedmont Forestry Center

From SC 130 north of Salem Turn Left on SC 11 & follow signs to nursery, 18 acres. Dove Hunting Only.

- 1st and 2nd seasons Saturdays Only Beginning Sept. 5
- 3rd season Closed.
- Call (864) 986-6249 for details.

#### **U.S. Forest Service - Long Creek Tract** In order to hunt, adults must have 1 or 2 youth age 17 or younger. From Westminster take Hwy 76 to Long Creek, take a left on Orchard Rd, proceed ¾ mi. to field on right. 20 acres.

- 1st season Saturdays only beginning Sept. 5
- 2nd season Open November 14, 21 Only
- 3rd season Closed.
- Call (864) 986-6249 for details.

#### U.S. Forest Service - Ross Mtn. Field

About 7 miles north of Walhalla on SC 28, Turn on Tunneltown Rd., Turn on Ross Mtn. Rd, Field on Both Sides of road, 35 acres.

- Open 1st, 2nd & 3rd seasons
- Saturdays Only Beginning Sept. 5
- Call (864) 986-6249 for details.

#### **Orangeburg**

#### \*Santee Cooper - Santee Cooper WMA

From Santee, Take Highway 6 east approximately 12 miles to Eutaw Springs. Left on Fred-Con Rd. for 0.3 miles. Left on Ferguson Landing Road for 0.3 miles Left at Santee Cooper WMA sign. Field is 0.3 miles from entrance. 35 acres. Entire WMA under Dove Area Regulations.

- Sept. 5 is Adult/Youth Hunt Only
- Sept. 12, 26; Nov. 14; Dec. 26
- Call (803) 609-7011 for details.

#### **Pickens**

#### SCDNR Property - Rifle Range

South of Pickens off Sec Rd 304 near SC Highway Dept. Bldg., 40 acres.

- Open 1st, 2nd & 3rd seasons
- Saturdays Only Beginning Sept. 5. **Dove Hunting Only**
- Call (864) 654-1671 ext. 19 for details.

#### Clemson University - Gravely WMA -Causey Tract

From SC 11 Go south on Sec Rd 112 at Cendy's Store, Turn east on Sec Rd 114 & Go 0.5 miles; 25 acres.

- Open 1st, 2nd & 3rd seasons
- Saturdays Only Beginning Sept 5.
- Call (864) 986-6249 for details.

#### SCDNR Property - Jocassee Gorges - Cane Creek Field

From intersection of SC 11 and Roy Jones Rd, go 2.2 miles west on Roy Jones Hwy, turn right on Granny Gear Rd. Go 0.2 miles and turn right on Cleo Chapman Hwy. Go 0.3 miles and turn left into Shooting Tree Entrance of Jocassee Gorges on Cane Creek Rd. Go 5 miles, field is beside road. 15 acres.

- Wednesday Only, Beginning Sept. 16
- Open 1st, 2nd and 3rd seasons
- Call (864) 868-0281 for details.

#### Saluda

#### **SCE&G Saluda River Field**

From the intersection of SC 34 (Main St) and SC 121 in Silverstreet go 3.4 miles southwest on SC 121; turn left onto Tosity Creek Rd. Go 0.8 mile, field on the right. 28 acres.

- 1st season Saturdays Only Beginning Sept. 5
- 2nd & 3rd seasons Open Mon-Sat.
- Call (803) 609-4522 for details.

#### **Spartanburg**

#### Santee Cooper

From intersection of US 176 & West Main St. (Sec. Hwy 227) approx. 2.5 miles W. of Pacolet, go 0.1 mile east on West Main St. and turn left on Goldmine Rd. (Sec. Hwy 108) for 4.3 mi. then turn right on Hatchet Dr. Field at end of road. 15 acres.

- 1st season Sept. 5, 12, 19, 26
- 2nd & 3rd seasons Open Mon. Sat.,
- Call (864) 427-5140 for details.

#### Sumter

#### S.C. Forestry Commission -Manchester State Forest

Directions from Wedgefield

#### \*Bland Field 1

Take Hwy 261 North 0.7 mi. to Bland entrance sign, turn right and follow dirt road to field. 50 acres.

- Sept. 5 is Adult/Youth Hunt Only
- 1st season Saturdays Only Beginning
- 2nd & 3rd seasons Open Mon. Sat. (Designated Fields and the general forest).
- Call (803) 609-7011 for details.

#### \*Tuomey Field A

Take SC 763 (Wedgefield Rd) 4 mi. to stop sign. Right on St. Paul Ch. Rd., go 3 mi. to field on right. 50 acres.

- 1st season Saturdays Only Beginning Sept. 5.
- 2nd & 3rd seasons Open Mon. Sat. (Designated Fields and the general forest).
- Call (803) 609-7011 for details.

#### Union

#### **SCDNR** - Thurmond Tract

From the intersection of SC Hwy 9 and SC Hwy 49 at Lockhart go 4.3 mi. north on SC Hwy 9 and the field is on the left (south) side of road. 15 acres.

- 1st season Saturdays Only Beginning Sept. 5.
- 2nd & 3rd seasons open Mon Sat.
- Call (864) 427-5140 for details.

## Sedalia (U.S. Forest Service)

From the intersection of SC 49 and Old Buncombe Rd (Sec Hwy 18) near Cross Keys, go 3.6 mi. east on Old Buncombe Rd and turn left on Sedalia Fire Tower Rd (Sec. Hwy 80) for 0.2 mi. and field is on left (northwest) side of road. 15 acres.

- Sept. 5 is Adult/Youth Only
- 1st season Saturdays Only Beginning Sept. 12.
- 2nd & 3rd seasons Open Mon Sat.
- Call (803) 321-2960 for details.

#### **Herbert (U.S. Forest Service)**

From the intersection of SC Hwy 215, SC Hwy 72 and Pinckney St.in Carlisle, go south on Pinckney St. which turns into Herbert Rd (Sec Hwy 37) for 5.6 miles; turn right at the intersection of St. Luke's Rd. (Sec Hwy 359). Parking area is under the power line off St. Luke's Rd, 40 acres.

- 1st season Saturdays Beginning Sept. 5.
- 2nd & 3rd seasons Open Mon Sat.
- Call (803) 321-2960 for details.

#### York

#### **SCDNR** - Draper Tract

3.5 miles E of McConnells on SC 322, Turn Right on Sec Rd 165 (Brattonsville Rd), Go .5 miles, Turn Right, 45 acres (two fields).

- 1st season Saturdays Only Beginning Sept. 5.
- 2nd & 3rd seasons Open Mon Sat.
- Call (864) 427-5140 for details.

#### York County - Worth Mountain WMA

From Hickory Grove at the intersection of SC Hwy 97 and SC Hwy 211, take Hwy 211 South approx. 4 miles and turn left on Scenic View Rd, go .75 miles and field is on right. 40 acres planted.

- 1st season Saturdays Only Beginning Sept. 5.
- 2nd & 3rd seasons Open Mon-Sat,
- Call (864) 427-5140 for details.

## SPECIAL ADULT/YOUTH DOVE HUNTS:

Eligibility for these hunts requires adults 21 years or older to bring 1 or 2 youths 15 years of age and younger. Youths 16 & 17 years of age may participate in the hunt with or without an accompanying adult. The following regulations also apply: (1) Adult must remain in the field and closely supervise participating youth at all times. (2) In parties of one adult and 2 youths, only one youth hunter may be handling a loaded firearm at any given time. (3) Adults are allowed to shoot. (4) Bag limit is 15 birds per participant. Birds harvested by individual hunters must be kept separate, and in no instance may an individual hunter harvest more than 15 birds.

Pre-registration is no longer required.

#### Charleston County Adult/Youth Hunt

#### **Botany Bay Plantation WMA**

September 5, 12, October. 10, November 14, January 16

Call (843) 869-2713 for details.

## Orangeburg County Adult/Youth Hunt

Santee Cooper - Santee Cooper WMA September 5

Call (803) 609-7011 for details.

#### Sumter County Adult/Youth Hunt

Manchester State Forest near Wedgefield Bland Tract - Field 1. September 5

• Call (803) 609-7010 for details.

#### **Union County Adult/Youth Hunt**

**Sedalia (U.S. Forest Service)** September 5

Call (803) 321-2960 for details.

#### York County Adult/Youth Hunt SCDNR - Draper WMA September 5

Call (864) 427-5140 for details.



## **WMA PUBLIC DOG TRAINING AREAS**



# Public Bird Dog Training Areas now available

The South Carolina Department of Natural Resources recently announced the opening of four Public Bird Dog Training Areas. On these areas, anyone with a valid hunting license and a Wildlife Management Area (WMA) permit can train bird dogs between

Sept. 15 and March 15 (excluding Sundays). Dog trainers may release and take pen-raised quail or pigeons for training purposes, only within the areas designated by posted signs reading "Bird Dog Training Area". Specific boundaries of the Bird Dog Training Area are delineated on maps within the kiosks located at the WMA parking areas and are well marked with signage.

- It is unlawful to take game by any means (other than released quail or pigeons) within the bird dog training areas, except during the lawful open seasons for such game.
- Participants in dog training may not possess any firearms or other equipment for taking game except handguns or shotguns with blank cartridges, or shotguns with number 8 shot or smaller may be used while training dogs using pen-raised quail or pigeons.
- All participants in bird dog training must wear a hat, coat or vest of solid visible international orange.
- Dog trainers using pen-raised quail must possess proof of purchase for the birds or other documentation that the quail are pen-raised.

## The Public Dog Training Areas now open in South Carolina are:

- The entirety of the Angelus WMA in Chesterfield County
- A Portion of the Cliff Pitts WMA in Laurens County
- A portion of the Edisto River WMA in Dorchester County
- A portion of the Landsford Canal WMA in Chester County









## **WILDLIFE MANAGEMENT AREAS**

## **WMA Program**

Through the cooperative effort of private landowners, the U. S. Forest Service and the SCDNR, Wildlife Management Areas (WMAs) are provided for the enjoyment of all wildlife enthusiasts. Funds generated from the sale of WMA permits enable the SCDNR to lease approximately 1.1 million acres of land for wildlife conservation and management.

Heritage Preserves are properties acquired by the SCDNR for the primary purpose of protecting habitat for rare and endangered species. Some heritage preserves offer game hunting opportunities and are included in the WMA Program. All persons using WMA lands are reminded that only US Forest Service lands and those areas marked by WMA signs are open to the public. Lands not posted with these signs are the property of private individuals, and landowner permission must be obtained.

General locations of the areas described below are shown on the map on page 94. For detailed maps showing these and other WMA lands, write WMA MAPS, SCDNR, P.O. Box 167, Columbia, SC, 29202, call 803-734-3886 or visit www.dnr.sc.gov/wma/maps.html. Reference map # from chart below.



WMA properties should be marked with these yellow and black signs.

## SOUTH CAROLINA **WILDLIFE MANAGEMENT AREA PROPERTIES**

Open dates for each season are listed in the Hunt Seasons section beginning on page 95 of this book.

Note: \* indicates an SCDNR Property.

WILDLIFE MANAGEMENT AREA	ACREAGE	MAP#	COUNTY	TELEPHONE
Aiken Gopher Tortoise Heritage Preserve*	1,782	3	Aiken	803-755-2265
Bear Island*	12,153	10	Colleton	843-844-8957
Belfast*	4,664	4	Laurens, Newberry	803-734-3898
Bonneau Ferry*	10,712	9	Berkeley	843-825-3387
Botany Bay Plantation	4,687	10	Charleston	843-869-2713
<b>Broad River Waterfowl Area</b>	640	4	Fairfield	864-427-5140
Canal	2,491	9	Berkeley	843-825-3387
Cartwheel Bay Heritage Preserve*	568	8	Horry	843-546-8119
Central Piedmont Hunt Unit	183,706	4, 5, 6	Cherokee, Chester, Fairfield, Lancaster, Laurens, Newberry, Spartanburg, Union, York	864-427-5140
Crackerneck	10,600	3	Aiken	803-725-3663
Delta South	2,174	4, 5	Union	864-427-5140
Ditch Pond Heritage Preserve*	285	3	Aiken, Barnwell	803-755-2265
Donnelley*	8,066	10	Colleton	843-844-8957
Draper*	806	5	York	864-427-5140
Dungannon Heritage Preserve*	730	9, 10	Charleston	843-546-8119
Edisto River*	1,394	10	Dorchester	843-844-8957
Fants Grove	7,444	1, 2	Anderson, Oconee, Pickens	864-654-1671
Forty Acre Rock*	2,965	4	Lancaster	803-419-9374
Francis Marion National Forest	260,480	9, 10	Berkeley, Charleston	843-825-3387
Great Pee Dee Heritage Preserve*	2,725	6, 7	Darlington	843-661-4766
Hamilton Ridge*	13, 281	10	Hampton	803-625-3569
Hatchery	2,400	9	Berkeley	843-825-3387
Henderson Heritage Preserve*	453	3	Aiken	803-734-4080
Hickory Top	1,105	7	Clarendon	803-609-7011
Keowee	4,930	1, 2	Pickens, Oconee	864-654-1671
Lewis Ocean Bay Heritage Preserve*	10,097	8	Horry	843-546-8119
Liberty Hill	7,876	4	Kershaw, Lancaster	843-661-4768
Little Pee Dee Heritage Preserve* Complex	10,444	8	Horry, Marion	843-546-8119
Longleaf Pine Heritage Preserve*	843	7	Lee	803-419-9374
Lynchburg Savanna Heritage Preserve*	291	7	Lee	803-419-9374
Manchester State Forest	23,135	7	Sumter	803-494-8196
Marsh*	8,660	8	Marion	843-661-4766
McBee*	1,221	6	Chesterfield	843-661-4766
McCalla	5,667	2	Abbeville	864-223-1307
Moultrie	9,773	9	Berkeley 843-8	
Mountain Hunt Unit	154,249	1	Greenville, Oconee, Pickens	864-654-1671

Open dates for each season are listed in the Hunt Seasons section beginning on page 95 of this book.

**Note:** \* indicates an SCDNR Property.

WILDLIFE MANAGEMENT AREA	ACREAGE	MAP#	COUNTY	TELEPHONE
Oak Lea	2,000	7	Clarendon	803-609-7011
Old Island Heritage Preserve*	400	10	Beaufort	843-546-8119
Palachucola*	6,757	10	Hampton, Jasper	803-625-3569
Parr Hydroelectric Project	4,400	4, 5	Fairfield, Newberry	803-609-6992
Pee Dee Station Site	2,701	8	Florence	843-661-4766
Rock Hill Blackjacks Heritage Preserve*	291	5	York	864-419-9374
Samworth*	1,588	9	Georgetown	843-546-8119
Sand Hills State Forest	46,838	5, 6, 7	Chesterfield, Darlington	843-661-4766
Santee Coastal*	23,776	9, 10	Charleston, Georgetown	843-546-8665
Santee Cooper	3,144	7	Orangeburg	803-609-7011
Santee Dam	575	7	Clarendon	803-609-7011
Santee Delta*	1,899	9	Georgetown	843-546-8665
South Fenwick	427	10	Colleton	843-844-8822
St. Helena Sound Heritage Preserve*	10,302	10	Beaufort	843-844-8822
Tillman Sand Ridge Heritage Preserve*	1,437	10	Jasper	803-625-3569
Turtle Island*	1,667	10	Jasper	803-625-3569
Victoria Bluff Heritage Preserve*	1,113	10	Beaufort	803-625-3569
Waccamaw River Heritage Preserve*	6,691	8	Horry	843-546-8119
Wateree River Heritage Preserve	3,674	7	Richland	803-609-4522
Webb*	5,866	10	Hampton	803-625-3569
Wee Tee	12,439	9, 10	Williamsburg, Georgetown	843-661-4766
Western Piedmont Hunt Unit	146,561	2, 3, 4	Abbeville, Edgefield, Greenwood, McCormick, Saluda	864-223-1307
Woodbury*	25,668	8	Marion	843-661-4766
Worth Mountain	1,643	5	York	864-427-5140

## THANKS TO LANDOWNERS

Landowners providing their land for public hunting and recreation are due much appreciation from the SCDNR and all outdoor enthusiasts. Without these lands, public hunting as provided in this state would be impossible. Sportsmen seeing the yellow and black diamond-shaped signs designating WMA boundaries should remember they are hunting as guests of the landowner and be respectful of this privilege.

US Forest Service	632,177
SC Department of Natural Resources	234,676
SC Forestry Commission	90,296
SC Public Service Authority (Santee Cooper)	24,949
Clemson University	11,265
Department of Energy	10,470
American Forest Management	16,929
SCPRT	7,571
Corps of Engineers (Thurmond Res.)	6,506
SC Electric & Gas Company	5,187
Timber-Lands L.P.	1,044
Plum Creek Marketing, Inc	4,808
Catch Mark Timber	3,245
TIAA Timberlands II (Hancock Forest Mgmt.)	4,617
American Timberland II	2,246
Georgia Power Company	2,814
George Family	4,753
SC Dept. of Commerce	1,675
SC Public Ser. Auth. (Pee Dee)	2,755
Corps of Engineers (Canal)	2,465
Knightwood (Hancock Forest Mgmt.)	476

Springland, Inc	1,856
Duke Energy Progress	1,036
SC Conf. Bd. Of Camps & Retreats	1,060
Duke Energy Carolinas	7,443
York County	
Jordan Properties	2,365
Duke Energy (ROWs)	1,200
Thomas Heirs LLC	
TNC	1,518
City of Walhalla	439
City of Clinton	276
Brown Family Partnership	205
Commission of Public Works (Greer)	100
William & Joab Lesesne	92
Vandiviere Properties LLC	655
John and Irene Blackmon	1,587
Blue Heron Timber LLC	594
Naturaland Trust	2,948
The Conservation Fund	3,101
TOTAL ACRES	1,099,057

## **WMA** REGULATIONS

#### **WMA Abuse**

Any person who damages, destroys or misuses WMA lands or improvements on them including, but not limited to, roads, vegetation, buildings, structures or fences, leaves refuse, trash or other debris on the property, or sets, makes or builds a fire (except in an area specially designated as a campfire area), operates a motor conveyance on areas or roads closed to operation, target practices, camps in areas except for designated campsites, disregards safety or restrictive postings as designated by the landowner or who otherwise abuses, damages, destroys or misuses wildlife management areas is guilty of a misdemeanor and, upon conviction, must be fined \$200 and be required to make restitution to the landowner in an amount determined by the court to be necessary to repair, rebuild, restore or clean up the property to its condition before the abuse occurred. A person who is convicted of damaging, destroying, abusing or misusing Wildlife Management Area land shall lose the privilege of entering WMA land for one vear (50-11-2210).

## **WMA Public Drawing Hunts**

\* All SCDNR WMA Public Drawing Hunts are subject to modifications or cancellation due to the COVID-19 response guidelines\*

The SCDNR offers a variety of WMA hunts through computerized drawings. Hunt fees range from \$5 to \$25 per hunter and must be submitted at the time of application. Applications are available at SCDNR offices statewide (write SCDNR Public Drawing Hunts, P.O. Box 167, Columbia, SC 29202 or visit our website at www.dnr.sc.gov/hunting/ drawhunts). A hunter's privilege to participate in a Wildlife Management Area lottery hunt may be revoked for the remainder of the hunt for any violation of law or WMA regulations (SC 50-11-2240).

TYPE OF	APPLICATION	
HUNT	OPENS	FEE
Deer (Multi-site , Unrestricted Multi-site & Webb Archery)	July 1 <sup>st</sup>	\$20 per applicant
Deer – Webb Gun Hunts	July 1st	\$25 per applicant
Waterfowl	September 1st	\$20 per applicant
Youth Only Waterfowl	September 1st	\$5 per youth
Quail	September 1st	\$5 per applicant
Turkey	Mid-January	\$5 per applicant
Youth Only Turkey	Mid-January	\$5 for youth

## General Regulations

- On all SCDNR-owned WMA lands the removal of artifacts or ecofacts (including arrowheads) from the surface or subsurface is prohibited except when approved by the State Historic Preservation Office and carried out in accordance with their guidelines.
- Statutes 50-11-2200 and 50-11-2210 authorize the promulgation of WMA regulations R123-40. See specific game zones for seasons.
- 2.1 Except as provided in these regulations, no person may hunt or take wildlife on areas designated by SCDNR as Wildlife Management Area (WMA) lands.
- 2.2 Entry onto WMA land is done wholly and completely at the risk of the individual. Neither the landowners nor the State of South Carolina nor SCDNR accepts any responsibility for acts, omissions, activities or conditions on these lands which cause or may cause personal injury or property damage.
- 2.3 Entry onto WMA land constitutes consent to an inspection and search of the person, game bag or creel.
- 2.4 No person may hunt or take wildlife on WMA land unless an individual is in possession of a valid South Carolina license; a valid WMA permit; and other applicable federal or state permits, stamps, or licenses.
- 2.5 No Sunday hunting is permitted on any WMA lands.
- 2.6 On all WMA lands, baiting or hunting over a baited area is prohibited. As used in this section, "bait" or "baiting" means the placing, depositing, exposing, distributing, or scattering of shelled, shucked, or unshucked corn, wheat, or other grain or other food stuffs to constitute an attraction, lure, or enticement to, on, or over any area. "Baited area" means an area where bait is directly or indirectly placed, deposited, exposed, distributed, or scattered and the area remains a baited area for ten (10) days following the complete removal of all bait. Salt/minerals are not considered bait. However, depositing a salt/mineral block on WMA land can constitute litter, therefore, only liquid formulations should be used.
- 2.7 On WMA lands construction or use of tree stands and temporary climbing devices is prohibited if the tree stand or temporary device is constructed by driving nails, screws or other devices into the tree; or the tree stand or temporary climbing device is constructed by wrapping wire around the tree. Other tree stands and temporary climbing devices are permitted provided they are not permanently affixed or embedded in the tree. All stands and temporary climbing devices must be removed by the end of deer hunting season.

- 2.8 On WMA lands any hunter younger than sixteen (16) years of age must be accompanied by an adult (21 years or older). Sight and voice contact must be maintained.
- 2.9 Notwithstanding any other provision of these regulations, the Department may permit special hunts on any day during the regular hunting season.
- 2.10 No person may release or attempt to release any animal onto WMA lands without approval from the Department. This regulation does not apply on designated Public Bird Dog Training Areas where pen raised quail and pigeons may be released.
- 2.11 While participating in a hunt on WMAs, no person may possess, consume or be under the influence of intoxicants, including beer, wine, liquor or drugs.
- 2.12 On WMA lands, during the designated statewide youth deer hunt day, only still hunting is allowed. The limit is two deer total, either sex, tags not required.
- 2.13 Taking or destroying timber, other forest products or cutting firewood on WMA lands without written permission from the landowner or his agents is prohibited. Users of WMA lands are prohibited from planting, attempting to plant, burning or otherwise attempting to manipulate crops, natural vegetation or openings without written permission from the landowner or his agent.
- 2.14 On WMA lands, hunting armadillos and coyotes at night is prohibited. Armadillos and coyotes may be hunted during any open season for game during daylight hours with no bag limit. Weapon(s) used to hunt armadillos and coyotes are limited to the weapon(s) that are allowed for the current open season on WMA.
- 2.15 On WMA lands during special designated hunts, a WMA may be closed to other public access.
- 2.16 Still hunting for hogs is permitted on WMAs during any open season for game during daylight hours with only the weapons allowed during the hunting season in progress unless otherwise prohibited. No hog may be transported alive from a WMA. Hogs may not be hunted at night. There is no bag limit on hogs. Hunters must wear a hat, coat, or vest of solid international orange while hog hunting. Buckshot is prohibited. During hog hunts with dogs, no still or stalk hunting is allowed and only handguns are permitted. No hog hunting with dogs is allowed except during special designated seasons. During firearms seasons for deer, hog hunters possessing big game weapons must possess licenses, permits, and tags applicable to deer hunting. Big game weapons include centerfire weapons, archery equipment with broad heads, shot larger than No. 2, and muzzle-loading shotguns (larger than 20 guage) and rifles/muskets (.36 caliber or greater).

2.17 – Unless otherwise specified, small game hunting seasons and bag limits are the same as Game Zone seasons and bag limits except no hunting before Sept. 1 or after Mar. 1. The season for hunting beavers on WMA lands shall be October 1 through March 1.

### Weapons

3.1 – On WMA lands hunters may use any shotgun, rifle, bow and arrow, crossbow or hand gun except specific weapons may be prohibited on certain hunts. Small game hunters may possess or use shotguns with shot no larger than No. 2 or .22 or smaller rimfire rifles/handguns or primitive muzzle-loading rifles/muskets of .40 caliber or smaller. Small game hunters may not possess or use buckshot, slugs or shot larger than No. 2. Blow guns, dart guns, drugged arrows or arrows with exploding tips are not permitted. Small game hunters using archery equipment must use small game tips on the arrows (judo points, bludgeon points, etc.).

3.2 – For Special Primitive Weapons Seasons, primitive weapons include bow and arrow, crossbow and muzzle-loading shotguns (20 gauge or larger) and rifles/muskets (.36 caliber or larger) with open or peep sights or scopes, which use black powder or a black powder substitute that does not contain nitro-cellulose or nitro-glycerin components as the propellant charge; there are no restrictions on ignition systems (e.g. Flintstone, percussion cap, shotgun primer, disk, electronic, etc.). During primitive weapons season, no revolving rifles are permitted. (Falconry Allowed).

**3.3 –** On WMA lands, big game hunters are not allowed to use armor-piercing, tracer, in-

cendiary, or full metal bullets or .22 or smaller rimfire. Shotguns with only buckshot or slugs are allowed. Buckshot is prohibited during still gun hunts for deer on WMA lands in Game Zones 3-4.

3.4 – On WMAs all firearms transported in vehicles must be unloaded and secured in a weapons case, or in the trunk of a vehicle or in a locked toolbox. On the Francis Marion Hunt Unit during deer hunts with dogs, loaded shotguns may be transported in vehicles. Any shotgun, centerfire rifle, rimfire rifle or pistol with a shell in the chamber, magazine or muzzleloader with a cap on the nipple or flintlock with powder in the flash pan is considered loaded.

**3.5** – No target practice is permitted on WMA lands except in specifically designated areas.

**3.6** – On WMA lands during gun hunts for deer or hogs there shall be no hunting or shooting from, on or across any road open to vehicle traffic. During any deer or hog hunt there shall be no open season for hunting on any designated recreational trail on U.S Forest Service or SC Public Service Authority property.

#### Deer

All deer must be tagged with a valid deer tag as prescribed by the department before the animal is moved from the point of kill (50-11-320).

**4.1** – On WMA lands with designated check stations, all deer bagged must be checked at a check station. Deer bagged too late for reporting one day must be reported the following day.

**4.2** – Unless otherwise specified by the Department, only antlered deer may be taken on all WMA lands. Deer with visible antlers of less than two (2) inches above the hairline are considered antlerless deer and must be tagged with an antlerless deer tag issued by the Department. A point is any projection at least one inch long and longer than wide at some location at least one inch from the tip of the projection.

4.3 – On WMA lands, man drives for deer are permitted between 10:00 a.m. and 2:00 p.m. only. A man drive is defined as an organized hunting technique involving two (2) or more individuals whereby an attempt is made to drive game animals from cover or habitat for the purpose of shooting, killing, or moving such animals toward other hunters. On WMA lands, drivers participating in man drives are prohibited from carrying or using weapons.

 On special mobility impaired and youth deer hunts sanctioned by the Department, participants may take two deer total, either sex.

4.4 – For all WMAs combined statewide, the limit for all seasons and methods combined is two deer per day, 5 deer total, no more than two antlered bucks, unless otherwise specified. Antlerless deer limit is two deer per day, unless otherwise specified. All antlerless deer must be tagged with an individual antlerless deer tag.

**4.5**–Individual Antlerless Deer Tags: Tags are valid in Game Zone 1 beginning Oct. 1 and in Game Zones 2, 3, and 4 beginning Sept. 15. For all WMAs combined a maximum of five (5) individual antlerless deer tags may be used in all Game Zones, except only three





Your hunting skills and harvest can be part of the solution for the problem of hunger in your community. Below are three ways you can help:

1. When you drop off your legally harvested deer at your processor, ask the processor if you can donate part or all of the meat to SC Hunters and Landowners for the Hungry. Our volunteers will make sure the meat gets delivered to an agency that will use it to feed the hungry in your community.

2. Connect on our website SCHuntersfortheHungry.com and simply make a donation to help offset our processor reimbursements. We are a 501(c)3 organization, so your donation is tax deductible and 100% of your donation goes exclusively to the accumulation and delivery of meat to the hungry in your area.

**3.** Become a volunteer with our organization. For more information contact us by :

E-mail: schuntersforthehungry@gmail.com Phone: Bob Williams 484-542-9158 Tim Sorrells 864-525-5072

HOGS ARE NO LONGER ACCEPTED



## **WMA** REGULATIONS

individual antlerless deer tags may be used in Game Zone 1.

- 4.6 All deer must be tagged immediately after harvest and before being moved from the point of kill and the tag must be validated as prescribed by the SCDNR. Tag must remain attached until the deer/carcass is quartered or received by a processor.
- 4.7 For WMAs designated as Quality Deer Management Areas, all antlered deer must have a minimum 4 points on one side or a minimum 12-inch inside antler spread except during designated special youth hunts. Inside antler spread is measured at a right angle to centerline of the skull at its widest point between the main beams.
- 4.8 On WMA lands, deer, hogs, or bear may not be hunted with a firearm within 300 yards of a residence.

#### Dogs

- 5.1 On all WMA lands, dogs may be used for small game hunting unless otherwise specified.
- 5.2 Dogs may be trained for squirrel, quail and rabbit hunting from Sept. 1 through Sept. 14 (no guns), except on designated Public Bird Dog Training Areas where bird dog training is allowed from September 15 to March 15 (Sundays excluded).
- 5.3 On WMA lands, dogs may be used for hunting foxes, raccoons, bobcats or opossums only between thirty (30) minutes after official sunset and thirty (30) minutes before official sunrise.
- 5.4 Unless otherwise specified, deer hunting with dogs on WMA lands is prohibited. The Department may permit deer hunting with dogs on WMA lands not located in Game Zones 1 & 2. For the purposes of tracking a wounded deer, a hunter may use one dog which is kept on a leash.
- 5.5 Dogs may be used to hunt bear on WMA lands in Game Zone 1 during the special party dog bear season.
- 5.6 On WMA lands, dogs may be used to hunt hogs only during special designated hog hunts with dogs.

#### Vehicles

All terrain vehicles are not allowed on any Heritage Preserve Reg. 123-203 D.1.

- 6.1 On all WMA lands, no hunter may shoot from a vehicle unless permitted by the department.
- 6.2 On WMA lands, motor-driven land conveyances must be operated only on designated roads or trails. Unless otherwise specified, roads or trails which are closed by barricades and/or signs, either permanently or temporarily, are off limits to motor-driven land conveyances.

**6.3** – A person may not obstruct, or cause to be obstructed travel routes on WMA lands.

## Visible Color Clothing

7.1 – On WMA lands during any gun and muzzleloader hunting season for deer, bear and hogs, all hunters, including small game hunters, must wear either a hat, coat, or vest of solid visible international orange. Archery hunters during archery only deer seasons and hunters for dove, turkey, ducks, geese and other migratory birds (including crows) are exempt from this requirement while hunting for those species.

50-11-365 - All users except hunters for dove, ducks, geese, and other migratory birds including crows must wear a hat, coat, or vest of solid international orange during any deer hunting season.

#### Camping

8.1 - Camping is not permitted on WMA lands except in designated camp sites.

#### Trapping

9.1 - Trapping on WMA lands is not permitted.

## Waterfowl & Dove Regulations

Dates, times, locations and regulations for hunts on designated Dove Management Areas (public dove fields) can be found beginning on page 82. Specific seasons, limits and regulations for waterfowl hunting can be found beginning on page 79.

- 10.1 Unless specially designated by the Department as a Wildlife Management Area for Waterfowl or a Wildlife Management Area for Dove, all Wildlife Management Areas are open during the regular season for hunting and taking of migratory birds except where restricted.
- 10.2 The Department may designate sections of Wildlife Management Areas and other lands and waters under the control of the Department as Designated Waterfowl Management Areas or Designated Dove Management Areas. All laws and regulations governing Wildlife Management Areas apply to these special areas. In addition, the Department may set special shooting hours, bag limits and methods of hunting and taking waterfowl and doves on those areas. All State and Federal migratory bird laws and regulations apply. Regulations pertaining to the use of Dove Management Areas will be filed annually.
- 10.3 On areas where blinds are not provided, only portable blinds which are removed at the conclusion of the hunt or temporary blinds of native vegetation may be used. Temporary blinds once vacated may be used by other hunters.
- 10.4 On Designated Waterfowl Areas, no species other than waterfowl may be taken during waterfowl hunts. On Designated Dove Man-

agement Areas no species other than doves may be taken during dove hunts. Only dove hunting is allowed at Lake Wallace WMA.

- 10.5 No fishing is permitted in any Category 1 Designated Waterfowl Management Area during scheduled waterfowl hunts.
- 10.6 The Bordeaux Work Center Area is closed to hunting except for special hunts as designated by the SCDNR.
- 10.7 Impoundments on Bear Island, Bonneau Ferry, Broad River, Donnelley, Samworth, Sandy Beach, Santee Coastal Reserve Santee Cooper, Wateree River and Santee Delta WMAs are closed to all public access during the period Nov. 1 until Feb. 8, except during special hunts designated by the Department. All public access during the period Feb. 9 until Oct. 31 is limited to designated areas. On Bear Island WMA, Matthews Canal is closed to all hunting from Nov. 1 - Feb. 15 beyond a point 0.8 mile from the confluence of Matthews Canal with the South Edisto River.
- 10.8 Potato Creek Hatchery Waterfowl Area is closed to public access and fishing one week prior to and two weeks after the Federal Waterfowl Season, except for scheduled waterfowl hunts. All hunters must enter and leave the Potato Creek Hatchery Waterfowl Area through the designated public landing on Secondary Road 260 and complete a data card and deposit card in receptacle prior to leaving the area. No airboats are allowed for hunting or fishing and no hunting from Secondary Road 260.
- 10.9 On Hatchery WMA, hunters must leave the area by 1 PM except on the last Sat. of waterfowl season when hunters may hunt until sunset. Each hunter is limited to 25 Federally-approved nontoxic shot shells per hunt. No airboats are allowed in the Hatchery WMA for hunting or fishing during the period Nov. 15 - Jan. 31. No fishing is allowed during scheduled waterfowl hunts.
- 10.10 On Crackerneck WMA waterfowl may be hunted only on Friday, Saturday and Thanksgiving Day within the regular migratory bird seasons and no hunting on Dec. 25; Fant's Grove WMA is open AM only on Wednesdays and Saturdays during the regular migratory bird seasons; Palachucola WMA, Tillman Sand Ridge WMA, Hamilton Ridge WMA and Webb WMA are open AM only for waterfowl hunting during the regular migratory bird seasons only on days when small game hunting is allowed and the full week of Thanksgiving.
- 10.11 Category I Designated Waterfowl Areas include Beaverdam, Bonneau Ferry, Broad River, Clemson, Sandy Beach, Santee Coastal Reserve, Samworth, Santee-Delta, Tibwin, Bear Island, Wateree River HP, and portions of Donnelley Wildlife Management Areas. Hunting in Category I Designated Waterfowl Areas is by special permit obtained through annual computer drawing.

10.12 - Category II Designated Waterfowl Areas include Biedler Impoundment, Carr Creek (bounded by Samworth WMA), Little Carr Creek (bounded by Samworth WMA), Lake Cunningham, Lake Blalock, Russell Creek, Monticello Reservoir, Parr Reservoir, Duncan Creek, Dunaway, Dungannon, Enoree River, Moultrie, Hatchery, Hickory Top, Hickory Top Greentree Reservoir, Lancaster Reservoir, Turtle Island, Little Pee Dee River HP Complex (including Ervin Dargan, Horace Tilghman), Great Pee Dee River HP, Potato Creek Hatchery, Sampson Island Unit (Bear Island), Tyger River, Marsh, Wee Tee, 40 Acre Rock, Waccamaw River Heritage Preserve, Ditch Pond, Santee Cooper, portions of Donnelley, and Woodbury Waterfowl Management Areas. Hunting on Category II Designated Waterfowl Areas is in accordance with scheduled dates and times.

10.13 – On Hickory Top WMA, public waterfowl hunting without a Wildlife Management Area (WMA) permit is allowed on all land and water below 76.8′. Waterfowl hunting at or above elevation 76.8′ requires a WMA permit. A WMA permit is required for waterfowl hunting in Hickory Top Greentree Reservoir.

10.14 – Designated Dove Management Areas include all dove management areas as published by the Department in the annual listing of WMA public dove fields and are subject to regulations filed annually.

10.15 – Hickory Top Greentree Reservoir is closed to hunting access Nov. 1 until Mar. 1, except for special hunts designated by SCDNR. All hunters must accurately complete a data card and deposit card in receptacle prior to leaving the area. Hunting hours are from 30 minutes before legal sunrise until 11:00 AM. Hunters may not enter the area prior to 5:00 AM on hunt days. No open season from roads or the dike system. Hunters may only use electric motors on boats.

10.16 – On all state-owned, US Forest Service and other federally-owned Category I and II Waterfowl Management Areas, each hunter is limited to 25 Federally-approved non-toxic shells per hunt.

10.17 – On Enoree River, Lake Blalock, Dunaway, Duncan Creek, Russell Creek and Tyger River Waterfowl Areas, data cards are required for hunter access during scheduled waterfowl hunts. Completed data cards must be returned daily upon leaving each of these areas. Hunters may not enter the areas prior to 5:00 AM on hunt days.

10.18 – Woodbury Waterfowl Management Area includes all SCDNR/owned property south of US Highway 378 and bounded on the west by the Great Pee Dee River and Bluff Road and to the east by the Little Pee Dee River except no waterfowl hunting allowed in the area known as Hass Pond that is bounded on all sides by Hass Pond Road.

10.19 - Donnelley WMA Category II Waterfowl Area is open Wednesday AM only during the Nov. through Jan. regular waterfowl season. The Category II area is defined as all wetlands east of Donnelley Drive and Blocker Run Road except those ares south of Blocker Run Road between Stocks Creek Road and the intersection of Mary's Island Road and the property boundary. No trailered boats, no electric or gas motors

allowed. No entry before 5:00 AM. All users must sign in and sign out at designated check stations. No hunting allowed from the dikes.

## **Amphibians & Reptiles**

11.1 – Taking of any amphibian or reptile, except the bullfrog, is prohibited on any Department owned Wildlife Management Areas without written permission of the Department.

## PROPERTY WATCH PROGRAM

For many years the agency has experienced sharp increases in the number of complaints and cases for trespassing and road hunting. We are also receiving an increasing amount of landowner complaints due to deer dogs interfering with still hunting or other activities. While many of these complaints arise out of conflicting hunting styles in limited areas, the majority of these complaints are the result of unethical hunting practices. The increasing number of these type incidents requiring a law enforcement response is growing at an alarming rate. It is unfortunate that hunters are facing off over these incidents. All hunters should be standing together in support for ethical hunting practices. Unethical and unthoughtful hunters are doing a great harm to the sport of hunting. While many complaints come from hunters, many are coming from non-hunting landowners and homeowners. Many nonhunting landowners and homeowners tolerate hunting, but may become avid "anti-hunters" after repetitive problems and confrontations with unethical or unthoughtful hunters. If this trend continues, the sport of hunting may well be effected in the long run.

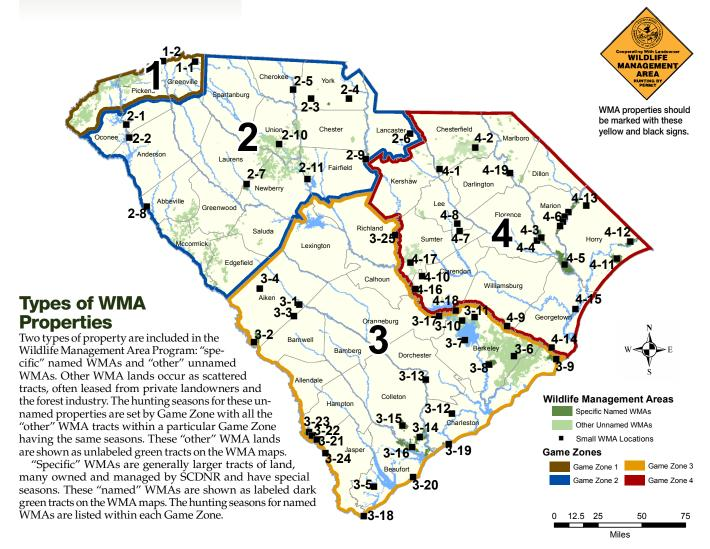
To aid the property owners and lease holders of South Carolina the Property Watch Program allows for immediate enforcement of trespassing cases without the land owner or lease holder heing present. For

being present. For more information or to enroll in the Property Watch Program contact 803-734-4002.





## ILDLIFE MANAGEMENT AREAS



#### Game Zone 1 Named WMAs

1-1	Glassy Mountain
	Archery/Chestnut
	Ridge

Caesars Head/ Jones Gap

#### Game Zone 2 Named WMAs

2-1	Keowee	2-6	Forty Acre Rock HI
2-2	Fant's Grove	2-7	Belfast
2-3	Draper	2-8	McCalla
2-4	Rock Hill	2-9	Liberty Hill
	Blackjacks HP	2-10	Delta
2-5	Worth Mountain	2-11	Broad River

For detailed maps showing all WMAs, contact your local SCDNR Wildlife Management Office (see page 6) or write: WMA Maps, P.O. Box 167, Columbia, SC 29202, 803-734-3886. Request by map number found on page 88-89.

New: To view and print WMA maps from the internet, go to www.dnr.sc.gov/wma/maps.html

#### Game Zone 3 Named WMAs

Gaine Zone 5 Nameu WMAS			
	Santee Coastal	3-18	Turtle Island
	Reserve	3-19	Botany Bay
k 3-10	Moultrie		Plantation HP
HP 3-11	Canal	3-20	Old Island HP
HP 3-12	Dungannon HP	3-21	Palachucola
ff HP 3-13	Edisto River WMA	3-22	Webb
ion NF 3-14	Bear Island	3-23	Hamilton Ridge
3-15	Donnelley	3-24	Tillman Sand
erry 3-16	St. Helena Sound HP		Ridge HP
3-17	Santee Cooper	3-25	Wateree River HP
	k 3-10 HP 3-11 HP 3-12 ff HP 3-13 rion NF 3-14 3-15 erry 3-16	Reserve  Res	Reserve 3-19 kk 3-10 Moultrie HP 3-11 Canal 3-20 HP 3-12 Dungannon HP 3-21 ff HP 3-13 Edisto River WMA 3-22 rion NF 3-14 Bear Island 3-23 3-15 Donnelley 3-24 erry 3-16 St. Helena Sound HP

3-6	Francis Marion NF	3-14	Bear Island	3-23	Hamilton Ridge	
3-7	Hatchery	3-15	Donnelley	3-24	Tillman Sand	
3-8	Bonneau Ferry	3-16	St. Helena Sound HP		Ridge HP	
		3-17	Santee Cooper	3-25	Wateree River HP	
Gan	ne Zone 4 Named V	VMAs	8			
<b>Gan</b> 4-1	ne Zone 4 Named V McBee		Longleaf Pine HP	4-14	Santee Delta	
4-1	McBee	4-7			Santee Delta Samworth	
4-1	McBee	4-7	Longleaf Pine HP	4-15		
4-1	McBee Sand Hills	4-7	Longleaf Pine HP Lynchburg	4-15 4-16	Samworth	

Woodbury 4-11 Lewis Ocean Bay HP 4-5 4-6 Little Pee Dee

4-12 Waccamaw River HP River HP

4-13 Cartwheel Bay HP

4-10 Oak Lea

**Forest** 4-18 Santee Dam

4-19 Great Pee Dee HP

Pee Dee Station Site

4-4

## **Game Zone 1 WMAs Only**

- Mountain Hunt Unit: Oconee, Pickens & Greenville counties
- Game Zone 1 consists of all properties north of the main line
  of the Norfolk Southern Railroad from the Georgia State line to
  South Carolina Highway 183 in Westminister, then north of SC
  Highway 183 to intersection of SC Highway 183 and the Norfolk
  So. Railroad main line in Greenville and then north of the main
  line of the Norfolk So. Railroad to the Spartanburg County line.
- All deer must be tagged with a valid deer tag as prescribed by the department before the animal is moved from the point of kill.
   Tag must remain attached until the deer/carcass is quartered or received by a processor. Processors see page 59.
- Statewide WMA limit for deer is two deer per day, 5 deer total, no more than two antlered deer, unless otherwise specified. Antlerless deer limit is two deer per day, unless otherwise specified. All antlerless deer must be tagged with individual anterless deer tag.
- Feral hogs and coyotes may be taken during all hunts. No hog hunting with dogs except during special hog hunts with dogs and party dog bear hunts.
- Individual antlerless deer tags are valid on WMA lands in Game Zone 1 starting Oct. 1. For all WMAs combined in Game Zones 1, only 3 individual antlerless deer tags may be used. Use of tags does not change the type of weapon allowed during specific seasons.

#### **SCDNR Offices**

#### Wildlife Office

311 Natural Resources Drive, Clemson, SC 29631, 864-654-1671

#### **Law Enforcement Office**

311 Natural Resources Drive, Clemson, SC 29631, 864-654-8266

AREA/		
METHODS	SEASONS	LIMITS
(INCLUE	<b>DEER — OTHER WMA</b> S DING US FOREST SERVICE LANDS	IN WMA)
Youth Deer Hunt Day	Jan. 2, (see pages 106-107 for WMAs)	2 deer total
Deer Primitive Weapons	Oct. 1-10	
Archery only	Oct. 17-30	Statewide WMA Limits
Still Gun Hunts	Oct. 12-16, Oct. 31-Jan. 1  No deer hunting on Long Creek Tracts (Oconee Co.) on or after Thanksgiving Day.	All Deer Must Be Tagged
	DEAD	

#### BEAR

- Tag required to take bear (see Bear on page 66).
- · No Sunday hunting for bear on WMA.
- Harvested bear must be reported by midnight on day of harvest to SCDNR at 864-986-6249 or 1-844-SC1-BEAR (1-844-721-2327) or www.dnr.sc.gov/scgamecheck

AREA/ METHODS	SEASONS	LIMITS
Still Hunt (No Dogs)	Oct. 17-23 • No sow with cubs, no bears 100 lbs or less	1 bear
Party Dog Hunts	<ul> <li>Oct. 24-30</li> <li>No sow with cubs, no bears 100 lbs or less</li> <li>Hogs allowed.</li> <li>All parties (maximum party size of 25) must register by application due Sept. 1. For application write SCDNR, 311 Natural Resources Dr., Clemson, SC 29631 or download at www.dnr.sc.gov/bearhunting. Groups hunting together are considered 1 party.</li> </ul>	5 bears per party
	HOG	
Hog Hunts (with dogs)	Jan. 2-Jan. 9, Mar. 20-27, Refer to reg. 2.16 on page 90.	No Limit
	SMALL GAME — OTHER WMAS	

- Refer to chart on page 68.
- No small game hunting on WMAs is allowed before Sept. 1 or after Mar. 1.
- Additional small game season restrictions may apply to specific WMAs.

#### **NAMED WMAS**

#### Caesars Head/Jones Gap WMA Greenville County

SC Dept. of Parks, Recreation and Tourism special permit required. See Game Zone 1 WMA map for more details.

## Glassy Mountain Archery Only Area — Chestnut Ridge Heritage Preserve (Greenville County)

Located on the southwest side of the South Pacolet River and west of the junction of the South Pacolet River and its main tributary creek as posted.

Deer	Oct 1 lon 1 Archem	Statewide
(no dogs)	Oct. 1-Jan. 1 Archery	WMA Limits

#### Long Creek Tract (Forest Service) Oconee County

Game Zone 1 seasons, except small game only between Thanksgiving Day and Mar. 1.



## **LDLIFE** MANAGEMENT AREAS

## **Game Zone 2 WMAs Only**

- Abbeville, Anderson, Chester, Cherokee, Edgefield, Fairfield, Greenwood, Lancaster, Laurens, McCormick, Newberry, Saluda, Spartanburg, Union, York counties & those portions of the counties of Greenville, Oconee & Pickens south of the Game Zone 1 line.
- All deer must be tagged with a valid deer tag as prescribed by the department before the animal is moved from the point of kill. Tag must remain attached until the deer/carcass is quartered or received by a processor. Processors see page 59.
- Statewide WMA limit for deer is two deer per day, 5 deer total, no more than two antlered deer, unless otherwise specified. Antlerless deer limit is two deer per day, unless otherwise specified. All anterless deer must be tagged with an individual anterless deer tag.
- Individual antlerless deer tags are valid on WMA lands in Game Zone 2 starting Sept. 15. For all WMAs combined in Game Zones 2-4, a maximum of 5 individual antlerless deer tags may be used. Use of tags does not change the type of weapon allowed during specific seasons.
- Feral hogs and coyotes may be taken during all hunts. No hog hunting with dogs except during special hog hunts with dogs.

#### SCDNR Offices

#### Wildlife Offices

311 Natural Resources Drive, Clemson, SC 29631, 864-654-1671; 2751 Highway 72 E., Abbeville, SC, 864-223-1307; 124 Wildlife Lane, Union, SC, 864-427-5140

#### Law Enforcement Office

311 Natural Resources Drive, Clemson, SC 29631, 864-654-8266; 2762 Wildlife Lane West Columbia, SC 29172, 803-755-1822; 510 Annie Alexander Ct., York, SC 29745

AREA/ METHODS	SEASONS	LIMITS
(INCLUE	<b>DEER - OTHER WMAs</b> DING US FOREST SERVICE LANDS	: IN WMA)
Youth Deer Hunt Day	Jan. 2 (see pages 106-107 for WMAs)	2 deer total
<b>Archery only</b>	Sept. 15-30	Statewide
Deer Primitive Weapons	Oct. 1-10	WMA Limits
Still Gun Hunts	Oct. 12-Jan. 1	All Deer Must Be Tagged
Hog Hunts (with dogs)	Jan. 2-9, Mar. 20-27, Refer to Reg. 2.16 on page 90.	No Limit
	SMALL GAME — OTHER WMAS	3

- Refer to WMA seasons in chart on page 68.
- No small game hunting on WMAs is allowed before Sept. 1 or after Mar. 1.
- · Additional small game season restrictions may apply to specific WMAs.

	AREA/ METHODS	SEASONS	LIMITS
--	------------------	---------	--------

#### **NAMED WMAs**

#### **Belfast WMA Laurens and Newberry Countie**

- Quality Deer Management Area.
- · Antlered deer must have a minimum 4 points on one side or a minimum 12" inside antler spread.
- Belfast WMA is closed to public access of all types from one half hour after sunset until one half hour before sunrise except for hunts regulated by SCDNR.
- Hunters may not enter the WMA prior to 5:00 AM on designated hunts.
- Public visitation is not allowed during scheduled deer or turkey hunts.
- Data/use cards are required for hunters, fishermen, and all other WMA users. Completed cards must be returned daily upon leaving the WMA.
- Turkey hunting by drawing only.

Deer Archery	Sept. 15-30	Statewide WMA Limits
Deer Still Gun Hunts	Still gun hunts by drawing only. See Draw Hunts on page 90.	WMA Public
Small Game	Nov. 26-Mar. 1 except no small game hunting on Jan. 2  • No fox squirrel hunting	WMA bag limits. Refer to chart on page 68.
<b>Broad River Wa</b>	terfowl Management Area, Fairfie	ld County
Deer Archery	Sept. 15-Oct. 31	Statewide WMA Limits
<b>Small Game</b>	Feb. 8-Mar. 1	Statewide Limits
Delta South WI	MA, Union County	
<b>Deer Archery</b>	Sept. 15-30	Statewide
Deer Still Gun Hunts	Nov. 4-Nov. 21 Wed. & Sat. Only	WMA Limits
<b>Small Game</b> (no fox squirrels)	Nov. 26 - Mar. 1	Statewide Limits
Draper WMA, Y	ork County	

· Data cards required for all hunter access. Completed data cards must be returned daily upon leaving.

Deer	Game Zone 2 WMA Seasons	Statewide WMA Limits
<b>Small Game</b>		
Quail	Dec. 5, 12, 16, 23 Jan. 2, 6, 9, 13 sunrise until 30 min. before official sunset	Statewide Limits
Rabbit	Jan. 16, 20, 23, 27, 30 Feb. 3, 6, 10, 13, 17, 20, 24, 27	Statewide Limits
Small Game other than Dove, Quail & Rabbit	<ul> <li>Regular Zone 2 seasons &amp; limits e before Sept. 1 or after Mar. 1.</li> <li>No Fox Squirrel Hunting.</li> </ul>	except no hunting

#### Fant's Grove WMA Oconee, Pickens & Anderson Counties

- Quality Deer Management Area
- Antlered deer must have a minimum 4 points on one side or a minimum 12-inch inside antler spread.
- No bear hunting.

Deer Archery	Oct. 15-Dec. 22	Statewide WMA Limits
Small Game	<ul> <li>WMA seasons and limits except in Archery Deer Hunts (Oct. 15-Dec. hunt (Oct. 3).</li> <li>No hog hunting with dogs.</li> <li>Dove hunting allowed on designated in Raccoon and Opossum hunting allowed on We only during federal waterfowl seasons.</li> <li>Refer to WMA seasons in chart or</li> </ul>	22) and Youth sed Dove Fields. Illowed at night. d. and Sat. AM son.

AREA/	SEASONS	LIMITS
METHODS	SEASONS	LIMITS
Keowee WMA Oconee & Pickens Counties		

- Quality Deer Management Area
- · Antlered deer must have a minimum 4 points on one side or a minimum 12-inch inside antler spread.
- · No bear hunting.

Deer Archery	Oct. 15-Dec. 22	Statewide WMA Limits
Small Game	<ul> <li>WMA seasons &amp; limits except not Archery Deer Hunts Oct. 15-Dec. hunting with dogs.</li> <li>Shotguns only north of Highway 12 Keowee arm of Lake Hartwell and 291. All other areas archery only.</li> <li>Raccoon and Opossum hunting a</li> <li>Refer to WMA seasons in chart or</li> </ul>	22 and no hog 23, west of the west of Highway illowed at night.

#### Liberty Hill WMA Lancaster County

- · Quality Deer Management Area
- Antlered deer must have at least 4 points on 1 side or a minimum 12-inch inside antler spread.
- · All visitors must sign in and out at kiosks
- No ATVs

Deer Archery	Sept. 15-30	Statewide WMA Limits
<b>Deer Primitive Weapons</b>	Oct. 1-10	Statewide WMA Limits
Deer Still Gun Hunts	Oct. 12-Jan. 1	Statewide WMA Limits
Small Game (includes raccoon and opossum)	WMA seasons and limits. Refer to chart on page 68.  No fox squirrel hunting.	Statewide WMA Limits

#### McCalla WMA Abbeville County

- · Quality Deer Management Area.
- Antlered deer must have at least 4 points on one side or a minimum 12-inch inside antler spread.

Deer	Game Zone 2 WMA Seasons	Statewide WMA Limits
Small Game	WMA seasons and limits. Refer to ch	art on page 68.
Hog Hunts (with dogs)	Jan. 2-9, Mar. 20-27, Refer to Reg. 2.16 on page 90.	No Limit
Rock Hill Blackjacks HP WMA York County		
Archery	Sept. 15-Jan. 1	Statewide WMA Limits
Small Game	Small game hunting is not allowed.	
Worth Mountain WMA York County		

- Quality Deer Management Area
- Antlered deer must have 4 points on one side or a minimum 12-inch inside antler spread.
- · All visitors must sign in and out at kiosks

Deer	Game Zone 2 WMA Seasons	Statewide WMA Limits
Small Game	Zone 2 seasons and limits. Refer to chart on page 68.	WMA seasons in
40 Acre Rock HP WMA Lancaster County		
Deer	Game Zone 2 WMA Seasons	Statewide WMA Limits

**Small Game** WMA seasons and limits. Refer to chart on page 68.

· No fox squirrel hunting

## Game Zone 3 WMAs Only

- Aiken, Allendale, Bamberg, Barnwell, Beaufort, Berkeley, Calhoun, Charleston, Colleton, Dorchester, Hampton, Jasper, Lexington, Orangeburg & Richland counties.
- All deer must be tagged with a valid deer tag as prescribed by the department before the animal is moved from the point of kill. Tag must remain attached until the deer/carcass is quartered or received by a processor. Processors see page 59.
- Statewide WMA limit for deer is two deer per day, 5 deer total, no more than two antlered deer, unless otherwise specified. Antlerless deer limit is two deer per day, unless otherwise specified. All antlerless deer must be tagged with an individual anterless deer tag.
- Individual antlerless deer tags are valid on WMA lands in Game Zone 3 starting September 15. For all WMAs combined in Game Zone 2-4, a maximum of 5 individual antlerless deer tags may be used. Individual antlerless deer tags not valid on deer hunts with dogs.
- Feral hogs and coyotes may be taken during all hunts. No hog hunting with dogs except during special hog hunts with dogs.

#### SCDNR Offices

#### Wildlife Offices

1000 Assembly Street, Columbia, SC, 803-734-3886 305 Black Oak Road, Bonneau, SC, 843-825-3387 585 Donnelley Drive, Highway 17, Green Pond, SC, 843-844-8957 Webb Center, 1282 Webb Avenue, Garnett SC, 803-625-3569 New Ellenton, SC, 803-725-3663 Francis Marion Hunt Unit, 843-825-3387 Dungannon HP WMA, 843-844-8957

#### **Law Enforcement Offices**

2762 Wildlife Lane, West Columbia, SC, 803-755-1822 217 Ft. Johnson Road, Charleston, SC, 843-953-9307

,,		
AREA/ METHODS	SEASONS	LIMITS
	OTHER WMAs	
Youth Deer Hunt Day	Jan. 2 (see pages 106-107 for WMAs)	2 deer total
<b>Deer Archery</b>	Sept. 15-30	Statewide
Deer Still Gun Hunts	Oct. 1-Jan. 1	WMA Limits All Deer Must Be Tagged
Small Game	Refer to WMA seasons in chart on pa	age 68.

#### **NAMED WMAs**

Aiken Gopher Tortoise Heritage Preserve WMA Aiken County			
<b>Deer Archery</b>	Sept. 15-30	Statewide	
Deer Still Gun Hunts	Oct. 1-Jan. 1	WMA Limits	
No buckshot or dogs allowed.			
<ul> <li>All reptiles and amphibians are protected.</li> </ul>			

Nov. 26-Mar. 1 Statewide **Small Game**  No fox squirrel hunting. Limits

## **WILDLIFE MANAGEMENT AREAS**

METHODS	SEASONS	LIMITS	
Bear Island WMA Colleton County			
<ul> <li>All hunters must sign in and out at the Bear Island check station</li> <li>Hunting in designated areas only.</li> <li>Campground closes Nov. 2</li> </ul>			
Archery	Oct. 1-10	Statewide WMA Limits	
Gun Hunts (rifles only)	Still gun hunts by drawing only. See Very Hunts on page 90.	WMA Public Lot-	
Hog Hunts (with Dogs)	Mar. 4-6 Refer to Reg. 2.16 on page 90. Gate opens at 5:00 AM	No Limit	
Small Game (including raccoon and opossum)	Feb. 8 – Mar. 1 No fox squirrel hunting	Statewide Limits	
Bonneau Ferry WMA Berkeley County			
• Adult Wouth side A approach to youth 17 and younger who must be			

- Adult/Youth side A open only to youth 17 and younger who must be accompanied by only one adult 21 years of age or older. Youth hunters must carry a firearm and hunt. Adults with youth hunters may also carry a firearm and hunt. Includes all big game and small game hunts.
- Data/use cards are required for hunters, fishermen, and all other WMA users. Completed cards must be returned daily upon leaving the WMA.
- Hunted areas are closed to general public access during scheduled deer, turkey and waterfowl hunts.
- Hunting access by boat is prohibited.
- Hunters may not enter WMA before 5:00 AM.

<b>Deer Archery</b> (Side B)	Sept. 15-30	
Deer Still Gun Hunts (Side B)	No open season except for hunters selected by computer drawing. Oct. 8-10, 15-17, 22-24, 29-31 Nov. 5-7, 12-14, 19-21 Nov. 30-Dec. 2, Dec. 7-9, 14-16, 21-23, 28-30	Statewide WMA Limits
Deer Still Gun Hunts: Adult/Youth Only (Side A)	Sept. 16-Nov. 21, Dec. 2-19 (Wed., Fri., Sat. only) and Nov. 23-28, Dec. 21-Jan. 1	
Small Game (including raccoon and opossum) (Sides A & B)	Jan. 2-Mar. 1  • No fox squirrel or fox hunting.	Statewide Limits

#### **Botany Bay Plantation HP WMA Charleston County**

- Quality Deer Management Area
- Antlered deer must have a minimum 4 points on one side or a minimum 12" inside antler spread.
- All hunters, fishermen and visitors must obtain a day use pass, fill
  out the requested information and follow all instructions on the pass.
- Hunting access by boat is prohibited.

	,	
Deer Archery	Sept. 15-Oct. 10, Nov. 23-28, Dec. 21-26	Statewide WMA Limits
Deer Still Gun Hunts	Still gun hunts by drawing only. See \ Draw Hunts on page 90.	WMA Public
Other Small Game (including raccoon and opossum)	Jan. 2-Feb. 27 (Wed. thru Sat. only)  No fox squirrel hunting	Statewide Limits
Dove	Designated fields on certain days. Se Fields List pg 82-85.	ee Public Dove

AREA/ METHODS	SEASONS	LIMITS
Canal WMA Berkeley County		
Dove	Designated fields on certain days. See Public Dove Fields List pg 82-85.	
Quail Only	See WMA Seasons in chart on page 68.	Statewide Limits
Crackerneck WMA Aiken County		

- Quality Deer Management Area
- Antlered deer must have at least 4 points on one side or a minimum 12-inch inside antler spread.

Deer Archery	Oct. 2-3	Statewide WMA Limits
Deer Primitive Weapons	Oct. 9-10	Statewide WMA Limits
Deer Still Gun Hunts	Oct. 16-17, 23-24, 30-31, Nov. 6-7, 13-14, 20-21, 26-28, Dec. 4-5,11-12, 18-19, 26	Statewide WMA Limits.

Gun hunts on Fri., Sat. & Thanksgiving Day only during this period. Oct. 16-Jan. 1. Closed on Dec. 25.

- All individuals must sign in and out at gate.
- · No buckshot or dogs allowed.
- Scouting days (no firearms or archery equipment) on Saturdays only during Sept., Mar. and May. Gate opens at 6:00 AM and closes at 8:00 PM.
- On deer hunt days, gate opens as follows: Oct., 4:30 AM-8:30 PM; Nov.-Dec., 4:30 AM-7:30 PM. For party dog hunts for hogs in Jan. & Feb., gate will be open from 5:30 AM-7:00 PM.

Hog Hunts	Jan. 1, 8, 15, 22, 29, Feb. 5, 12, 19, 26	No Limit
(with Dogs)	Refer to Reg. 2.16 on page 90.  Handguns only.	NO LITTIE
	r iai iagai ie e iij.	

#### Small Game except raccoon and opossum

Fri., Sat. & Thanksgiving Day ONLY during regular Game Zone 3 seasons, except no hunting before Oct. 16-Feb. 26. Game Zone 3 limits.

- All individuals must sign in and out at gate.
- Bobcats, foxes, otters and fox squirrels may not be hunted.
- During hunts, gate hours will be as follows: Oct., 4:30 AM-8:30 PM;
   Nov. Dec., 4:30 AM-7:30 PM; Jan. Feb., 5:30 AM-7:00 PM.

#### Raccoon & Opossum

Oct. 17-Dec. 26 Sat. nights only;

Jan. 1-Feb. 27 Fri. & Sat. nights only

Raccoons - 3 per party per night. Opossum no limit.

- All individuals must sign in and out at gate.
- Hunt hours are as follows: 1 hour after official sunset to midnight.
   Hunters must exit gate by 1:00 AM.

Ditch Pond Heritage Preserve WMA Aiken/Barnwell County		
Deer Archery Only	Sept. 15-Jan. 1	Statewide WMA Limits
Small Game (including raccoon and opossum)	Nov. 26-Mar. 1 • No fox squirrel hunting	Statewide Limits

AREA/ METHODS	SEASONS	LIMITS		
Donnelley WMA Colleton County				
	sign in and out at the check station.			
	signated areas only.			
-	en at 4:00 AM for deer hunts.			
•	ested must be checked at the check s	tation		
, and the second		Statewide		
Deer Archery	Sept. 15-30	WMA Limits		
Deer Still	Still gun hunts by drawing only. See \	WMA Public Lot-		
Gun Hunts	tery Hunts on page 90.			
	Mar. 4-6			
Hog Hunts	Refer to Reg. 2.16 on page 90.	No Limit		
(with Dogs)	Gate opens at 5:00 AM			
_	Designated fields on certain days. Se	ee Public Dove		
Dove	Fields List pg 82-85.	oo i abiio bovo		
Small Game	Nov. 26-Mar. 1			
(including		Statewide Limits		
raccoon and	Gates will open at 6:00 am.	Statewide Little		
opossum)	No fox squirrel hunting			
Dungannon He	ritage Preserve WMA Charleston C			
Deer Archery	Sept. 15-Jan. 1	Statewide		
	·	WMA Limits		
Small Game (including	Nov. 26-Jan. 30			
raccoon and	No fox squirrel hunting	Statewide Limits		
opossum)	- No lox squire nunting			
	MA Dorchester County			
	Sept. 15-Oct. 10			
Deer Still		Statewide		
Gun Hunts	Oct. 12-Jan. 1	WMA Limits		
Raccoon &	Defeate chart on page 60	Statewide Limits		
Opossum	Refer to chart on page 68.	Statewide Limits		
Other Small	Nov. 26-Mar. 1	Statewide Limits		
Game	No fox squirrel hunting			
	Hunt Unit, Berkeley & Charleston			
	se area (in Wambaw) is closed to hun	ting except for		
special hunts.				
	n hunts for deer, there shall be no hun	ting or shooting		
	cross any road open to vehicle traffic.	"0"		
All deer harvested must be checked in. See WMA map #9 for a list of				
check stations. If check station is closed, deer may be checked in by				
calling 843-825-3387 between 9:00 AM - 4:00 PM Mon Fri.				
No buckshot is allowed on still gun hunts.     Chatgung and hugledest ask during dog drive bursts.				
<ul> <li>Shotguns and buckshot only during dog drive hunts.</li> <li>On either-sex deer hunts with dogs, all deer must be checked in by 1</li> </ul>				
<ul> <li>On either-sex hour after lega</li> </ul>		е спескеа іп ву 1		
		a bunta		
<ul> <li>No still gun or archery hunting during deer dog drive hunts.</li> </ul>				

- No still gun or archery hunting during deer dog drive hunts.
  On youth deer hunts, only youths 17 and younger may carry a gun and must be accompanied by an adult 21 years old or older.

Hog Hunts with dogs: Francis Marion National Forest			
All Hunt Units	Mar. 15-20, May 17-22	No Limit	
	Refer to Reg. 2.16 on page 90.		
Still hog hunts no dogs: Francis Marion National Forest			
All Hunt Units	Mar. 1-6, Refer to reg. 2.16 on page 90. No Buckshot.	No Limit	
	1.0		

AREA/ METHODS	SEASONS	LIMITS		
	Francis Marion National Forest			
Deer Archery				
Deer Still	Oct. 12-Jan. 1			
Gun Hunts	No still hunting during scheduled dog drive hunts.	Statewide WMA Limits		
Deer Dog Drive Hunt	Nov. 7, Dec. 5 buck only  No still hunting and no rifles.	All Deer Must Be Tagged		
Youth Only	Nov. 14			
Dog Hunt Northampton \	l WMA Francis Marion National Fores	st		
<b>Deer Archery</b>	Sept. 15-Oct. 10			
Deer Still	Oct. 12-Jan. 1 (No still hunting dur-			
Gun Hunts	ing scheduled dog drive hunts).			
	Sept. 26, Oct. 7-8, Nov. 27, Dec. 29			
	buck only	Statewide		
Deer Dog	Dec. 12 either sex hunters may use one (1) Individual Antlerless Deer Tag.	WMA Limits		
Drive Hunt	All deer must be checked at Huger, Handy Mart in Macedonia, Honey Hill Lookout Tower, Kangaroo in Jamestown, or Alvin One Stop on Dec. 12 only.	All Deer Must Be Tagged		
Youth Only	·			
Dog Hunt	Nov. 28			
	rancis Marion National Forest			
Deer Archery	Sept. 15-Oct. 10			
Deer Still Gun Hunts	Oct. 12- Jan. 1 (No still hunting during scheduled dog drive hunts.)			
Guirriums	Sept. 11-12, Oct. 21-22,			
	Dec. 4 buck only			
	Dec. 12 either sex hunters may use one (1) Individual Antlerless Deer Tag.	Statewide WMA Limits		
Deer Dog Drive Hunt	All deer must be checked at Alvin	All Deer Must		
Division in the state of the st	One Stop, Huger, Handy Mart in Macedonia, Honey Hill Lookout Tower, or Kangaroo in Jamestown on Dec. 12.	Be Tagged		
Youth Only	Oct. 17			
Dog Hunt Wambaw WMA	   Francis Marion National Forest	_		
Seewee	Transis marion national rolest			
Special Use	0			
Area (no dogs)	Sept. 15-Jan. 1			
<b>Archery Only</b>				
Deer Archery				
Deer Still	Oct. 12-Jan. 1 (No still hunting during scheduled dog drive hunts.) No			
Gun Hunts	buckshot.			
	Sept. 25, Oct. 10, Nov. 18-19, Dec. 26, 28 buck only	Statewide		
	Dec. 12 either sex hunters may use	WMA Limits		
	one (1) Individual Antlerless Deer Tag.	All Deer Must		
	<ul> <li>No deer hunting with dogs east of</li> </ul>	Be Tagged		
Deer Dog	HWY 17.			
Drive Hunt	<ul> <li>All deer must be checked at Handy Mart in Macedonia, Huger,</li> </ul>			
	Kangaroo in Jamestown, Alvin One Stop or Honey Hill Lookout			
	Tower only on			
Vouth Only	Dec. 12			
Youth Only Dog Hunt	Nov. 21			
- 3				

## **ILDLIFE MANAGEMENT AREAS**

AREA/ METHODS	SEASONS	LIMITS
Waterhorn WM	A Francis Marion National Forest	
Deer Archery Only	Sept. 15-Oct. 10	
Deer Primitive Weapons	Oct. 12-20	Statewide WMA Limits All Deer Must
Deer Still Gun Hunts	Nov. 6-Jan. 1 (Fridays and Saturdays only)	Be Tagged

#### **Small Game: Francis Marion Hunt Unit**

- Refer to WMA seasons in chart on page 68.
- Dogs are allowed during small game gun season only.
- Closed during scheduled deer hunting periods on Waterhorn and when dogs are used for deer on Wambaw, Northampton, Hellhole and Santee WMAs.
- · No fox or coyote hunting with dogs on the Francis Marion NF.

#### Hamilton Ridge WMA Hampton County

- Quality Deer Management Area
- Antlered deer must have a minimum 4 points on one side or a minimum 12" inside antler spread.
- Data cards/use cards are required for hunters, fishermen and all other WMA users. Completed cards must be returned daily upon leaving Hamilton Ridge WMA.
- No ATVs allowed on area.
- Hunters may camp at designated camp ground one day prior to and during deer, hog and turkey hunts.

daning door, in	og and turkey nums.		
Deer Archery	Sept. 15-Oct. 10	Statewide WMA Limits	
Deer Still Gun Hunts	Still gun hunts by drawing only. See WMA Public Lottery Hunts on page 90.		
Hog Hunts (with Dogs)	Aug. 27-29, Mar. 4-6, May 13-15, June 24-26. July 22-24. See Reg. 2.16 on page 90.	No Limit	
Quail	Jan. 9, 13, 23, 27, Feb. 3, 6, 17, 20. Shooting hours end 30 minutes prior to official sunset	Statewide Limits	
Other Small Game	Nov. 26-28, Dec. 15-Mar. 1  • No fox squirrel hunting	Statewide Limits	
Raccoon & Opossum	On Saturdays prior to Dec 15		
<b>Hatchery WMA</b>	Berkeley County		
Deer Archery	No deer hunting with dogs. Sept. 15-Jan. 1 Hatchery is closed to fishing each Saturday morning during waterfowl season and all day the last Saturday of waterfowl season.	Statewide WMA Limits	
Henderson Hei	ritage Preserve WMA Aiken County	7	
Deer Archery Only	Sept. 15-Jan. 1	Statewide WMA Limits	
<ul> <li>No Small Car</li> </ul>	na I luntina		

## No Small Game Hunting

#### Moultrie Hunt Unit Berkeley County

- No hunting or shooting within 50 feet of the center of any road during gun hunts for deer except for SCDNR draw youth hunts.
- All deer harvested must be checked in. See WMA map #9 for a list of check stations.

•	ILAO		
	AREA/ METHODS	SEASONS	LIMITS
	Bluefield WMA	: Adult/Youth area only Moultrie Hւ	ınt Unit
	adult at least 2	routh 17 years of age or younger acco 21 years of age. Youth hunters must ca nay also carry a firearm and hunt.	
	Deer Still Gun Hunts (no buckshot)	Sept. 16-Dec. 30 (Wed. & Sat. only) Open only to youth 17 years of age or younger accompanied by an adult at least 21 years of age. Youth hunters must carry a firearm and hunt. Adults may also carry a	Statewide WMA Limits

firearm and hunt. **Small Game** Refer to chart on page 68. (including No fox squirrel hunting. Statewide Limits raccoon and No small game hunting during opossum) scheduled deer hunts. Greenfield WMA Moultrie Hunt Unit **Deer Still** Statewide Sept. 15-Jan. 1

**WMA Limits** 

**WMA Limits** 

(including raccoon and opossum)	Nov. 26-Mar. 1  No fox squirrel hunting	Statewide Limits
North Dike WM	A Moultrie Hunt Unit	
Deer Still Gun Hunts	Sept. 15-Oct. 15	Statewide WMA Limits
Small Game (including raccoon and opossum)	Jan. 2-Mar. 1	Statewide Limits

Sandy Beach Waterfowl Area open for raccoon hunting Feb. 1-Mar. 1

Porcher & Hall WMA except Cross Station Special Use Area Moultrie Hunt Unit			
Deer Archery	Sept. 15-Jan. 1	Statewide WMA Limits	
Small Game (including raccoon and opossum)	Jan. 2-Mar. 1 shotguns only  No fox squirrel hunting.	Statewide Limits	
Old Island HP WMA Beaufort County			
Deer Archery	Sept. 15-Jan. 1	Statewide WMA Limits	

#### Palachucola WMA Hampton & Jasper Counties

Quality Deer Management Area.

**Gun Hunts** 

Small Game

- Antlered deer must have a minimum 4 points on one side or a minimum 12" inside antler spread.
- Data cards/use cards are required for hunters, fishermen and all other WMA users. Completed cards must be returned daily upon leaving Palachucola WMA.
- All deer must be checked at check station.
- Hunters may camp at Palachucola camping area one night prior to and during deer, hog and turkey hunts only.

Deer Archery	Sept. 15-Oct. 10	Statewide WMA Limits	
Deer Still Gun Hunts	Still gun hunts by drawing only. See WMA Public Lottery Hunt on page 90.		
Dove	Designated fields on certain days. See Public Dove Fields List on pages 82-85		
Hog Hunts (with Dogs)	Aug. 27-29, Mar. 4-6, May 13-15, June 24-26, July 22-24 See Reg. 2.16 on page 90.	No Limit	
Quail	Jan. 9, 13, 23, 27, Feb. 3, 6, 17, 20 • Shooting hours end 30 minutes prior to official sunset	Statewide Limits	

AREA/ METHODS	SEASONS	LIMITS	
Other Small Game	Nov. 26-28, Dec. 15-Mar. 1  • No fox squirrel hunting	Statewide Limits	
Raccoon & Opossum	Oct. 13, 17, 20, 24, 27, 31, Nov. 3, 7, 10, 14, 17, 21, 23-28, Dec. 1, 5, 8, 12 Dec. 15-Mar. 1  On Saturdays prior to Dec. 15, hunters may not enter the WMA prior to 1 hour after official sunset.	Statewide Limits	
Santee Coasta	WMA Charleston County		
Hunting is allo	owed on the mainland only.		
Deer Archery	Sept. 15-Jan. 1	Statewide WMA Limits	
Hog Hunts (with Dogs)	Mar. 8-13 Refer to Reg. 2.16 on page 90.	No Limit	
Small Game (including raccoon and opossum)	Nov. 26-Mar. 1  No fox squirrel hunting	Statewide Limits	
Santee Cooper WMA Orangeburg County			
Quality Deer Management Area			

- Quality Deer Management Area
- Antlered deer must have minimum 4 points on one side, or a minimum 12 inch inside antler spread.
- Campground is open during scheduled deer hunts.
- Hunters limited to 2 deer/tree stands which must contain label with hunter's name and address. No deer stand can be placed on WMA prior to Sept. 1

<b>Deer Archery</b>	Sept. 15-Oct. 31	Statewide
Deer Primitive Weapons	Nov. 2-23	WMA Limits
Dove	Designated fields on certain days. Se Fields List on pages 82-85	ee Public Dove
Small Game (including raccoon and opossum)	Nov. 26-Mar.1  • No fox squirrel hunting	Statewide Limits
South Fenwick	Island Colleton County	

- Deer Hunting by permit only.
- Primitive camping allowed by permit, which may be obtained at McKenzie Field Station, Bennetts Point, 843-844-8822

0.11.1	LUBWAA	 10 11 1	
Deer Archery	Oct. 1-10		Statewide WMA Limits

St. Helena Sound HP WMA Beaufort and Colleton Counties
Hunting and camping by special permit which may be obtained at
McKenzie Field Station, Bennetts Point, 843-844-8822. Camping Otter
Island Only.

## Ashe, Beet, Warren, Big, Otter, North & South Williman Islands and Buzzard Island

Deer Archery	Sept. 15-Jan. 1	Statewide WMA Limits

#### Tillman Sand Ridge HP WMA Jasper County

• All reptiles and amphibians are protected.

Deer Archery	Sept. 15-Jan. 1	Statewide WMA Limits
Small Game (including raccoon and opossum)	Nov. 26-Mar. 1  No fox squirrel hunting	Statewide Limits

#### Turtle Island WMA Jasper County

- Waterfowl hunting is open on Wed. & Sat. during the waterfowl season.
- Marsh hen hunting is open during the marsh hen season.
- Other small game hunting is closed.
- Deer hunting is closed.

AREA/ METHODS	SEASONS	LIMITS
Victoria Bluff H	IP WMA Beaufort County	
Deer Archery	Sept. 15-Jan. 1	Statewide WMA Limits
Small Game (including raccoon and opossum)	Jan. 2-Mar. 1  No fox squirrel hunting Shotguns only	Statewide Limits
Wateree River	HP WMA Richland County	

- Wateree River HP WMA Richland County
- Data/use cards are only required for all hunters. Completed cards must be returned daily upon leaving the WMA.
- Quality Deer Management Area
- Antlered deer must have a minimum 4 points on one side or a minimum 12" inside antler spread.
- Turkey hunting by drawing only.

Deer Archery	Sept. 15-Oct. 10	Statewide WMA Limits
Deer Still Gun Hunts	Still gun hunts by drawing only. See Very hunts on page 90.	WMA Public Lot-
Other Small Game (including raccoon and opossum)	Jan. 2-Mar. 1  No fox squirrel hunting	Statewide Bag Limits
Webb WMA Ha	mpton County	

 Data/use cards are required for hunters, fishermen and all other WMA users. Completed cards must be returned daily upon leaving Webb WMA.

Deer Hunts	Still hunts by drawing only. See WMA Hunts on page 90.	A Public Lottery
Hog Hunts (with dogs)	Aug. 27-29, Mar. 4-6, May 13-15, June 24-26, July 22-24 See WMA Reg. 2.16 on page 90.	No Limit
Dove	Designated fields on certain days. Selist on pg 82-85.	ee Public Fields
Quail	Jan. 9, 13, 23, 27, Feb. 3, 6, 17, 20. Shooting hours end 30 minutes prior to official sunset	Statewide Limits
Other Small Game	Nov. 26-28, Dec. 15-Mar. 1  No fox squirrel hunting	Statewide Limits
Raccoon & Opossum	Oct. 13, 17, 20, 24, 27, 31, Nov. 3, 7, 10, 14, 17, 21, 23-28, Dec. 1, 5, 8, 12, Dec. 15- Mar. 1  On Saturdays prior to Dec. 15, hunters may not enter the WMA prior to 1 hour after official sunset.	Statewide Limits

## **\_DLIFE** MANAGEMENT AREAS

## Game Zone 4 WMAs Only

- Clarendon, Chesterfield, Darlington, Dillon, Florence, Georgetown, Horry, Kershaw, Lee, Marion, Marlboro, Sumter and Williamsburg counties
- All deer must be tagged with a valid deer tag as prescribed by the department before the animal is moved from the point of kill. Tag must remain attached until the deer/carcass is quartered or received by a processor. Processors see page 59.
- Statewide WMA limit for deer is two deer per day, 5 deer total, no more than two bucks, unless otherwise specified. Antlerless deer limit is two deer per day, unless otherwise specified. All antlerless deer must be tagged with an individual antlerless deer tag.
- Individual antlerless deer tags are valid on WMA lands in Game Zone 4 starting September 15. For all WMAs combined in Game Zone 2-4, a maximum of 5 individual antlerless deer tags may be used.
- Feral hogs and coyotes may be taken during all hunts. No hog hunting with dogs except during special hog hunts with dogs.
- Bears Harvested bears must be tagged at the point of kill and reported by midnight of day of harvest. Game Zone 4 quota is 30 bears. If the quota is met prior to Oct. 30, the season will close 24 hours following season closure notice. Hunters are responsible for monitoring season status. To report harvested bears or to check season status contact: 1-844-SC1-BEAR (1-844-721-2327) or https:// www2.dnr.sc.gov/bearharvest

#### SCDNR Offices

#### Wildlife Office

295 S. Evander Drive, Florence, SC, 843-661-4766 420 Dirleton Road, Georgetown, SC, 843-546-8119

#### **Law Enforcement Office**

295 S. Evander Drive, Florence, SC, 843-661-4766 2762 Wildlife Lane West Columbia, SC, 803-755-1822 217 Ft. Johnson Road, Charleston, SC 29412, 843-953-9307

AREA/ METHODS	SEASONS	LIMITS
	DEER - OTHER WMAS	
Youth Deer Hunt Day	Jan. 2 (see pages 106-107 for WMAs)	2 deer total
<b>Deer Archery</b>	Sept. 15-Oct. 10	Ctatavida
Deer Still Gun Hunts	Oct. 12-Jan. 1	Statewide WMA Limits
Small Game	Refer to WMA seasons in chart on page 68.  Additional small game season restrictions may apply to specific WMAs.	

#### **NAMED WMAs**

<b>Cartwheel Bay</b>	Heritage Preserve WMA Horry Co	unty
Bear Still Hunts (No Dogs)	Oct. 17-30 • Tagging & reporting required.	1 bear; no sow with cubs, no bears 100 lbs. or less.
Deer Archery	Sept. 15-Jan. 1	Statewide WMA Limits
Small Game	Nov. 26-Mar. 1  • No fox squirrel hunting.	Statewide Limits

AREA/ METHODS	SEASONS	LIMITS
Great Pee Dee	Heritage Preserve WMA Darlingto	n Countv

- For big game hunting, access is restricted from two hours before sunrise to two hours after official sunset.
- All visitors must sign in and out at the kiosk.
- · Gates may be locked in wet weather.

<b>Deer Archery</b>	Sept. 15-Oct. 31	0
Deer Still Gun Hunts	Nov. 2-30	Statewide WMA Limits
Hog Still Gun Hunts	Mar. 1-6 Refer to Reg. 2.16 on page 90.	No Limit
Hog Hunts (with Dogs)	Mar. 15-20, May 17-22 • Refer to Reg. 2.16 on page 90.	No Limit
Raccoons and Opossum	Refer to WMA seasons in chart on page 68.	Statewide Limits
Other Small Game	Nov. 26 - Mar. 1 • No fox squirrel hunting.	Statewide Limits
Hickory Top Wi	MA Clarendon County	

- Data cards required for hunter access. Completed data cards must be returned daily upon leaving the WMA.
- Hickory Top Greentree Res. is closed to public access from Nov. 1-Mar. 1 except for scheduled waterfowl hunts. WMA permit required.
- Public waterfowl hunting without a Wildlife Management Area (WMA) permit will be allowed on all land and water below 76.8' following current regulations governing waterfowl hunting on Lake Marion. Waterfowl hunting at or above 76.8' elevation requires a WMA permit. Waterfowl hunters crossing WMA lands to hunt areas below 76.8' lake elevation must have their guns unloaded and cased.

	anon mast have aren gane announced	aa oacoa.
<b>Deer Archery</b>	Sept. 15-Oct. 31	
Deer Primitive Weapons	Nov. 2-Jan. 1	Statewide WMA Limits
Hog Hunts (with Dogs)	Mar. 8-13 • Refer to Reg. 2.16 on page 90.	No Limit
Small Game (including raccoon and opossum)	Refer to WMA seasons in chart on page 68.  • No fox squirrel hunting.	Statewide Limits

### Lewis Ocean Bay Heritage Preserve WMA Horry County

 Horseback riding is prohibited during all big game hunts, including turkey.

Bear Still Hunts (No Dogs)	Oct. 17-30 • Tagging & reporting required.	1 bear; no sow with cubs, no bears 100 lbs. or less.
<b>Deer Archery</b>	Sept. 15-Oct. 10	
Deer Primitive Weapons	Oct. 12-20	Statewide WMA Limits
Deer Still Gun Hunts	Oct. 21-Jan. 1	
Small Game (including raccoon and opossum)	Nov. 26- Mar. 1 • No fox squirrel hunting.	Statewide Limits

AREA/ METHODS	SEASONS	LIMITS
iberty Hill WM	A Kershaw County	'
<ul> <li>Antlered deer in 12-inch inside</li> </ul>	st sign in and out of the kiosks.	or a minimum
Deer Archery	Sept. 15-30	Statewide WMA Limits
Deer Primi- tive Weapons	Oct. 1-10	Statewide WMA Limits
Deer Still Gun Hunts	Oct. 12-Jan. 1	Statewide WMA Limits
Small Game (includes raccoon and opossum)	WMA seasons and limits. Refer to chart on page 68.  No fox squirrel hunting.	Statewide Limits

uacto in Horry	bounty willon are part of Dargair i	
Bear Still Hunts (No Dogs)	Oct. 17-30.  • Tagging & Reporting required.	1 bear; no sow with cubs, no bears 100 lbs. or less.
<b>Deer Archery</b>	Sept. 15-Oct. 10	1 deer per day
Deer Primitive Weapons	Oct. 12-20	Statewide
Deer Still Gun Hunts	Oct. 21-Jan. 1	WMA Limits
Hog Still Gun Hunts	Mar. 1-6 Refer to Reg. 2.16 on page 90.	No Limit
Hog Hunt (with Dogs)	Mar. 8-13 Refer to Reg. 2.16 on page 90.	No Limit
Raccoon and Opossum	Refer to WMA seasons in chart on page 68.	Ctatavida Limita
Other Small Game	Nov. 26-Mar. 1 • No fox squirrel hunting.	Statewide Limits

		,
Deer Archery	Sept. 15-Oct. 10	Statewide WMA Limits
Deer Still Gun Hunts	Oct. 12-Jan. 1	Statewide WMA Limits
Small Game (includes raccoon and	Nov. 26 - Mar. 1  No fox squirrel hunting.	Statewide Limits

#### Lynchburg Savanna Heritage Preserve WMA Lee County

Small game only - no deer or turkey hunting

Small Game Refer to WMA seasons in chart on page 68.

Longleaf Pine Heritage Preserve WMA Lee County

No fox squirrel hunting.

#### Manchester State Forest (MSF) WMA Sumter County

- Dog hunt clubs by drawing only. SC Forestry Commission will handle drawing 803-494-8196.
- Firearms must be unloaded and cased and not readily accessible when not in legal use.
- No deer hunting or shooting from, on, or across any road open to vehicle traffic.
- All hunters are reminded that the Palmetto Trail may be in use by nonhunters.
- Self Deer Check at Battens, Tuomey Kiosk and Manchester SF Headquarters.
- Some gates may be locked due to wet roads.

SEASONS	LIMITS
Sept. 21-26	
Sept. 28-Oct. 3	Statewide
Oct. 5-10, 12-17, 20-23, 27-30, Nov. 3-6, 10-14, 17-20, 23-28, Dec. 1-4, 7-12, 14-18, 21-26	WMA Limits
Mar. 8-13 Refer to Reg. 2.16 on page 90.	
Nov. 26 - Mar. 1	Statewide Bag Limits
Sat. afternoons only during 1st season in designated fields only. Any day during 2nd and 3rd seasons on general forest and designated fields. See Public Dove Field Regulations pg 82-85.	
	Sept. 21-26  Sept. 28-Oct. 3  Oct. 5-10, 12-17, 20-23, 27-30, Nov. 3-6, 10-14, 17-20, 23-28, Dec. 1-4, 7-12, 14-18, 21-26  Mar. 8-13 Refer to Reg. 2.16 on page Nov. 26 - Mar. 1  Sat. afternoons only during 1st seas fields only. Any day during 2nd and 3

#### Marsh WMA Marion County

- All visitors must sign in and out at the kiosk.
- No ATVs.
- A portion of Marsh WMA is designated a youth special hunt area and is closed for hunting except for special lottery hunts.

<b>Deer Archery</b>	Sept. 15-Oct. 31	Statewide
Deer Still Gun Hunts	Nov. 2-30	WMA Limits
Hog Still Gun Hunts	Mar. 1-6, Refer to Reg. 2.16 on page 90.	No Limit
Hog Hunts (with Dogs)	Mar. 15-20, May 17-22 Refer to Reg. 2.16 on pg. 90. Handguns only	No Limit
Raccoons & Opossums	Refer to WMA seasons in chart on page 68.	Statewide Limits
Other Small Game	Nov. 26-Mar. 1 • No fox squirrel hunting	Statewide Limits
Quail	Nov. 23, 26, Dec. 2, 5, 16, 19, Jan. 9, 13	Statewide Limits

#### McBee WMA Chesterfield County

- No ATVs.
- All visitors are required to sign in upon entry and sign out upon exit and provide requested information.

<b>Deer Archery</b>	Sept. 15-Oct. 10	Statewide
Deer Still Gun Hunts	Oct. 12-Nov. 21	WMA Limits
Quail	Hunts by drawing only. See page 90	).
Other Small Game (including raccoon and opossum)	Regular Zone 4 seasons & limits except no hunting before Jan. 15 or after Mar. 1.  No fox squirrel hunting	Statewide Limits

#### Oak Lea WMA Clarendon County

 Data cards required for hunter access. Completed data cards must be returned daily upon leaving Oak Lea WMA.

<b>Deer Archery</b>	Sept. 15-30	Statewide WMA Limits
Deer Still Gun Hunts	Hunters selected by drawing *Still Gun Hunters are selected by public drawing. Parties of 8-10. Parties may hunt for 4 days (Wed Sat.). Hunt periods will be approxi- mately weekly (Oct. 1-Jan. 1). SC Forestry Commission will handle drawing 803-494-8196.	20 per hunt - party

## **WILDLIFE MANAGEMENT AREAS**

AREA/ METHODS	SEASONS	LIMITS
Small Game (including raccoon and opossum)	Small game (except quail) Jan. 2 - N small game hunting during schedule • No fox squirrel hunting.	•
Quail Hunts	Jan. 9, 13, 23, 27, Feb. 3, 6, 17, 20 Quail hunters must pick up and return data cards at kiosk.	12 per day
Dove	Dove hunts on designated days only limits published in the Public Dove F 82-85.	
	n Site WMA Florence County	
	st sign in and out at kiosk.	
	Sept. 15-Oct. 31	
Deer Primitive Weapons	Nov. 2-30	Statewide WMA Limits
Small Game	Nov. 26 - Mar. 1 • No fox squirrel hunting.	WIWIA LITTIES
Samworth WM/	A Georgetown County	
<b>Deer Archery</b> (impoundments only)	Sept. 15-Oct. 10	Statewide WMA Limits
Hog Hunts (with Dogs) (impoundments only)	Mar. 8-13 • Refer to Reg. 2.16 on page 90.	No Limit
Sand Hills State	Forest WMA Chesterfield County	1
<b>Deer Archery</b>	Sept. 15-Oct. 10	Statewide
Deer Still	Oct. 12-Jan. 1	WMA Limits
Gun Hunts	No man drives allowed.	
Small Game		
	hin the boundary of the H. Cooper Bl	ack .lr Memorial

- No hunting within the boundary of the H. Cooper Black, Jr. Memorial Field Trial and Recreation Area during scheduled field trials. Inquire at Forest Headquarters about scheduled events or call 843-378-1555. No quail hunting allowed on H. Cooper Black, Jr. Memorial Field Trial Area.
- Refer to WMA seasons in chart on page 68.

Oct. 17-30

#### Santee Dam WMA Clarendon County

Hunter access by watercraft only from Borrow Pitt Landing (Clarendon Co.) or Wilson's Landing (Berkeley Co.) except during scheduled dove hunts (see Migratory Bird Regulations)

dove nunts (se	e ivilgratory Bird Regulations)	
<b>Deer Archery</b>	Sept. 15-Oct. 31	Stateweide
Deer Primitive Weapons	Nov. 2-Jan. 1	WMA Limits
Hog Hunts (with Dogs)	Mar. 8-13 Refer to Reg. 2.16 on page 90.	No Limit
Dove	Dove hunts on designated days only limits published in the Public Dove F 82-85.	
Small Game	Jan. 2 - Mar. 1 • No fox squirrel hunting.	Statewide Limits
Santee Delta W	MA Georgetown County	
Deer Archery	Sept. 15 - Oct. 10	Statewide WMA Limits
Hog Hunts (with Dogs)	Mar. 8-13 Refer to Reg. 2.16 on page 90.	No Limit
Waccamaw Riv	er Heritage Preserve WMA Horry (	County

• Tagging & Reporting required.

AREA/ METHODS	SEASONS	LIMITS
<b>Deer Archery</b>	Sept. 15-Oct. 10	
Deer Primitive Weapons	Oct. 12-20	Statewide WMA Limits
Deer Still Gun Hunts	Oct. 21-Jan. 1	WIVIA LITTIGS
Small Game (including raccoon and opossum)	Nov. 26-Mar. 1 • No fox squirrel hunting.	Statewide Limits
Hog Still Gun Hunts	Mar. 1-6 Refer to Reg 2.16 on page 90.	No Limit
Hog Hunts (with Dogs)	Mar. 8-13 Refer to Reg. 2.16 on page 90.	No Limit
Wee Tee WMA	Williamsburg & Georgetown Coun	ties
Bear Still Hunts (No Dogs)	Oct. 17-30. • Tagging & Reporting required.	1 bear; no sow with cubs, no bears 100 lbs. or less.
Hunts (No		with cubs, no bears 100 lbs. or less.
Hunts (No Dogs)	Tagging & Reporting required.	with cubs, no bears 100
Hunts (No Dogs)  Deer Archery  Deer Still	Tagging & Reporting required.  Sept. 15-Oct. 10	with cubs, no bears 100 lbs. or less.
Hunts (No Dogs)  Deer Archery  Deer Still  Gun Hunts  Hog Still	<ul> <li>Tagging &amp; Reporting required.</li> <li>Sept. 15-Oct. 10</li> <li>Oct. 12-Jan. 1</li> <li>Mar. 1-6, Refer to Reg. 2.16 on</li> </ul>	with cubs, no bears 100 lbs. or less. Statewide WMA Limits
Hunts (No Dogs)  Deer Archery  Deer Still  Gun Hunts  Hog Still  Gun Hunts  Hog Hunts	Tagging & Reporting required.  Sept. 15-Oct. 10  Oct. 12-Jan. 1  Mar. 1-6, Refer to Reg. 2.16 on page 90.  Mar. 8-13	with cubs, no bears 100 lbs. or less. Statewide WMA Limits

## Woodbury WMA Marion County • Quality Deer Management Area

- Antlered deer must have at least 4 points on 1 side or a minimum 12-inch inside antler spread.
- All visitors must sign in and out at the kiosk.
- No ATVs allowed.

<b>Deer Archery</b>	Sept 15-Oct. 10	
<b>Deer Primitive Weapons</b>	Oct. 12-20	Statewide WMA Limits
Deer Still Gun Hunts	Oct. 21-Jan. 1	WIWIA LITTIES
Hog Still Gun Hunts	Mar. 1-6, Refer to Reg. 2.16 on pg. 90.	No Limit
Hog Hunts (with Dogs)	Mar. 15-20 May 17-22 Refer to Reg. 2.16 on pg. 90.  • Handguns only	No Limit
Small Game		
Raccoons & Opossums	Refer to WMA seasons in chart on page 68.	Statewide Bag Limit
Other Small Game	Nov. 26-Mar. 1  • No fox squirrel hunting	Statewide Bag Limit

**Bear Still** 

Hunts (No

Dogs)

1 bear; no sow

with cubs,

no bears 100

lbs. or less.

## **WILDLIFE MANAGEMENT REGULATIONS**

# **Hog Hunting Seasons for WMAs and Heritage Preserves**

Feral hog hunting on WMAs is permitted during any open season for game unless otherwise restricted (see specific WMAs). On WMA lands, weapons used to hunt hogs are limited to the weapons that are allowed for the current open season on each WMA. A hunting license and a WMA permit are required and hunters are required to wear a hat, coat or vest of solid international orange color while hunting. Hogs may not be transported alive. Hogs may not be hunted at night. On Special Hog Still Gun Hunts, weapons may include archery, crossbows, centerfire rifles, muzzleloading rifles, centerfire handguns and shotguns with slugs only except as specified for certain WMAs. For Special Hog Hunts with Dogs, no still or stalk hunting and only handguns permitted.



GAME ZN	AREA	COUNTY	SPECIAL STILL HUNTING	SPECIAL HUNTS WITH DOGS
1		onee, Pickens (portions of d Pickens north of Game		Jan. 2-9, Mar. 20-27
2	Edgefield, Greenwood, Cormick, Newberry, Yor	erson, Chester, Cherokee, Lancaster, Laurens, Mc- k, (portions of Greenville, outh of Game Zone 1 line) Grove WMAs		Jan. 2-9, Mar. 20-27
	Bear Island	Colleton		Mar. 4-6
	Crackerneck	Aiken		Jan. 8 - Feb. 26 (Fri. only)
	Donnelley	Colleton		Mar. 4-6
	Francis Marion Nat. Forest—All WMAs	Berkeley	Mar. 1-6	Mar. 15-20, May 17-22
3	Hamilton Ridge	Hampton		Aug. 27-29, Mar. 4-6, May 13-15, June 24-26, July 22-24
	Palachucola	Hampton, Jasper		Aug. 27-29, Mar. 4-6, May 13-15, June 24-26, July 22-24
	Santee Coastal Reserve	Charleston, Georgetown		Mar. 8-13
	Webb	Hampton		Aug. 27-29 Mar. 4-6, May 13- 15, June 24-26, July 22-24
	Yawkey	Georgetown	Periodic announced hunts	
	Great Pee Dee	Darlington	Mar. 1-6	Mar. 15-20, May 17-22
	Hickory Top	Clarendon		Mar. 8-13
	Little Pee Dee River Comp.	Marion	Mar. 1-6	Mar. 8-13
	Manchester SF	Sumter		Mar. 8-13
	Marsh	Marion	Mar. 1-6	Mar. 15-20, May 17-22
4	Samworth	Georgetown		Mar. 8-13
	Santee Dam	Clarendon		Mar. 8-13
	Santee Delta	Georgetown		Mar. 8-13
	Waccamaw River	Horry	Mar. 1-6	Mar. 8-13
	Wee Tee	Williamsburg, Georgetown	Mar. 1-6	Mar. 8-13
	Woodbury	Marion	Mar. 1-6	Mar. 15-20, May 17-22

## **SCDNR** YOUTH & MOBILITY IMPAIRED HUNTS

All SCDNR youth and mobility impaired hunts are subject to modifications or cancellation due to COVID-19 response guidelines.

## **YOUTH AGE 17 & YOUNGER**

DATE	LOCATION	CONTACT INFO.
	TUR	KEY
Private Lands	: Game Zones 1 & 2, I	March 27-28, 2021
Game Zones	3 & 4, March 20-21, 2	021
Mar. 27, 2021	Island, Donnelley, Ke	pen to turkey hunting except: Bear sowee, Santee Coastal Reserve, chery Waterfowl Area, Bonneau ee River HP
	RACC	COON
Sept. 12	Private Lands Only	
	SQUI	RREL
Sept. 26	Private Lands Only	
		AIL
Nov. 21	Private Lands Only	
	RAE	BBIT
Mar. 6, 2021	Private Lands Only	
	DE	ER
Jan. 2, 2021	Island, Crackerneck,	pen to deer hunting except: Bear Donnelley, Draper, Fant's Grove, achucola. Santee Coastal Reserve.
Jan. 2, 2021 Limit 2 deer	All WMAs normally o Island, Crackerneck, Keowee, McBee, Pal Santee Cooper, Hato	
Jan. 2, 2021 Limit 2 deer total, tags	All WMAs normally o Island, Crackerneck, Keowee, McBee, Pal Santee Cooper, Hato ton Ridge, Botany Ba Oak Lea.	Donnelley, Draper, Fant's Grove, lachucola, Santee Coastal Reserve, chery, Webb, Bonneau Ferry, Hamil-
Jan. 2, 2021 Limit 2 deer total, tags not required  Eligibility for bring 1 or 2 17 years of accompany	All WMAs normally or Island, Crackerneck, Keowee, McBee, Pal Santee Cooper, Hatch ton Ridge, Botany Baroak Lea.  ADULT/YOur these hunts required youths 15 years of age may participate ing adult. Both the ation required.  Union Co. USFS Sedalia Dove Field	Donnelley, Draper, Fant's Grove, lachucola, Santee Coastal Reserve, chery, Webb, Bonneau Ferry, Hamil- ay Plantation, Wateree, Belfast, and
Jan. 2, 2021 Limit 2 deer total, tags not required  Eligibility for bring 1 or 2 17 years of accompany pre-registra	All WMAs normally o Island, Crackerneck, Keowee, McBee, Pal Santee Cooper, Hato ton Ridge, Botany Ba Oak Lea.  ADULT/YO or these hunts required youths 15 years of age may participate ing adult. Both the ation required.  Union Co. USFS	Donnelley, Draper, Fant's Grove, lachucola, Santee Coastal Reserve, chery, Webb, Bonneau Ferry, Hamilay Plantation, Wateree, Belfast, and UTH DOVE ires adults 21 years or older to age and younger. Youths 16 & e in the hunt with or without an adult and youth may shoot. No
Jan. 2, 2021 Limit 2 deer total, tags not required  Eligibility for the bring 1 or 2 17 years of accompany pre-registra  Sept. 5	All WMAs normally or Island, Crackerneck, Keowee, McBee, Pal Santee Cooper, Hatch ton Ridge, Botany Baroak Lea.  ADULT/YOur these hunts required youths 15 years of age may participate ing adult. Both the ation required.  Union Co. USFS Sedalia Dove Field Draper WMA York	Donnelley, Draper, Fant's Grove, lachucola, Santee Coastal Reserve, chery, Webb, Bonneau Ferry, Hamilay Plantation, Wateree, Belfast, and UTH DOVE ires adults 21 years or older to age and younger. Youths 16 & e in the hunt with or without an adult and youth may shoot. No
Jan. 2, 2021 Limit 2 deer total, tags not required  Eligibility for bring 1 or 2 17 years of accompany pre-registra  Sept. 5  Sept. 5	All WMAs normally or Island, Crackerneck, Keowee, McBee, Pal Santee Cooper, Hatch ton Ridge, Botany Bar Oak Lea.  ADULT/YOur these hunts required youths 15 years of age may participate ing adult. Both the ation required.  Union Co. USFS Sedalia Dove Field Draper WMA York Co. Sumter Co. Manchester State Forest	Donnelley, Draper, Fant's Grove, lachucola, Santee Coastal Reserve, chery, Webb, Bonneau Ferry, Hamilay Plantation, Wateree, Belfast, and UTH DOVE ires adults 21 years or older to age and younger. Youths 16 & e in the hunt with or without an adult and youth may shoot. No For information call 803-321-2960.

Poinsett Gunnery

Wateree River HP

Range

Sumter Co.

Richland Co.

3		
DATE	LOCATION	CONTACT INFO.
Selected Days: OctDec.	Santee Cooper WMA	Applications available in Sept. Region 3 SCDNR 803-734-3898 or download application from SCDNR website.
Selected Days: OctDec.	Upstate Private Areas (Cherokee, Laurens, Spar- tanburg, Union Counties)	Region I SCDNR 864-427-5140. Call for application or download application from SCDNR website. Application due by Sept. 10.
Oct. 3	Fants Grove WMA	Applications available in early Aug. Call Clemson office at 864-654-1671 ext. 19 or download application from SCDNR website.
Selected Days: OctNov.	Belfast WMA	Applications available Aug. 20 through Sept. 20. Call SCDNR office 803-734-3898 or download application from SCDNR website.
Selected Days OctDec.	Moultrie Hunt Unit	Applications available late Aug. Call Dennis Wildlife Center at 843-825-3387 or 843-761-8820.
Selected Days	Tibwin (Francis Marion Hunt Unit)	Applications available early Sept. Call US Forest Service at 843-336-2200.
Selected Days: OctDec.	Congaree Bluffs HP	Applications available Aug. 20 through Sept. 20. Call SCDNR office 803-734-3898 or download application from SCDNR website.
Selected Days: OctNov.	Manchester State Forest	Applications available Aug. 20 through Sept. 20. Call SCDNR office 803-734-3898 or download application from SCDNR website.
ADULT/YOUTH DEER, TURKEY, SMALL GAME		
See page 100	Bluefield WMA	Bluefield WMA is open only to youth 17 and younger who must be accompanied by an adult 21 years of age or older. Adult may hunt also. See page 100 for restrictions, dates and limits. For more information, call Dennis Wildlife Center at 843-825-3387.
ADULT/YOUTH DEER, SMALL GAME		
See page 98	Bonneau Ferry Side A	See page 98 for restrictions, dates. For information, call Dennis Wildlife Center 843-825-3387.
YOUTH ONLY RACCOON		
Oct.	Darlington Co.	Contact Columbia SCDNR office for information at 803-734-3609.
Nov.	Edgefield Co.	Contact Columbia SCDNR office for information at 803-734-3609.
Nov.	Union Co.	Contact Columbia SCDNR office for information at 803-734-3609.
Nov.	Georgetown Co.	Contact Columbia SCDNR office for information at 803-734-3609.

Continued on page 107

Selected

November

Selected

November

Day in

Day in

Applications available in Sept.

or download application from

SCDNR website.

Region 3 SCDNR 803-734-3898

Applications available in Sept. Re-

gion 3 SCDNR 803-734-3898 or

download from SCDNR website.

#### **YOUTH AGE 17 & YOUNGER**

DATE	LOCATION	CONTACT INFO.		
Jan. 2021	Orangeburg Co.	For applications call Region 3 SCDNR 803-734-3898. Applica- tions due before the first Saturday in Jan.		
Jan. 2021	Colleton Co.	Contact Columbia SCDNR office for information at 803-734-3609.		
SOUT		TH RACCOON HUNTING IONSHIP		
Feb. or Mar. 2021	Webb WMA	Participants are selected by regional Qualifying hunts. For more information, call the Furbearer Project at 803-734-3609 or Webb WMA at 803-625-3569.		
	DRAW YOU	TH TURKEY		
Saturdays during WMA season	Santee Cooper, Donnelley, Bon- neau Ferry, Belfast Wateree HP/WMA	WMA Turkey application process opens online mid-January. Application process closes late February.		
	DRAW YOUTH	WATERFOWL		
Sat. during season	Donnelley, Bon- neau Ferry WMA, & Clemson WMA	Application process opens online September 1.		

## MOBILITY IMPAIRED

DATE	LOCATION	SPONSOR/CONTACT
DAIL	EGGATION	INFO.

Most WMAs are located in remote areas without developed access. For questions concerning access conditions for specific properties and assistance contact SCDNR regional offices page 6.

	DEER	
Selected dates	Tibwin, Charleston Co.	US Forest Service & SCDNR. Call USFS 843-336-2200.
Oct. 23-24 FriPM/ SatAM	Upstate Private Areas Cherokee, Spartanburg & Union counties	Private Landowners & SCDNR Region 1, 864-427-5140
Oct. 30-31 FriPM/ SatAM	Upstate Private Areas Laurens, Newberry, counties	Private Landowners & SCDNR Region 1, 864-427-5140

NOTE: Eligibility requirements for mobility impaired deer hunts at these locations are as follows: Persons permanently confined to a wheelchair, persons permanently requiring the use of mechanical aids (crutches, walkers, and etc.) to walk or persons with complete single or double leg amputations.

## R&JOUTFITTERS

Affordable trophy whitetail hunts in N.W. Missouri



5-Day, Fully Guided, Fair Chase Hunts with Lodging start at only \$1,800.00!

Thousands of private acres.

No trophy fees or
hidden charges.

**YES YOU CAN!** 

CALL TODAY: (305) 606-1611

www.randjoutfitters.com

#### **SCDNR** FREQUENTLY ASKED QUESTIONS



#### Q: I purchased my license online but didn't print my payment receipt, what can I do?

A: You may hunt/fish using your sc.gov order number and a picture id until your license arrives. You will be mailed a hard copy of your license within 5 to 7 days following your date of purchase.

Hunting tags and nongame fish tags must be in your possession before they can be used. Tags will be mailed within 3 to 5 days from the time of purchase.

If you do not have your sc.gov order number you may contact the Licensing Section at (803) 734-3833 Monday – Friday, 8:30 am until 4:50 pm. The Licensing staff can provide you with your sc.gov order number.

#### Q: How do I change my address?

A: If you do not have an active boat or motor in our system associated with your customer ID number you may update your address information at the time you purchase your



new hunting or fishing license. Make sure to update all your information, to include county of residence, phone number, and email address. Verify that all your personal information is also correct. If you own a boat or motor you can only change your address by notifying SCDNR. You may complete a change of address form and submit it to our office.

## Q: If I am fishing from the shore in saltwater, do I need a saltwater license?

**A:** YES, you must possess a current saltwater license if you fish from shore or in a boat in salt water. Refer to page 47 for the saltwater/freshwater diving line.

#### Q: How many fishing rods may I use with a saltwater fishing license in a boat?

**A:** A licensed angler may use as many fishing rods as he/she wishes in a boat in saltwater. No unlicensed angler may use any of those fishing rods.

### Q: Are mussels considered clams or oysters?

**A:** Mussels are considered oysters with applicable regulations. This does not apply to freshwater.

#### Q: Is there a crabbing season?

**A:** No, you can crab any time of year. Please see regulations for size limits and license requirements.

## Q: Can you keep red drum caught in federal waters (beyond 3 miles)?

**A:** No, red drum may not be harvested from federal waters.

#### Q: If I am a recreational angler can I harvest crabs using a line with multiple hooks (similar to a trotline)?

A: YES. This would be considered a trotline and recreational anglers must have a Saltwater Recreational Fishing License and a Trotline Equipment License.

## Q: I have a nuisance wildlife problem (such as a snake in the yard, squirrel in the attic, etc.). Who do I call?

**A:** SCDNR does not provide nuisance wildlife control services, but can refer you to private individuals and companies that do. For a directory, see: <a href="http://dnr.sc.gov/wildlife/nuisance.html">http://dnr.sc.gov/wildlife/nuisance.html</a>

## Q: Is there a caliber restriction or magazine restriction when hunting deer, hogs or coyotes on private land?

**A:** NO, there is no caliber or magazine restriction for firearms used to hunt deer, hogs or coyotes on private land.

#### Q: Is there a caliber restriction or magazine restriction when hunting deer, hogs or coyotes on WMA land?

**A:** There is no magazine restrictions on WMA lands. See Weapons beginning on page 90 for weapons related regulations on WMAs.

#### Q: May I carry a handgun with me when hunting on an archery only WMA if I possess a Concealed Weapons Permit (CWP)?

**A:** YES, persons who have a CWP pursuant to SC-31-205 may possess a handgun while on any WMA. During a primitive weapons season (archery or muzzleloader), a handgun may not be used to take or attempt to take game.

### Q: How long can I sit in the stand to hunt deer?

**A:** It is legal to hunt deer in South Carolina from one hour prior to official sunrise until one hour after official sunset.

#### Q: If I have used all of my turkey tags for the season, can I take someone else hunting and call for them?

**A:** YES, hunters who have used all of their tags may call or guide for other hunters provided they possess their tag form and a valid hunting license.

## Q: How old does my child need to be before they are required purchase a hunting or fishing license?

**A:** Any person age 16 or older must possess a valid hunting or fishing license while hunting or fishing in South Carolina.

## Q: Is my child who is under age 16 required to have tags to hunt deer, turkey or bear?

**A:** YES, anyone who hunts for turkey, deer or bear must have a set of tags no matter their age, except on designated youth days. Tags are available at each of the five regional SCDNR offices. See page 6 for office locations.

#### Q: Can I camp on WMA properties?

**A:** YES, but only in designated camping areas and several properties require a permit for camping. Check our website at <a href="https://www2.dnr.sc.gov/ManagedLands/ManagedLand/Activities">https://www2.dnr.sc.gov/ManagedLands/ManagedLand/Activities</a> for information on specific properties.

#### **POINT & SUSPENSION SYSTEMS**



#### Point & Suspension Systems for Natural Resource Violations

South Carolina law has established suspension systems based upon the accumulation of points assessed for convictions of natural resource laws.

The Game and Fish Point System applies to violations inland of the saltwater/freshwater dividing line and if suspended under this system, a person cannot hunt, fish, gather, trap, land, or pursue game, fish, crustaceans, or shellfish in the State (including coastal waters out to the three mile limit).

The Saltwater Point System applies to violations within the coastal waters of the State, seaward of the saltwater/freshwater dividing line. The point categories for assessments are recreational and commercial. Points are assessed according to the appropriate category. Upon accumulation of 18 or more points in the recreational or commercial categories, a person's privileges to fish, gather, land, attempt to take, or possess fish, shellfish, or crustaceans within the coastal waters for the purposes of the affected category will be suspended. Suspensions under the Saltwater Point System do not effect inland freshwater fishing privileges except for shad, herring, and sturgeon which are regulated by coastal laws inland of the saltwater/freshwater dividing line.

Each time a person is convicted of a violation listed in the point systems, the Depart-

ment must assess the points against the person's record. Half of the points on record are reduced for each full year in which the person receives no points. The Department of Natural Resources must suspend the privileges of any person who has accumulated eighteen (18) or more points.

In addition to these point suspensions, South Carolina law also contains mandatory suspensions for convictions of specific violations of the law. These suspensions are called "Statutory Suspensions." See Table C for some specific examples of statutory suspensions.

#### **Point System Suspension Appeals**

A person who has been notified of a suspension may appeal the suspension pursuant to the South Carolina Administrative Procedures Act. The appeal of the suspension is not an appeal of the person's conviction. The Administrative Law Court does not have jurisdiction to review the conviction, only the suspension. Appeals must be filed and served within 30 days of the date of suspension notice. You must file the appeal with the Clerk of Court of the Administrative Law Court. South Carolina Administrative Law Court, Edgar A. Brown Building, 1205 Pendleton St., Suite 224, Columbia, SC 29201, Voice: 803-734-0550, Fax: 803-734-6400.

If an individual appeals a suspension the SCDNR will temporarily end the suspension. The result is that an individual will retain the privileges that were initially suspended during the period of appeal. The period of appeal

begins when the SCDNR receives notification from the Administrative Law Court that the case has been scheduled for a hearing. The SCDNR will notify the individual in writing when the period of appeal begins. Until that notice is received the suspension remains in effect. A withdraw of the appeal by the individual, or a finding in favor of the SCDNR by the Administrative Law Court will result in the individual having to serve the remainder of the suspension. A finding in favor of the individual, or a finding by the SCDNR that the suspension was in error, will result in a dismissal of the suspension.

#### Note:

- A violation of natural resources law while under suspension may result in additional suspensions of one year to five years.
- The purchase or procurement of a license, permit, stamp, or tag allowing suspended privileges while under suspension is a fraudulent purchase and is a misdemeanor punishable by a fine of up to \$1,085.00 and an additional one year suspension of hunting and fishing privileges.
- Failure to pay fines and/or restitutions may result in suspension of privileges.

To find out more information on suspensions, contact the SC Department of Natural Resources, Records and Intelligence Section, Law Enforcement Division, P.O. Box 167, Columbia, SC 29202 or call 803-734-3876.

#### **POINT & SUSPENSION SYSTEMS**

## TABLE A GAME & FISH POINTS

	CATIVILE CONTINUE CONTINUE								
#	VIOLATION	PT.							
	Resisting arrest by force, violence, or weapons against the								
1	person of any law enforcement officer enforcing natural	18							
	resource laws								
2	Attempting escape after arrest	14							
3	Hunting or fishing in a state sanctuary	14							
4	Hunting, fishing, or trapping out of season	10							
5	Unlawful selling of game or game fish								
6	Using a borrowed or altered hunting or fishing license,								
О	permit, stamp, or tag	10							
7	Taking more than the legal limit of game or fish (except	0							
7	striped bass)	8							
8	Hunting or fishing without a proper license, permit, stamp,	6							
0	or tag	6							
9	Trespassing to hunt, fish, or trap	14							
10	Intentional trespassing to hunt, fish, or trap	18							
11	Violating Wildlife Management Area regulations	8							
12	Unlawful hunting, taking, possessing, or selling alligators	14							
13	Killing or attempting to kill or molest deer from a motorboat	14							
14	Night hunting deer or bear	18							
4.5	Unlawful transportation of furs or hides and possession of	10							
15	untagged hides	10							
16	Trapping quail or turkeys	10							
17	Unlawful hunting over bait	8							
18	Unlawful killing or possession of antlerless deer	14							
19	Unlawful night hunting other game, except deer or bear, or	0							
19	hunting during prohibited or after hours	8							
20	Unlawful possession of buckshot	5							
21	Hunting migratory birds with an unplugged gun	4							
22	Killing or possession of wild turkey during the closed	18							
22	season	10							
23	Killing or possession of a hen turkey during the spring gob-	14							
23	bler season	14							
24	Roost shooting turkey between one-half hour after sunset	18							
24	to one-half hour before sunrise	10							
25	Shooting turkey over bait (game taken)	18							
26	Hunting turkey over bait (no game taken)	10							
27	Trespassing to hunt waterfowl	18							
28	Hunting waterfowl over bait	10							
29	Shooting waterfowl over bait (game taken)	10							
30	Hunting waterfowl out of season	15							
31	Taking or possession of more than one waterfowl over the	15							
31	legal limit	13							
32	Unlawful possession, taking, or attempting to take rac-	14							
	coons during the season for hunting without firearms								
33	Trapping, netting, or seining game fish unlawfully	10							
34	Taking game or fish in any illegal manner not specifically	8							
	mentioned elsewhere in the point systems								
35	Taking or possessing an undersized striped bass	14							
36	Taking or possessing more than the legal limit of striped bass	14							
37	Taking or possessing more than the legal creel or size limit	14							
	of blue catfish.								
NOT	E: Some examples of Itom 34 are:								

NOTE: Some examples of Item 34 are:

- a. Taking waterfowl with lead shot.
- b. Taking fish with too many devices.
- c. Killing birds of prey (Hawks, Kites, Vultures, Kestrels, Owls, or Falcons).
- d. Killing/possession of nongame birds.
- e. Taking fish while violating specific freshwater nongame fishing laws such as illegal bait on trotlines or set hooks.
- f. Taking game while violating specific trapping laws such as unlawful traps.

Other less common examples are, but are not limited to, taking game while unlawfully hunting with an electronic call, or killing a turkey with a rifle. The application of item 34 is very broad and examples are given for clarification. Item 34 applies to unlawfully taking game or fish in a way that is not specifically addressed by the Game and Fish Point System.

## SALTWATER POINTS

Saltwater points are assessed in two categories: Recreational and Commercial. Upon an accumulation of eighteen (18) or more points in a category, the privileges of that category will be suspended for one year. While under Recreational Suspension, a person found guilty of a commercial saltwater violation will have all saltwater privileges suspended for one year. While under Commercial Suspension, a person found guilty of a recreational violation will have all saltwater privileges suspended for one year.

suspended for one year.						
#	VIOLATION	PT.				
1	Failing to keep records or make reports as required by law, permit or regulation	4				
2	Violations of law pertaining to crab size limit or sponge crabs	4				
	Violations of a section of Title 50 pertaining to saltwater fisheries not mentioned specifically in this section					
3	(NOTE: This point assessment applies to all other convictions that are not specifically mentioned herein. Any conviction for a violation of a saltwater fisheries law will be assessed a minimum of 6 points).	6				
4	Taking, attempting to take, or possessing fish, shellfish or crustaceans in an unlawful manner, in unlawful or closed areas, during unlawful hours, or during the closed season except trawling violations	8				
5	Selling or offering for sale fish, shellfish, crustaceans, or other seafood or marine products without a proper license, permit, stamp, or tag	8				
6	Violating Department of Health and Environmental Control regulations promulgated pursuant to Section 44-1-140 related to the harvesting and handling of shellfish resulting in adulterated product as defined in Regulation 61-47	10				
7	Unlawfully buying fish, shellfish, crustaceans or other sea- food or marine products without a proper license, permit, stamp or tag	8				
	Trawling inside the General Trawling Zone other than in restricted areas:					
8	(a) more than one quarter nautical mile during the closed season (b) more than one quarter nautical mile at a time more than ten minutes before daily opening or ten minutes after daily closing times during the open season	10 10				
9	Trawling in a restricted area during the closed season	10				
	Trawling outside the General Trawling Zone:  (a) one hundred yards or less distance from the nearest point of the General Trawling Zone during the open season	10				
10	(b) more than one hundred yards distance from the nearest point of the General Trawling Zone during the open season	18				
	(c) during the closed season	18				
11	Taking or attempting to take fish, shellfish or crustaceans for a commercial purpose without a proper license, permit, stamp or tag	10				
12	Captain or crew of a boat failing to cooperate with an enforcement officer	18				
13	Channel netting in an area closed to channel netting or during closed season for channel netting	18				
14	Applying for or obtaining any resident license as provided in this chapter using a falsified application or supporting documentation, or simultaneously possessing any current, valid South Carolina resident license as provided in this chapter while possessing any resident license from another state	18				

NOTE: It is unlawful for a person whose commercial privileges are suspended under this chapter to be on board any vessel while the vessel is being utilized to take or attempt to take saltwater fish for commercial purposes.

#### TABLE C

#### **STATUTORY SUSPENSIONS**

Many laws pertaining to natural resources and boating contain mandatory suspensions. These suspensions start upon conviction and run for specified times according to law. These suspensions will affect privileges and may affect licenses, permits, stamps, tags or registrations. Examples of violations for which suspensions are mandated include, but are not limited to:

IIIa	nualeu include, but are not ininted to.	
Α	Hunting from a public road	1 year
В	Unlawfully taking a wild turkey	1 year
С	Conspiracy to violate natural resource laws	1 year
D	Obtaining a license, permit, stamp, or tag by fraud	1 year
Е	Altering, post dating, borrowing, or lending a license, permit, stamp, or tag	1 year
F	Criminal, negligent use of a firearm	1 to 5 years
G	Boating under the influence	6 months to 5 years
Н	Trawling violations	1 year
ı	Killing a Bald Eagle	5 years
J	Failure to pay fines or restitution	Suspended until payment is received
K	Third (3) offense negligent operation of a watercraft	6 months
L	Bear violations	3 years
М	Impeding the right to hunt, fish, or trap	1 year

The above listed violations are examples of statutory suspensions. Other statutory suspensions exist with time periods ranging from 10 days to 10 years for certain violations and certain privileges

#### **OPERATION GAME THIEF**

Game and fish law violators steal your wildlife and rob you of tax, license, and business dollars. They cheat you out of recreation and your children out of part of their future. You're their victim as surely as if they'd robbed your home.

Operation Game Thief is a program designed to stop game and fish law violators in South Carolina. Citizen involvement is the key to the success of the program. You can help in either of two ways:

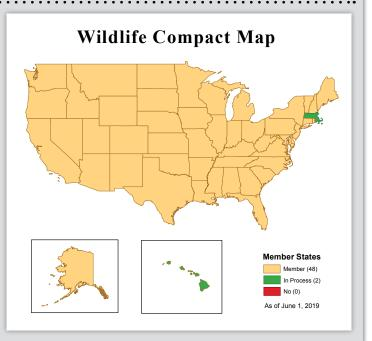
- You can make a contribution to Operation Game Thief. Contributions will be used to make rewards to persons providing information leading to the arrest of game and fish law violators. Contributions are tax deductible.
- You can report a violator (anonymously if you choose). If your information leads to the conviction of game and fish law violators, you will receive a cash reward of up to \$2,500.00 dollars. Rewards are dependent on the amount and type of information



#### INTERSTATE WILDLIFE VIOLATORS COMPACT

The South Carolina Department of Natural Resources formally entered into the Interstate Wildlife Violators Compact (IWVC) with 38 other member states on July 1, 2012. As a compact member South Carolina has agreed to treat nonresidents from member states as if they were residents for purposes of hunting, fishing, trapping, and wildlife violations. However, the compact does not cover boating violations. If a nonresident from a member state violates a wildlife law in South Carolina, DNR officers can now serve a courtesy summons under the terms of the compact rather than arresting the individual, or requesting a cash bond. Likewise, South Carolina residents will be treated the same way in other member states. Residents from member states are granted a courtesy summons based on the understanding that they will comply with the terms of the summons. If a resident from a member state fails to comply with the terms of a courtesy summons issued by another member state they will be suspended by their home state and that suspension will be recognized by all other member states.

As a member of the IWVC, South Carolina will share nonresident violation information with other member states. This means that illegal activities in one member state can affect the privileges of the individual in all member states. South Carolina will now recognize the suspension of hunting, fishing, and trapping privileges from other member states. A person who is under hunting, fishing, or trapping suspension in South Carolina will be prohibited from obtaining licenses in other member states, and South Carolina will deny licenses to nonresident individuals from member states who have had hunting, fishing, or trapping privileges suspended by that state. South Carolina will recognize the suspension of hunting, fishing, and trapping privileges of member states as if the suspension had occurred in South Carolina.



#### **SCDNR** EDUCATION & OUTREACH PROGRAMS

#### **Hunter Education**

All residents and nonresidents born after June 30, 1979, must complete a hunter education course approved by SCDNR before a hunting license can be obtained. SCDNR accepts hunter education certifications issued by other states in the United States and Canadian provinces. If you have a certification from another state, your certification meets the hunter education requirement in SC. If you have a question about your certification, please contact the Hunter Education Office at 1-800-277-4301. The hunter education certificate is not a hunting license.

#### SCDNR offers two (2) options to take the Hunter Education Course.

#### 1. In a classroom

The preferred Hunter Education method is through a free eight (8) hour instructor-led classroom. Classes maybe offered in a one day class or split over two nights. Students learn about hunting ethics, firearms safety, and the principles of conservation and wildlife management. All classes end with a test to pass the course.

2. On the Internet—The third party vendor (Hunter-Ed.com) who provides this online course charges \$19.50 to take the course. After completing the course by passing and paying the course fee, you may instantly print out your South Carolina Temporary Hunter Education Certificate, which is valid for 30 days. You should receive your permanent certificate by mail in 2-3 weeks.

Hunter-Ed offers daily (including weekend) live customer service via email or telephone with a toll-free number. Today's Hunter online course is the only approved internet course for South Carolina. www.dnr.sc.gov/ education/hunted.html

#### Boater Education

Boaters under age 16 are required by law to pass an approved boater education course before operating a personal watercraft (jet ski) or a boat powered by a 15 h.p. motor or larger unless accompanied by an adult 18 years of age or older.

South Carolina boaters can take a boating safety and education course two ways.

#### 1. In a classroom

Share the learning experience with other boaters and a qualified instructor.

#### 2. On the internet

The complete course, including the test, can be viewed or purchased online at boat-ed.com or through a link on the SCDNR homepage, www.dnr.sc.gov/education/boated.

For more information on all boating courses, call SCDNR at 1-800-277-4301 or visit www.dnr.sc.gov/education/boated.

If you are under age 21 and plan to go boating in another state, check that state's operator requirements. The SC Basic Boating Course is approved and recognized by all states requiring courses. The boater education certificate is not a boating license.

#### **Bowhunting Education**



The bowhunter education program provides bowhunters with the fundamentals of safe bowhunting, an appreciation and respect for the environment in which they hunt, and a desire to

maintain the highest standards of the sport. Several times a year, SCDNR and Bowhunters of South Carolina conduct bowhunter education classes. To register for a bowhunter education course, please visit the SCDNR Hunter Education homepage at www.dnr.sc.gov/education/hunted or call 1-800-277-4301.

The SCDNR also offers an online version of the course that is approved by the National Bowhunter Education Foundation. This course can be found at www.bowhunter-ed.com/southcarolina/

#### Trapper Education

The Trapper Education course includes discussions on furbearer biology, history of the fur trade, wildlife management principles, fur harvest regulations and ethical conduct. Basic hands-on trapping techniques will also be presented. Qualified instructors with the SC Trappers Association will discuss and demonstrate responsible trapping techniques.

For information, contact the Furbearer project at 803-734-3609.

#### Take One Make One™



The Take One Make One program is an outdoor education and mentoring program for first time youth hunters who have never had the opportunity to hunt before. We take youth on that first hunt and

teach them values that last a lifetime. Youth ages 10-17, experience that first hunt in a safe and ethical manner with an SCDNR mentor. Youth have the opportunity to participate in hunts, conservation camps, hunting clinics, shooting sports activities and other TOMO events until they graduate the program. Youth must first complete the SC Hunter Education Safety course as a part of the required application process. There are no registration costs to join. Applications are available by visiting our website at www.dnr.sc.gov/education/tomo. If you would like more information you can check us out on Facebook at SCDNR Take One Make One or call us at 1-800-277-4301.

#### Youth Bass Fishing Club

Calling all middle and high schools! SCDNR, The Bass Federation, and B.A.S.S. have teamed up to help bring youth bass fishing clubs to schools around the state. Students can establish school bass fishing clubs to compete for prizes, scholarships and more on a club, state and national level. Get outdoors, relax, have fun and make friends by fishing for your school! To learn more about the Youth Bass Fishing Clubs, visit www.dnr.sc.gov/aquaticed, call 803-737-8483 or email aquaticed@dnr.sc.gov.

#### **Archery in the** Schools Program



The SC Archery in the Schools Program (NASP) is designed to reach all students in grades 4th-12th whether rural, urban, or spe-

cial needs. SC NASP is strictly target archery for schools which must be taught in school during the day as part of the school curriculum. Core content covers archery history, safety, technique, equipment, mental concentration and self-improvement. Before presenting the 10 hour archery curriculum, teachers undergo an 8-hour Basic Archery Instructor (BAI) training program. SC NASP offers regional and state archery tournaments for Schools wishing to form an archery team as part of their in school program. For the 2017 season SC NASP awarded \$34,000 in scholarships to competing graduating Seniors.

You can learn more about the SC Archery in the Schools program by contacting the SC NASP coordinator, Sgt Charlotte Mayhugh Mckee, at 1-800-277-4301 or e-mailing her at MayhughC@dnr.sc.gov.

For more information about archery, go to www.dnr.sc.gov/education/archery and Facebook SC Archery in the Schools

#### SC Scholastic Clay **Target Sports**

SCDNR Scholastic Clay Target Sports is a teambased youth development program that uses the shotgun sports of trap, skeet, and sporting clays to instill life skills such as discipline, safety, teamwork, ethics, self-confidence and other life values. For more information on this program, please call 1-800-277-4301 or email Sgt Scott Stephens at StephensM@dnr.sc.gov or www.dnr.sc.gov/education/SCTS

#### Aguatic Education



Aquatic Education programs are designed to teach about fish, aquatic ecosystems, and the sport of fishing. Youth can try

their hand at fishing with their parents at a Family Fishing Clinic. Avid anglers can become Certified SCDNR Fishing Instructors and share the love of fishing by leading Family Fishing Clinics. For more information on these programs, call 803-737-8483 or visit www.dnr.sc.gov/aquaticed.


#### MARKETPLACE

#### **GUIDES, CHARTERS & PRESERVES**

#### **OUT-OF-STATE**



#### Skeeter Branch Hunting Preserve "Duck Hunt of a Lifetime" **DANIEL CATHEY 864-844-3948 BOB CATHEY 864-303-8203** HuntMallards.com | Lavonia, Georgia



#### **SURVEYS**

#### Win a \$100 Gift Card!

Take the monthly



And be entered to win a \$100 gift certificate to your sporting good retailer of choice.

Your anonymous participation advances fish and wildlife conservation, helps protect your right to hunt, fish and shoot, and guides companies in developing better outdoor products.

### Win a \$100 Gift Card!

Take the monthly



And be entered to win a \$100 gift certificate to your sporting good retailer of choice.


Your anonymous participation advances fish and wildlife conservation, helps protect your right to hunt, fish and shoot, and guides companies in developing better outdoor products.

#### **HUNTING PRODUCTS**



#### **GAME PROCESSING**









Oyster reefs provide clean water, fish habitat, erosion control, and are a delicious, sustainable resource. The S.C. Department of Natural Resources needs your shells to rebuild oyster reefs and keep our coast healthy.

#### Recycle your oyster shells!

Find over **30 drop-off locations** and **30 participating restaurants** across the state by visiting www.dnr.sc.gov or calling 843-953-9397.



## **SINCE 1954,**

South Carolina Wildlife has been the constant and steady voice for natural resources conservation and a trusted resource for outdoor excursions in the Palmetto State.

To start up, renew or gift a subscription, visit *SCWildlife.com* or call 1-800-678-7227.



# South Carolina Hunting and Fishing Licenses

Why buy a license? There are a number of reasons, all of them good. For starters, your purchase of the appropriate South Carolina hunting and fishing license or permit ensures that you stay legal while pursuing your hobby in the great South Carolina outdoors. But beyond that, your purchase of a hunting license or WMA permit also supports thousands of acres of public lands that are managed by the SCDNR for wildlife habitat for all types of outdoor recreation - from deer hunting to hiking and bird watching. Your purchase of a fishing license supports the monitoring and management of fish populations and the aquatic habitat in South Carolina's wealth of lakes and streams available for recreation. Your fishing license also supports the operation of seven public fish hatcheries across the state that provide fish for public water stocking to support recreational fishing and enhancement of fish populations.

The dollars generated by the license purchase also help fund hundreds of critical management and research programs undertaken by SCDNR biologists and researchers, AND help our state capture its share of the federal taxes on motorboat and small engine fuel and the federal excise taxes and import duties paid on equipment and gear manufactured for purchase by hunters, anglers, boaters, archers, and recreational shooters. In short, without the dollars provided by South Carolina's hunters and anglers, our state's abundant fish and wildlife and ongoing fish and wildlife conservation efforts simply wouldn't be possible. Your license purchase today ensures that our state's valuable natural resources will be there for future generations.

# Know Your Customer ID Number

Who has a SCDNR Customer ID Number? Anyone who does business with SCDNR has a Customer ID

number.

Why do I have a Customer ID Number?

SCDNR adopted this approach to improve our business processes and improve services to our customers.


Why do I need to know my Customer ID Number?

This number helps link a customer with their existing

- It makes it faster and easier to obtain the items you need information in the SCDNR system
- Why is maintaining my current information important with

SCDNR?

- To ensure proper delivery of items mailed to you To provide SCDNR the information needed to meet all
  - legal and regulatory requirements To accurately provide county auditors boat and motor
- owner information



#### SC Department of Natural Resources

John Doe 6908 Somewhere Road Greenville SC 29000

DOB: 07/05/1960 HOME PHONE: 803-734-9999 GENDER: F co: Greenville

LICENSE YEAR: ISSUED: 06/24/201

TIME:10:01AM

CUSTOMER ID: 00123456789 HUNTER EDUCATION: Y

www.dnr.sc.gov



To Report a Poacher

If you witness a poaching or boating incident or any fish and wildlife violation, or have information about such a violation, immediately dial the toll free OGT number 1-800-922-5431, 24 hours a day, seven days a week.

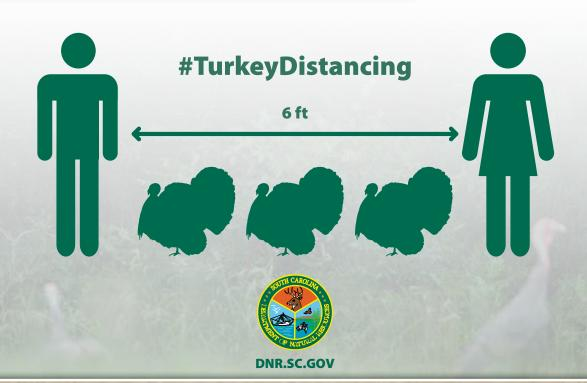
Or you may submit anonymous tips to SCDNR TIPS using tip411. tip411 is an internet based tool from CitizenObserver.com that enables the public to text message an anonymous tip to wildlife officers and lets the officers respond back creating an anonymous two-way conversation. Anyone with a cell phone may send an anonymous tip by texting SCDNR, followed by a space and the message, to 847411(tip411).

Or download the free SCDNR Tips smartphone App which operates similarly to tip411. The SCDNR Tips App free via the Google Play Store and iTunes App Store.

Be prepared to give the fullest possible account of the incident including the name, address, age and description of the suspect, vehicle description, direction of travel, license number, type of violation and when and where it occurred. You do not have to give your name.



# HELP STOP THE SPREAD AND STAY HEALTHY



#### **APPLICATIONS**

	MC	NO.	
	A	<u> </u>	1:1
(#/	<b>\</b>	5.	اهلم
(8)	2	₹	<b>1</b> /5/
10	Æ		<i>79</i> /

#### 2020 - 2021 Recreational Hunting and Fishing Tag Application

Mail to: SCDNR License Office • PO Box 11710 • Columbia, SC 29211-1710 Visit *www.dnr.sc.gov* for additional licenses and information.

(803)734-3833 M-F 8:30-4:50 PM ET

Customer # or	Social Se	ecurity	#			Gende	er Ra	ce	Date of I	3irth
C					_				/_	/
Name (as it appears on your SC Driver's	s License	or ID C	`ard	<i>'</i> )						
First Home	M Init	Las	 st					 Suffi	ix (Sr, Jr, III, e	etc)
Street C Mailing (only if different from Home add	 City (dress)			,	State	Zip		SC (	County of Re	esidence
Street or PO Box	City				State	— Zip		sc	Driver's Lice	nse or ID#
Phone — Home — Cell — Work	Phone .	 Hon	ne	 Cell	Wor	· ·k		St	ate of Issue	
				Resid	ent		-		Nonresiden	t
Hunting Tags		Qty				Fee	Qty			Fee
Deer Tags (set of 5)			Х	\$0.00 =	=				N/A	
Antlerless Deer Tags (max 4)			Х	\$5.00 =	=			x	\$10.00 =	
Unrestricted Antlered Buck Tag (must be purch before any additional antlered tags may be purchased)	nased		•	N/A			1	x	\$50.00 =	
Unrestricted Antlered Buck Tag				N/A			1	— x	\$20.00 =	
Restricted Antlered Buck Tag (max 2)			X	\$5.00 =	=			x	\$20.00 =	
Bear Tag (max 1)			Х	\$25.00 =	=			x \$	5100.00 = -	
Turkey Tags (Residents set of 3, Nonresidents set of	2)	1	X	\$5.00 =	=		1	x \$	\$100.00 =	
Turkey Tags (Youth, SC Lifetime & Disability License I	Holders)		•	N/A					N/A	
Nongame Fish Devices								_	<u> </u>	
Jug Permit (max 1)			Х	\$5.00 =	=			x	\$50.00 =	
Set Hook Permit (max 1)			Х	\$5.00 =	=			×	\$50.00 =	
Eel Pot Tag (reporting requirements app	oly)		Х	\$5.00 =	=			х	\$50.00 =	
Gill Net Tag (not for shad or herring)			Х	\$5.00 =	=			x	\$50.00 =	
Trap Tag (recreational limit 2)			Х	\$5.00 =	=			х	\$50.00 =	
Trotline Tag (recreational limit 1)	L		Х	\$2.50 =	=			x	\$50.00 = _	
Saltwater License/ Tags										
Shrimp Baiting License/Tags (max 1)			Х	\$25.00 =	=			x S	\$500.00 =	
<b>TOTAL DUE</b> <i>Make Check Payable to SCD</i> <b>Hunter Education Certification</b>	NR									
(HE) Hunter Education Certification is requir	red for pe	rsons bo	orn	after Jun	e 30, 19	79 who	apply for h	unting	privileges.	
Hunter Education Number					State					
I affirm that I am not under suspension for any n	atural resc	ources vid	olati	on and I a	m eligibl	e to app	ly for, hold, a	nd use	the above SCD	NR licenses

In accordance with South Carolina law, personal information collected by SCDNR for licenses, tags, permits and watercraft/outboard motor titles and registrations may be subject to disclosure under the Freedom of Information Act. However, state law prohibits personal information collected by state agencies to be used for private solicitation or commercial purposes. The disclosure of your social security number is required to obtain SC hunting and fishing licenses. This complies with SC Code Annon 63-17-1080 and Federal law 42 USCA 666(a)(13), which requires a licensing agency to provide this information to the Child Support Enforcement Unit of the Department of Social Services to establish, modify and enforce child support orders.

\_ Date \_

Amount of Check \$ \_

and permits and that the information provided above is true and correct.

Signature of Applicant -

20-12622 Rev. 5/2020

#### **APPLICATIONS**

#### Lifetime Recreational Hunting and Fishing License Application



Mail to: SC Wildlife Endowment Fund • PO Box 11710 • Columbia, SC 29211-1710 • (803)734-3833 M-F 8:30-4:50 PM ET Lifetime Licenses are only available to those that meet the definition of "Resident" for the purpose of obtaining South Carolina hunting and fishing licenses. Applicant must meet the residency requirement for at least 180 days immediately prior to the date of application. *Incomplete Applications will be returned.* 

#### Instructions for Lifetime License Application

- 1. Complete and Sign application.
- 2. Include a photocopy of your unexpired SC Driver's License or SC state issued ID Card.
- 3. Include payment. Verify method of payment is signed as required.

Applicant Information						
Customer # 0	r Social Sec	urity#	Ge	ender	Race	Date of Birth
C						/ /
Name (as it appears on your SC Driver	's License or II					,,
(						
Fire	NA 1	1				Coefficients in the state
First Home	M Init	Last				Suffix (Sr, Jr, III, etc)
nome						
Street	City		, State	Zip		SC County of Residence
Mailing (only if different from Home as			State	ΣIP		se county of hesidence
Street or PO Box	City		State	Zip		SC Driver's License or ID#
						(Enclose photocopy)
Phone — Home — Cell — Work	Phone	Home	_ CellWork	E-mail A	ddress	
Applicant Age License Type						Fee
Less than 2 Yrs (Enclose copy of birth					<u>r ID Card</u> )	
Combination License (		٥.	J. J	e)*		300.00
Saltwater Fishing Licer						120.00
Migratory Waterfowl F				Duis saula	1:	66.00
2 Yrs but less than 16 Yrs (Enclose copy					<u>Licerise or</u>	
Combination License ( Saltwater Fishing Licer		٥.	J. J	=) .		400.00 160.00
Migratory Waterfowl F						88.00
16 Yrs but less than 64 Yrs (Enclose cop						36.00
State Hunting License			,			300.00
Freshwater Fishing	·· <b>,</b>					300.00
Saltwater Fishing Licer	ise					300.00
Combination License (		hing, State H	Hunting, Big Game	e) <b>(HE)*</b>		500.00
Saltwater Fishing Licer	se Add-On to	Combinatio	n License			200.00
Migratory Waterfowl F						110.00
64 Yrs or greater (Enclose copy of SC D	river's License	or ID Card)	Do you plan to fis	sh in saltv	water? Ye	es 🗌 No 🗌
Gratis Combination Lic	ense (date of	birth before	July 1, 1940)*			No Cost
Senior Combination Li	cense (date of	birth July 1,	1940 or later)*			9.00
Combination Privileges:		0,	,	ter Fishing		
State Hunting, Big Game Senior Fishing License	_					
Fishing Privileges: Freshv				hing		9.00
*No tags are	included with	a Lifetime	License. Tags mu	st be app	lied for a	nnually.
Hunter Education Certification						
(HE) Hunter Education Certification is requi	ired for persons	born after Ju	ne 30, 1979 who ap	ply for hur	nting privile	eges.
Hunter Education Number			State of Is	ssue		<u> </u>
Signature Required Incomplete app	olications will	be returned				

In accordance with South Carolina law, personal information collected by SCDNR for licenses, tags, permits and watercraft/outboard motor titles and registrations may be subject to disclosure under the Freedom of Information Act. However, state law prohibits personal information collected by state agencies to be used for private solicitation or commercial purposes. The disclosure of your social security number is required to obtain SC hunting and fishing licenses. This complies with SC Code Annon 63-17-1080 and Federal law 42 USCA 666(a)[13], which requires a licensing agency to provide this information to the Child Support Enforcement Unit of the Department of Social Services to establish, modify and enforce child support orders.

19-12204 FM-075 Rev. 5/2019

#### **Disability Recreational Hunting and Fishing License Application**



Mail to: SCDNR License Office • PO Box 11710 • Columbia, SC 29211-1710 • (803)734-3833 M-F 8:30-4:50 PM ET Disability Licenses are only available to those that meet the definition of "Resident" for the purpose of obtaining South Carolina hunting and fishing licenses. Applicant must meet the residency requirement for at least 365 days immediately prior to the date of application. Incomplete Applications will be returned.

Instructions	for Disability	y Certification
--------------	----------------	-----------------

- Complete and Sign application.
- 2. Include a photocopy of your unexpired SC Driver's License or SC state issued ID Card.
- 3. Include a current copy (dated within the past 12 months) of your disability certification from one of the following programs that declares you disabled and eligible to receive disability benefits. \_\_\_ SC Retirement System \_\_\_ Railroad Retirement Board Social Security Administration

\_\_\_ US Department of Veteran Affairs \_\_\_ Federal Civil Service \_\_\_ Medicaid

Customer #	or	Social Security #		G	Gender		Date o	of Birth
۲		_						/ /
Name (as it appears on your SC	Driver	's License o	r ID Card)					//
First		M Init	 Last				ffix (Sr, Jr,	III. etc)
Home			2000			34	(0.) 0.)	, 600,
Street		City		, State	Zip	SO	County o	of Residence
Mailing (only if different from H	ome a	ddress)						
Street or PO Box		City		State	Zip		Driver's I	icense or ID‡ otocopy)
Phone — Home — Cell — Wo	– ork	Phone		ellWork	E-mail A	ddress		
License Types								
Combination License* (Fr WN		-	Saltwater Fisl terfowl) <i>(HE)</i>	ning, State H Do you pla			? Yes	No
Fishing License (Freshwat	er Fish	ing, Saltwa	ter Fishing)	Do you plai	n to fish ir	saltwater	? Yes	No
Hunting Add-on for an ex (State Hunting, Big Game				HE)				
Disability licenses expire For renewals, include yo *No tags are included w	ur curi	rent disabil	ity license alo	ng with othe	er require		nts.	

<b>Hunter Ed</b>	ucation	Cartifica	Hon
HUIILEI EU	ucation	cerunca	เเบเ

(HE) Hunter Education Certification is required for persons born after June 30, 1979 who apply for hunting privileges.

Hunter Education Number \_ State of Issue -

#### Incomplete applications will be returned. Signature Required

I affirm that I am not under suspension for any natural resources violation and I am eligible to apply for, hold, and use the above SCDNR licenses and permits and that the information provided above is true and correct.

Signature of Applicant . Date .

In accordance with South Carolina law, personal information collected by SCDNR for licenses, tags, permits and watercraft/outboard motor titles and registrations may be subject to disclosure under the Freedom of Information Act. However, state law prohibits personal information collected by state agencies to be used for private solicitation or commercial purposes. The disclosure of your social security number is required to obtain SC hunting and fishing licenses. This complies with SC Code Annon 63-17-1080 and Federal law 42 USCA 666(a)(13),

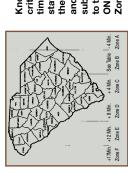
which requires a licensing agency to provide this information to the Child Support Enforcement Unit of the Department of Social Services to establish, modify and enforce child support

19-12205 FM-057 Rev. 5/2019

#### **SUNRISE SUNSET TIMES**

Column   CABOL   NA   Name   State		AUG	SET	20:18	20:17	20:16	20:15	20:15	20:14	20:13	20:12	20:11	20:10	20:09	20:08	20:07	20:06	20:05	20:03	20:02	20:01	20:00	19:59	19:58	19:57	19:55	19:54	19:53	19:52	19:51	19:49	19:48	19:47	19:46	
State   Stat		A	RISE	6:34	6:35	6:35	98:9	6:37	6:37	6:38	6:39	6:39	6:40	6:41	6:41	6:42	6:43	6:43	6:44	6:45	6:46	6:46	6:47	6:48	6:48	6:49	6:50	6:50	6:51	6:51	6:52	6:53	6:53	6:54	
State   Stat		JULY	SET	20:32	20:32	20:32	20:32	20:32	20:31	20:31	20:31	20:31	20:30	20:30	20:30	20:30	20:29	20:29	20:28	20:28	20:27	20:27	20:26	20:26	20:25	20:25	20:24	20:23	20:23	20:22	20:21	20:20	20:20	20:19	
SOUTH CAROLINA    1876   200			SISE																																2021.
SOUTH CAROLINA   CAR		ш																																	ırch 14,
SOUTH CAROLINA   CAR		NO N	SE																																lay, Ma
STOUTH CAPOLINA   SITE   SIT																																		0:23	A Sund
SOUTH CAROLINA         SEPT SISE SET NISE S		MA																																	2:00 A
SOUTH CAROLINA   SIPT   OCT   NOV   DEC   JAN.   FIB.   SIPT   NIS.   SIPT   SIPT   NIS.   SIPT   NIS.   SIPT   NIS.   SIPT   NIS.   SIPT		APR.																																9	jins at 2
SOUTH CAROL-SOOS-SOOS-SOOS-SOOS-SOOS-SOOS-SOOS-S				÷	•	•	•			-																									nd beg
SOUTH CAROLINA   Auc   SIPT   Oct   Nov   DIC   AIA.   FIB.   MAR   MAR   AUC   SIPT   Oct   Nov   DIC   AIA.   FIB.   MAR   MAR   AUC   SIPT   Oct   Nov   DIC   AIA.   FIB.   MAR   MAR   AUC   SIPT   S		MAR.																																:40	2020 a
Columnt   CAROLINA   SIPT   OCT   NOT   DEC   JANN   FEB.   SIPT   SIP			111	-	_	_	_	_	-	•	•	•	•	•		Ľ		•	•		•	÷		-											ber 1,
STOUTH CARACLINAR   SCALAR	SUNSET	FEB.																								•				' -		7	7	7:	Noven
SOUTH CAROL-2002-1 SUNNRISE SUNNSET ITIME   INC.   INC.   INC.   SET   SET   INC.   SET   INC.   SET   SET   INC.   SET   SET   INC.   SET   SET   SET   SET   INC.   SET   SET				Ė	14 17	•	•	-		•	•	•	•	•		Ė		•		÷		÷	•	•	•	_	•	_		_					unday,
SOUTH   SIN   S					:26 7:											·																:20	:51	:52	) AM S
20020-20021         SEPT         OCT         NOV         DEC           4 NISE         SET         RISE         R		JAN.		Ė	•	•	·	·				·				Ė																			at 2:00
COLTH         AUG         SEPT         OCT         NOV         DEC           AULY         AUG         SEPT         OCT         NOV         DEC           1         ULLY         AUG         SEPT         NOT         NOT         DEC           1         ULLY         AUG         SEPT         RISE         RIS			<u>.</u>																											•					e ends
COLT H         AULY         SEPT         OCT         NOV           RISE         SET         RISE		DEC	ш	Ė	•	•	•	•	•		•	•	•	•	÷	Ė	÷		ė								÷	÷				•			ing tim
Name			<u>к</u>																			Ė												7:	ght sav
SOUTH CAROLINA SEPT         OCT           JUIN         AUG         SEPT         OCT           INSE         SET         RISE         RET         RISE		NOV	ш					•	_	•	•	'	•	•	•	_	_	-	_	·	_	-	_	•	•	•	_	_	_	_	_	_			e. Dayli
COLULTH         COLULTH <t< th=""><th>SE</th><td rowspan="2">ост</td><th>÷</th><td></td><td></td><td></td><td></td><td></td><td></td><td></td><td></td><td></td><td></td><td></td><td></td><td></td><td></td><td></td><td></td><td></td><td></td><td></td><td></td><td></td><td></td><td></td><td></td><td></td><td></td><td></td><td></td><td></td><td></td><td>53</td><td>ng tim</td></t<>	SE	ост	÷																															53	ng tim
AULY         AUC         SEPT         BISE         SET         RISE	豆		SE SI																																ıts savi
Name	2021 SUN	SEPT											_																					73	dayligh
COLUTH         CARDO-200-200-200-200-200-200-200-200-200-20								÷																											ded for
ADILY         ANGE           ALISE         SET         RISE         SET           1         6:16         20:32         6:34         20:3           2         6:16         20:32         6:35         20:3           3         6:17         20:32         6:35         20:3           4         6:17         20:32         6:35         20:3           5         6:17         20:32         6:35         20:3           6         6:18         20:31         6:40         20:3           7         6:18         20:31         6:40         20:3           8         6:19         20:31         6:40         20:4           9         6:20         20:30         6:42         20:4           10         6:20         20:30         6:42         20:4           11         6:21         20:30         6:42         20:4           12         6:22         20:20         6:42         20:4           14         6:22         20:20         6:44         20:4           15         6:23         20:2         6:42         20:4           16         6:24         20:4         10:2 <th>-</th> <th></th> <th></th> <th></th> <th></th> <th>_</th> <th></th> <th>_</th> <th></th> <th>45</th> <th>our ado</th>		-					_		_																									45	our ado
ANTA         SECULAR           11SE         SET         RISE           1 6:16         20:32         6:32           2 6:16         20:32         6:32           3 6:17         20:32         6:33           4 6:17         20:32         6:33           6 6:18         20:31         6:4           10 6:20         20:31         6:4           11 6:21         20:30         6:4           12 6:21         20:30         6:4           13 6:22         20:29         6:4           14 6:22         20:29         6:4           15 6:23         20:29         6:4           16 6:24         20:28         6:4           17 6:24         20:28         6:4           18 6:25         20:29         6:4           19 6:26         20:29         6:4           10 6:27         20:20         6:4           20 6:26         6:29         20:2           21 6:27         20:20         6:4           22 6:28         20:20         6:4           23 6:28         20:20         6:5           24 6:29         20:20         6:5           25 6:30         6		AUG	SE SE																																One ho
ADDITION           ADDITION <t< th=""><th>-0</th><th></th><th></th><th></th><th></th><th></th><th></th><th></th><th></th><th></th><th></th><th></th><th></th><th></th><th></th><th></th><th></th><th></th><th></th><th></th><th></th><th></th><th></th><th></th><th></th><th></th><th></th><th></th><th></th><th></th><th></th><th></th><th></th><th></th><th>Time.</th></t<>	-0																																		Time.
1   1   1   1   1   1   1   1   1   1	Ė	JULY																																	andard
0 0 0 0 0 0 0 0 0 0 0 0 0 0 0 0 0 0 0	No No		RIS	6:1	6:1		6:1			6:1			6:2	6:2																					tern St
	S			_	2	က	4	5	9	7	ω	6	9	=	12	13	14	15	16	17	18	15	20	2	22	23	24	23	26	27	28	25	30	3	Eas

Location: W079 58, N32 49 — Charleston, South Carolina — Astronomical Applications Dept., U. S. Naval Observatory, Washington, DC 20392-5420



subtract the minutes shown for each zone on the map to the time shown in the ZONE B table. EXAMPLE state. Sunrise and sunset for Zone B are shown in the ZONE B table. To determine the exact sunrise Zone A sunrise subtract four (-4) minutes = 6:33 a.m. time clock. The map shows six time zones for our Knowing the exact times of sunrise and sunset is critical to setting hunting activities by the natural ONLY - November 1, Zone B sunrise = 6:37 a.m. For and sunset time for zones A, C, D, E, and F, add or





Created through a partnership between The Corps Foundation and U.S. Army Corps of Engineers.



US Army Corps of Engineers<sub>®</sub>







Produced under a grant from the Sport Fish Restoration and Boating Trust Fund, administered by the U.S. Coast Guard.

